VALLEY SHOPPER



VOLUME 35, ISSUE 40

FREE

Visit www.oglecountylife.com

Ogle County's most widely read weekly newspaper!

KNOW IT TODAY



Inside today!

WEATHER





29



HIGH LOW

OBITUARIES

Barbara Fay

Donna Wells

INSERTS

Menards

Felker Foods

Farm & Fleet

Polo Fresh Food

Snyder Pharmacy

Reuben Barnhart III

Jamie Evans (Ray)

Deborah Siebken

38 26



HIGH

HIGH LOW

HIGH LOW **57**

See page A4

24 THURSDAY LOW

Mobel Furnishings in Oregon is a must-see visit

Store officially opened Nov. 24: 'We are encouraged so far with the response'

BY GEORGE HOWE

CORRESPONDENT

OREGON — Did you ever have a burning desire deep inside you that you wanted to make a reality but for whatever reason it just never manifested itself? Husband and wife Mark and Anne Nehrkorn had an inspiration strolling around the Oregon Candlelight Walk a year ago and have now made this collaborative dream come to fruition.

Mobel Furnishings, pronounced (moe-bell), which means furniture in German, is located at 118 N. 3rd St. in Oregon across from City Hall and features custom handmade items such as coffee and end-table sets, floating and regular shelving, mantels and industrial style dining room tables with clean lines using one of many different kinds of wood including German Beech, White Oak, and old reclaimed pine from right here in Northern Illinois.



Mobel Furnishings is located at 118 N. 3rd St. in Oregon across from City Hall and features custom handmade items. It is owned by Mark and Anne Nehrkorn.

The store, which officially opened on Nov. 24, has a very homey, warm, and inviting feeling as you walk through the doors and experience the exposed timber ceiling, tasteful home décor, fireplace, and couches that invite you in for a unique experience.

"We wanted our small boutique with a sitting

area something that you would find in someone's home that's relaxing," Mark said.

The space most recently housed a pet store and needed a full gut and renovation that started last February with TIF and a facade grant funding from the local city government.

See STORE page 3



RCH creates gratitude tree for National Gratitude Month

'An attitude of gratitude really does have physiological benefits'

BY JEFF HELFRICH

MANAGING EDITOR

ROCHELLE—In honor of National Gratitude Month in November, Rochelle Community Hospital created a gratitude tree.

RCH utilized its existing Standards Tree decal in its basement and decorated it with colorful leaf post-it notes featuring what employees are thankful for. By the end of the month, it looked like a fall tree with its leaves turning.

RCH Marketing & Public Relations Specialist Kirby Heward also distributed information to employees and the community about the health and social benefits of gratefulness in November.

"Our brains are hardwired to sort of problem solve and progress," Heward said. "That often can be us looking for a problem, because we want to elevate our lives and progress from there. Sometimes from the opposite end of the spectrum, we also need to sit and reflect and be grateful for the things that we do have in order to have a more balanced life. I think it was a small initiative with things people can take for granted. I think if they start small, they can realize how much bigger of an effect it can have on their lives."

See RCH page 2

Feltes officially retires as general manager/ publisher, Greenfield takes helm

Greenfield has 27 years of experience at News Media Corporation

ROCHELLE — On Dec. 12, Mike Feltes officially retired as general manager/publisher of the Rochelle News-Leader and Ogle County Life newspapers after 24 years at News Media Corporation, the parent company of both papers.

"It has been my pleasure to work with both those in our office and in the community over the past 24 years," Feltes said. "News Media Corporation has been very good to me. Small town



Feltes

newspapers continue to strive to bring local news to the people in



Greenfield

their communities and I have no doubt that that will continue. After my

column ran that I was retiring, many people have reached out to me complimenting the paper. Which speaks volumes to the work our staff across the board puts in on a daily basis. I feel good about leaving my position knowing that it won't miss a beat with Tonja Greenfield taking over."

Greenfield has been named group publisher and will fill the void left by Feltes. She will now oversee the Amboy News, The

Mendota Reporter, the Ogle County Life and the Rochelle News-Leader.

Greenfield started with News Media Corporation in 1996 as a reporter for The Mendota Reporter. She worked in Mendota for one year before being transferred to the Rochelle News-Leader office where she worked as a reporter. She then transitioned to reporter for the Ogle County Life, and then was named editor.

See HELM page 2







E-mail: news@oglecountylife.com • Phone: 815-732-2156 Fax: 815-732-6154

HAPPY RETIREMENT! We extend our congratulations to Sandy Kunce as she retires after over 22 years with Stillman Bank!

Sandy started with Stillman Bank in October 2001 as a Customer Service Representative(CSR)/Receptionist. She served as HR Assistant from April 2003 to October 2019 and is currently a CSR/Administrative Assistant in our Stillman Valley office.

If you would like to send well wishes to Sandy, please feel free to drop off a card at any of our locations or mail to 101 East Main Street; P.O. Box 150; Stillman Valley, IL 61084



HELM: Greenfield ready for position

From page 1

In 2007, she accepted a position as editor for Tucson West Publishing and moved to Marana, Ariz. Before leaving Marana, she was named general manager of the Tucson West Publishing papers. In 2014, she was offered the position of publisher of the Lake Powell Chronicle in Page, Ariz., where she worked for two years. As an only child, she was concerned

about her parents' health, and she left Arizona to move back to Illinois in spring of 2016 and took a role as general manager of the Amboy News.

"I am glad I moved back when I did. I was very lucky and was able to spend a few months with my mom before she passed away," Greenfield said.

From general manager, she was named publisher of the Amboy News and The Mendota Reporter, and will continue in that role in addition to taking the reins at the Rochelle News-Leader and the Ogle County Life.

"I feel like I've come full circle with the company," Greenfield said. "My first job I applied for was for a reporter position at the Rochelle News-Leader. I didn't get that job. Instead, they offered me the position of reporter at The Mendota Reporter. I'm inheriting a solid team in the staff of the Ogle County Life and Rochelle News-Leader. We will continue to provide the top-notch publications our subscribers have grown to appreciate."

RCH: Gratitude tree way to show gratefulness for family, health, jobs and spouses

From page 1

Asacommunity hospital, Heward said RCH's "north star" is investing in the community and making sure its health is taken care of. Being grateful and thinking positively are aspects of health that aren't always considered, she said.

"It does have effects on your health in ways that you wouldn't normally expect or realize," Heward said. "We're compassionate and we're taking care of our neighbors and everybody in our community. We would also appreciate having that investment

back and people can donate through our foundation. We want the community to invest in us so we can continue to take care of the community and invest in its health. The gratitude tree is a small thing, but we wanted to show people that it feels nice to be grateful and may be people did a little more research and thinking themselves."

RCH employees' responses that adorned the tree included gratefulness for family, health, jobs and

"I think those are things that we tend to kind of take for granted because they're always there," Heward said. "And then one day somethingcouldhappenand you wish you had been more positive. It's something to think about."

RCH Dietician Janelle Stein spoke about the physical health benefits of grate-

"An attitude of gratitude really does have physiological benefits," Stein said. "It decreases inflammation. Just changing your mindset and attitude towards the positive and dwelling more on the positive really does have physiological benefits. There is no negative side effect."







BYRON 220 W. 3rd St.

113 S. 4th St. (815)234-5133 (815)732-3365

Ogle County's Real Estate Market Leader!

OREGON





FORMER SAM'S DRIVE-IN RESTAURANT! Owner retiring. Price includes equipment. This restaurant building contains 2,452 SF & the canopy w/20 drive-up ordering stations contains 1,860 SF. 2 single stall restrooms, a basement for storage, & seating for 48-76 people. 180' of road frontage on Blackhawk/Route 2 and 182' on Colfax. Located on lighted intersection. Zoned highway front business. Kitchen already certified with OCHD as commissary kitchen.

TRACY EASTMAN (815) 979-4926



MOVE IN READY! Remodeled 3 bed, 2 bath in the heart of Oregon. Walking distance to schools, bike path & parks. This 1.5 story home boasts a classy design & ample privacy in the fully fenced backyard. 25x55 garage with heated floors. This home has it all with new plumbing, floors, kitchen & more!

TIFFANY CRAVATTA (815) 988-4388



& sewer. No Impact fees. Building packages open to all builders. Builder assistance available. Developer approval required. Remaining lots are either full or partial exposure.

CHRIS SNYDER (815) 494-7857



(815) 622-4619



DANA DAUB (815) 440-2835





(815) 757-7462

SHARON BOWERS



SEAN HOSSEINI (815) 200-8490





MIKE LONG (815) 761-4741







Carlos joins Stillman Bank

as retail office manager

LOCAL NEWS

STORE: Couple opens shop in downtown Oregon

From page 1

"We needed to put in ADA-compliant front doors, and new concrete," Mark said. "Mayor Ken Williams, City Manager Darin DeHaan, and the city council members were very supportive and generous, and we appreciate all of their efforts to help us transform this space.

DeHaan shared how pleased they were when the Nehrkorns pitched their intentions.

"The location of Mobel was one of the last few spaces downtown that needed to be filled, and we had been strategizing how to do that," DeHaan said. "We were delighted when Mark brought his business concept to us. This began a great partnership to help the Nehrkorns and the city meet the true potential of that space. Mobel brings a beautiful upscale retail experience to Oregon and has added another fantastic destination for shoppers in our region."

Mark has had the good fortune of traveling to Europe over the last 10 years, extensively in Germany where he fell in love with his heritage and the style of furniture.

"My great, great grandfather August Heinrich Nehrkorn was a carpenter and emigrated to my hometown of Savanna, Illinois in 1882 and had a farm that he passed down to my family," Mark said. "During my travels, I visited a lot of shops to get ideas which inspired and nudged me along the way. As a result, I feel connected and want that style to creep into what I want to establish and accomplish."

Nehrkorn attributes his natural carpentry skills due to his bloodline that he first realized 40 years ago.

"Right out of college with my first job and paycheck I bought a table saw and built my first coffee table," he said with a laugh recounting that memory.

Most spaces need a woman's keen eve and sense of style. Mark credits Anne for such a talent. "Her love of furnishings and décor helps pull everything together," he said. "She



envisions what a room might look like in someone's home and coordinates the kind of furniture that would go with it, and we create that setting. We have really good synergy."Anne agreed.

"I've always enjoyed decorating my own living spaces, and I'm excited for the opportunity to help select furnishings that bring joy into their homes," Anne said.

The shotgun-style layout of the long and narrow building allowed the Nehrkorns to house the retail, offices and workshop right onsite giving customers the chance to view the setup.

"It's nice to be housed all in one location," Mark said. "The raw wood comes in one end and furniture and furnishings go out the front door."

Mark has a CNC machine center in the workshop and although it's an ongoing process, there are unique handmade Christmas items like centerpieces, candleholders and decorative drink coasters, along with elegant home décor items.

"We also have a local artist Mary Howe who has graced us with her wonderful paintings that everyone should come out and see," Mark said.

The community has been supportive of their efforts with more than 200 patrons shopping on the opening weekend.

"We are encouraged

everyone to come in and let us design a special piece that they will hopefully treasure.'

added Mark. "We invite



LEY - Stillman Bank is pleased to welcome Kelly Carlos as retail office manager, according to Thomas Hughes, president & CEO.

STILLMAN VAL-

With over six years in the banking industry, Kelly has served in a variety of roles throughout her career including teller, personal banker and assistant manager. She is also bilingual.

In her position, she will assume daily management responsibilities of the bank's Stillman Valley office located at 101 E. Main

"We are thrilled to have Kelly join our team," Kathy Yocum, Stillman Bank vice president - retail banking, said. "Her commitment to customer service and expertise in numerous areas of banking will be a great asset to our Stillman Valley office, its customers, and the surrounding community."

Originally from the Rockford area, Carlos graduated from Hononegah High School. Outside of the workplace, she volunteers with Philanthropaws,



LLC, a not-for-profit animal rescue. She also enjoys spending time with her husband. traveling, trying new restaurants, and run-

For more information on Carlos or to find out more about Stillman Bank's products and services, please contact (815) 645-2266.

Stillman Bank is an independently owned community bank founded in 1882.

The bank has approximately \$580 million in assets and operates full-service banking offices in Byron, Oregon, Rochelle, Rockford, Roscoe/Rockton and Stillman Valley.

& LULU's



COME VISIT SANTA! Wednesday Dec. 20th

5 - 7 p.m.

Join us on Friday nights for fish, chicken and more

Saturday we serve up Chicken Ralphie a fan favorite

The slots are hot and

the beer is cold

Serving dinner Wednesday 5 - 8 p.m. Friday and Saturday 5 - 8 p.m.

812 Main St. - Ashton

Notice of Proposed Property Tax Increase for Leaf River Township Road District

I. A public hearing to approve a proposed property tax levy increase for Leaf River Township Road District for 2023 will be held on December 18, 2023 at 6:45 p.m. at 12 Main Street, Leaf River, IL.

Any person desiring to appear at the public hearing and present testimony to the taxing district may contact Janet Cunningham, Clerk, 12 Main Street, Leaf River, via email at LRtownship@gmail.com.

The corporate and special purpose property taxes extended or abated for 2022 were \$74,010.

The proposed corporate and special purpose property taxes to be levied for 2023 are \$81,542. This represents a 10.1% increase over the previous year.

III. The Property taxes extended for debt service and public building commission leases for 2022 were \$0.

The estimated property taxes to be levied for debt service and public building commission leases for 2023 are \$0. This represents a 0% increase/decrease over the previous year.

IV. The total property taxes extended or abated for 2022 were \$122,428.

The estimated total property taxes to be levied for 2023 are \$134,618. This represents a 9.95% increase over the previous year.





Doug's got the key! Call Doug today!



Buying or selling real estate in Northern Illinois? Call Doug at 815-222-5806 for all your real estate needs!

What do you want for Christmas?

This question is going through many minds at this time of the year. Maybe we think that the bigger the gift, the happier we'd be! But often, the more we demand, the unhappier we are. Why? Because the best things in life are free.

"Really?"

"Yes. True happiness cannot be bought. Yet it is available."

"Where?"

"Through the plan of Christmas. God gave the first Christmas gift. He sent Jesus Christ as a baby many years ago so that He could provide salvation." "What is salvation?"

"Salvation is God's plan for forgiving sins. We all have sinned and feel guilty about it. Nothing that we can do can remove this guilty feeling. But when we ask God to forgive our sins, he gives us His salvation which totally removes our sins and gives us a completely different outlook on life. We feel free and optimistic

about life again." "That sounds wonderful. But how do I get salvation?"

"Kneel down and pray to God to give it to you."

"But that sounds too easy.

"I know it's hard to believe. But if you have faith that God can forgive your sins, He will forgive your sins when you ask Him to."

"How do you know?"

"Because He gave me salvation at Christmas time years ago. I want to let you know that salvation was the best gift that I ever received, and I want you to have the same blessing that I have. John 3:16 says, "For God so loved the world that he gave his only begotten Son, that whoever believes in Him should not perish, but have everlasting life."

"This sounds very interesting. Where can I learn more?"

"Well, the Holy Bible is God's message of salvation to all people. Start reading in the Gospels.

Matthew, Mark, Luke and John each tell the story of Jesus coming to earth to bring peace to our hearts. You are also welcome to attend our church, and worship God and study the Bible with us!"

(We are meeting in the basement of the Mt Morris Church of the Brethren)

Brought to you by: Little Prairie Mennonite Church Pastor Norm Reinford (779) 861-3700 littleprairieministries@upwardmail.com

Obituaries

Reuben H. Barnhart III

Barnhart, Ill, 76, passed away Saturday, December 9, 2023 in Fairhope, Alabama surrounded by his loving family. He was born September 24, 1947

FAIRHOPE, Ala. — Reuben H.

in Oregon, Illinois the son of Reuben and Delores (Boyden) Barnhart, Jr. He graduated from Oregon High School in 1965 where he met his wife-to-be, Mary F. Dirksen. They were married March 19, 1966 in Oregon, IL. Reuben worked for Quaker

Oats/Golden Grain for most of his working life, and as a journeyman electrician. After retiring, Mary and Reuben moved back to their hometown of Oregon, Illinois, after moving away for his career.

When he was younger, Reuben's hobbies included being a volunteer fireman, hunting and fishing. Later in life he enjoyed woodworking and golfing. His family was always his first priority. His grandchildren were his and Mary's greatest pride and joy. He is predeceased by his parents

Reuben and Delores Barnhart, Jr., and his loving wife Mary. He is survived by his 3 children Lisa

(David) Boehle of Oregon, IL; Reuben "Andy" & Kathy Wilkinson (fiancé) of

Robertsdale, AL; Diana (Chris) Weber of Clearwater, FL.; grandchildren: Megan (Adam) Bettner; Nik, Hunter and Andrew Barnhart; Allison and Katelyn Weber; great-grandson Tate Bettner;

honorary grandchildren Bre Wilson and Kaylee Howard; brother Tim (Lisa) Barnhart of Golf Shores, Alabama; sister Beth (Steve) DuBois of Eldridge, Iowa; and many aunts, uncles, cousins, nieces, and nephews. Funeral service will be held

10:00 AM, Saturday, December 16, 2023 at the Farrell-Holland-Gale Funeral Home, 110 S. 7th Street, Oregon, Illinois with the Pastor Nathan Massie officiating. The Oregon Fire Protection District will have the Ringing of the Bell service immediately following the funeral service. Visitation will be held Friday evening from 5:00 PM – 7:30 PM at the funeral home. Burial will follow the service at Riverview Cemetery with the Oregon VFW providing Military Honors. A memorial fund is established in Reuben's name for the Oregon Fire Protection District and the Oregon VFW Post 8739. Visit www.farrellhollandgale. com to leave a condolence or memory of Reuben.

Jamie N. Evans (Ray)

SOUTH BELOIT — Jamie N. Evans (Ray), aged 47, of South Beloit,

IL, passed away on Friday, December 8, 2023 surrounded by her loving family. She was a 1994 graduate of Byron High School and received her BS from Kaplan University.

Jamie joined the police force as an officer for the Roscoe Police Department in 1998 and advanced

within the field, landing her a position as the first female Chief of Police in Winnebago County. Under her leadership, the Roscoe PD earned its accreditation

Donald "Don" E.

Ebens

09-29-1933 to

12-30-2020

A Celebration of Life and Remembrance

for Father & Son

On Saturday, January 6, 2024 4:00 PM - 7:00 PM

At Oregon VFW Post 8739

Light Lunch Provided & Cash Bar

through the Illinois Law Enforcement Accreditation Program. The building

has since been named the "Jamie Ray-Evans Public Safety Building" in her honor. Jamie devoted

her time and talents to the many causes near and dear to her. She

taught mental health firstaid to first responders in the Stateline area and raised funds in support of the Tommy Corral Memorial Foundation as well as cancer awareness organizations. She enjoyed horseback riding and spending her free-time at BraveHearts Therapeutic

Ebens

06-30-1959 to

07-15-2023

Riding and Educational Center.

Jamie loved all holidays, chocolate cake with real icing, watching movies and listening to music from the 80's, and being outdoors.

Jamie is survived by her husband, Brian; daughter, Kaitlyn; parents, Jim and Linda Ray; and sister, Lori (Troy) Carlson. Funeral service will

take place at 1:00 PM on Monday, December 18, 2023, at Roscoe United Methodist Church, 10816 Main St., Roscoe, IL 61073. There will be a formal police procession to Honquest Family Funeral Home with Crematory-Loves Park Chapel at the conclusion of the service. Visitation will be held on Sunday, December 17, 2023, from 2:00 PM to 5:00 PM also at Roscoe United Methodist Church. In lieu of flowers, the

family would appreciate any desired donations to be made out to Justice for a Cure (https://justiceforacure.org) or the Tommy Corral Memorial Foundation(https://tommycorralmemorial foundation. com). To share a memory or express condolences, visit honquestfh.com.

Report policy

Any arrests listed in this paper are merely charges and the defendants are presumed innocent unless proven guilty in a court of law. Please note that all police reports received from the Oregon Police, Byron Police, Polo Police, Mt. Morris

Police, the Ogle County Sheriff's Department and the Illinois State Police, will be printed without exception.

Requests to omit particular reports will not be considered or honored at any time.

ADVERTISING DISCLAIMER

Advertisers please read your ad on the first day of publication. If there are mistakes, notify us immediately. We will make changes for errors made on our part and we will adjust bills accordingly, but only provided we receive notice immediately following the first time the ad appears. We limit our liability to you in this way and we do not accept liability for any other damages which may result from an error or omission in an ad. All ad copy must be approved by the newspaper, which also reserves the right to request changes, reject or properly classify an ad. The advertiser, and not this newspaper, is responsible for the truthful content of the ad. Advertising is also subject to credit approval, and may be refused at any time for any reason.

The Ogle County Life/ Rock Valley Shopper USPS (004-083) ISSN (1045-3059)

Published every Monday by Rochelle Newspapers, Inc. at 211 Hwy. 38 East, Rochelle, IL 61068-1183. Subscriptions in our service area are free on a requester basis. Periodicals Postage Rates paid at Rochelle, IL 61068. Postmaster send address changes to the Ogle County Life/ Rock Valley Shopper, P.O. Box 175, Rochelle, IL 61068-9801. The circulation department is open Monday through Friday from 9 a.m. to 5 p.m. If you have carrier delivery and your paper fails to arrive by 7 p.m. on Monday, telephone our office at 732-2156, if your paper fails to arrive by mail telephone our circulation office at 562-4171, ext. 112. For subscriptions, call the LIFE office at 815-732-2156

Deborah Kay Siebken

Deborah Kay Siebken, aged 72, passed away on December 9, 2023.

Born on a pleasant autumn day, September 15, 1951, in Rockford, Illinois,

to John and Sadie Siebken, Deb's life was a beautiful blend of laughter, compassion, and a variety of interests. She is lovingly remembered

by her children, Carrie Tinsman (Rob) of Anthem, Arizona; and Brett Burke of Daytona Beach, Florida; her daughter-in-law, Tracey Burke, of Oregon, Illinois, mother of her grandchildren; her adored grandchildren, Cole (Sarah) and Dylan Burke, of Oregon,

born to Cole and Sarah. Deb was well-known and admired for her infectious laughter, generosity, and positive spirit, qualities that left a lasting

impression on everyone she met.

Illinois; and her great-grandchild, Lane,

Holding a master's degree in nursing, Deb devoted 25 years to her career as an E.R. nurse, characterized by her heartfelt sincerity and the joy she brought to both patients and colleagues alike. Her compassionate nature extended

beyond her professional life, as she often contributed to charitable causes, particularly those related to animals, reflecting her deep love and concern for their welfare. Deb's affection for warm climates

led her to Phoenix, Arizona, where she continued to embrace life's pleasures with nearby family and friends. She had a special fondness for dogs, enjoying the companionship and joy they brought into her life. Deb had a special place in her heart

for Door County, Wisconsin, where she cherished time spent with friends and the area's beautiful scenic views. Her curiosity about the world was further satisfied through her appreciation for National Geographic magazine.

She loved watching sports and cheering for her favorite teams with close friends, especially with tortilla chips and guacamole or a bowl of popcorn. Another of her favorite foods was grilled salmon, and she considered it especially "tasty" when prepared by someone who knew what they were doing! She loved playing card games and was

a fierce Scrabble player. Known for her easygoing nature, Deb had a remarkable ability to make friends wherever she went, whether it was through shared interests or casual conversations. She expressed great appreciation for

those who helped provide care for her in her last days. Preceded in death by her father, John

Siebken, her mother, Sadie Siebken, and her brother-in-law, Ken, Deb is also survived by her loving sister, Marsha Nelson, of Wonder Lake, Illinois.

We love and miss you, especially your smile.

An online memorial has been established and family and friends are welcomed and encouraged to share stories and wishes there. https://memorialsource.com/memorial/deborah-kay-siebken

Cremation services are planned.

In lieu of cards and flowers, the family requests a donation be made to Rusty's Angels Sanctuary, a small, local charity specializing in helping senior dogs spend their last days in comfort. rustysangelssanctuary.org

Donna M. Wells

LEAF RIVER — Donna M. Wells, age 89, passed away on Thursday December 7, 2023 in Allure of Pinecrest, Mt. Morris, IL. Donna was born on August

19, 1934 in Rockford, IL; the daughter of Teno and Elizabeth (Johnson) Encerti. She graduated from East High School class of 1952, Rockford, IL. Donna married John S. "Pap" Wells on September 5, 1962 in Dixon, IL; and he preceded her in death on February 10, 2003.

Donna was employed at Pinecrest Community Center as a certified dietary manager. She was a member of the Leaf River United Methodist Church and of the Dietary Manager Association. Her grandchildren were the joys of her life.

Donna is survived by her son: J.T. (Diane) Wells, Mt. Morris, IL; daughters: Lynn (Lee) Miller, German Valley, IL, Sandra (Larry) Wells, Forreston, IL, Tena (Dennis) Krueger, Leaf River, IL; 10 grandchildren; 11 great-grandchildren;1 great-great grandchild

'Pap''

and sister: Dolores (Norman) Abbott, Omaha, NE. She is preceded in death by her parents, and husband:

Private family funeral services will be held on Tuesday December 12, 2023 at 11:00

A.M. in Finch Funeral Home, 405 East Hitt, Mt. Morris, IL; with Rev. Rodney Caldwell officiating. Burial will be in Egan Cemetery, Egan, IL. Visitation will be held on Tuesday December 12,

2023 from 10:00 A.M. until service time in Finch Funeral Home. In lieu of flowers memorials will be

established.

Barbara J. Fay

MT. MORRIS — Barbara J. Fay, went home to Jesus on Wednesday December 13, 2023 after a very long illness. She was 90. Barb was born to Pete and Ann (O'Neil)

Pisman on November 13. 1933 in Port Byron, IL. She was a dedicated loving mother, grandmother and friend. She loved crafting and woodworking, gardening and camping with the love of her life Floyd, and any other activities that included family. She was

very active in her community and St. Mary's Church. In her youth Barb wanted to go to Alleman Catholic High School so she worked cleaning the school and at Whitey's Ice Cream to help pay for her tuition. She was also an alternate stock car driver with her sister Ella May (Pisman) Winger. This was not a surprise to many as she had a lead foot that she passed on to many of her kids and grandkids.

Barb met her husband Floyd while out dancing with friends. After a short courtship, They married May 15, 1954 and went on to have seven children. They were married 54 years when Floyd passed in 2008.

Survivors include children; Mike Fay, Larry (Marty) Fay, Terry (Teresa Adams) Fay, Mark (Deb) Fay, Kay (Tim) Teeter, Paula (Jeff) Blackburn, and Becky (Dan Diehl) Fay. Grandchildren; Joel (Andrea) Fay, Melissa Fay, Alex Fay, Wesley (Erin)



Fay, Lori Beth Ward, Nicholas (Mandy) Fay, Josh Fay, Andrea

> (Joseph) Schinke, Christopher (Cindy) Teeter, Tanya Teeter, Ashli (Colin) Buck, Mackenzie (Anibal Peralta) Sweeney, Carson (Natalie Schmit) Sweeney and 17 great grandchildren. Barb ioins her husband Floyd, parents Pete and Ann, her sisters; Rosemary Marion,

Ella May and brother John in heaven.

Exodus 23:10

"See, I am sending an angel ahead of you to guard you. Along the way and to bring you to the place I have prepared." Visitation will be held on Saturday,

December 16, 2023 at 10:00am-11:00am at Finch Funeral Home in Mt. Morris. Funeral service will be held on December 16, 2023 at 11:00am at Finch Funeral Home in Mt. Morris, IL with Rev. Joseph Naill officiating. Burial will be immediately following the service at St. Mary Catholic Cemetery in Oregon. Memorials can be made to the family to be established at a later date.

Arrangements were entrusted to Finch Funeral Home 405 E. Hitt St. Mt. Morris, IL 61054 815-734-6156.

Buy, Sell, Trade or Rent through the CLASSIFIEDS

OGLE COUNTY SHERIFF

Man arrested for driving while license revoked

OREGON — On Dec. 5 at approximately 12:26 p.m. deputies conducted a traffic stop in the 7,000 block of North Illinois Route 251. After an investigation, deputies placed Rolando Cruz, 60, of Hillcrest under arrest for driving while

license revoked. Cruz was transported to the Ogle County Jail where he was issued his citations for driving while license revoked, no insurance and suspended registration. Cruz was booked in the jail and released on a notice to appear with a future court date.

On Dec. 5 at 8:01 p.m. deputies conducted a traffic stop in the 19,000

block of East Illinois Route 38. As a result, Hazem D. Algomai, 30, of Spartanburg, South Carolina was arrested for driving while license suspended. Algomai was additionally issued a citation for speeding. Algomai was released on a notice to appear with a return court date.

On Dec. 5 at 11:25 p.m. deputies conducted a traffic stop on East Illinois Route 64 at First Street in the town of Kings. As a result, deputies arrested Antonio M. Martinez, 31, of Rochelle for no valid driver's license. Martinez was additionally issued citations for expired registration and illegal transportation/possession of alcohol in a motor vehicle/driver. Martinez was released on a notice to appear.

On Dec. 7 at approximately 10:58 a.m. deputies conducted a traffic stop at Woodlawn Road and Welty Road for a registration violation. After a brief investigation, deputies arrested Daniel Rabago, 41, of Carpentersville, for driving while license suspended. Rabago was additionally cited for no front plate and no insurance. Rabago was released on a notice to appear. All

subjects are presumed innocent until proven guilty.

On Dec. 7 at approximately 3:41 p.m. deputies conducted a traffic stop in the 16,000 block of East Lindenwood Road. After a brief investigation, deputies arrested Yesenia Pasillas, 46, of Davis Junction, for driving while license suspended. Pasillas was released on a notice to appear.

On Dec. 7 at approximately 5:42 p.m. deputies with the assistance of the Oregon Fire Department, responded to a single-vehicle crash in the 500 block of West Pines Road, in Oregon. After a brief investigation, it was determined that a Mack Anthem semi-truck and trailer driven by Arthur K. Guernsey, 56, of Sterling, failed to negotiate a curve while traveling eastbound on West Pines Road, causing the semi to leave the roadway and overturn. Guernsey was transported to Mercy Hospital for non-life-threatening

On Dec. 8 at approximately 9:10 a.m. deputies conducted a traffic stop on Interstate 88 at mile marker 76 on a blue Honda Pilot. After a brief investigation, deputies arrested Marlon Exequiel Matute-Martinez, 24, of Mason City, Iowa for no driver's license. Matute-Martinez was taken into custody without incident and released on a notice to appear. Matute-Martinez was additionally cited for improper turn signal.

On Dec. 10 at approximately 10:34 a.m. deputies responded to 104 3rd St. at the Leaf River Methodist Church in reference to a battery. After investigation, deputies placed Silvia Rogers, 56, of Leaf River under arrest for battery. Rogers was transported to the Ogle County Jail where she was released on notice to appear with a future court date.

On Dec. 10 at approximately 1:27 p.m. deputies responded to 115 Main St. in Leaf River in reference to a criminal damage to property complaint. After investigation, deputies placed Silvia Rogers, 56, of Leaf River under arrest for criminal damage to property and criminal trespass to property. Rogers was again taken to the Ogle County Jail for the second time in the same day for a crime against the same victim and was held pending a court appearance in front of a judge. All suspects are presumed innocent.

On Dec. 11 at 10:36 p.m. deputies conducted a traffic stop in the area of South Mulford Road and East Illinois Route 38. After a brief investigation, deputies arrested Anna Allison, 32, of DeKalb, for driving while license suspended. Allison was also issued citations for operating an uninsured motor vehicle and suspended registration. Allison was released with a notice


All individuals are considered innocent until

WE BUY GUNS RAT WORX Research and Testing Worx Inc.

112 East Hitt St., Mt. Morris, IL

815-734-7346 guns@ratworxusa.com | www.ratworxUSA.com

proven guilty.



WE SELL GUNS, KNIVES & AMMO

POLO POLICE DEPARTMENT

Woman arrested on outstanding warrant POLO — On Dec. 6 at 7:36 p.m. Sydney J. Gunder,

22, Polo, was arrested for an outstanding Whiteside County warrant. Gunder was transported to the Ogle County Jail for processing. On Dec. 7 at 4:34 p.m. Steven L. Foss, 56, Mt.

Morris, was cited for speeding 41 miles per hour in a 30 miles per hour speed zone. Foss was released with a citation. On Dec. 8 at 4:39 p.m. Kyle J. Roberts, 22, Morrison, was cited for operating a motor vehicle with

notice to appear. On Dec. 8 at 5:41 p.m. Patrick M. Quinlan, 40, Polo, was cited for operating a motor vehicle with an expired Registration and no valid driver's license. Quinlan

a suspended registration. Roberts was released on a

On Dec. 8 at 11:47 p.m. Zachary N. Koltunchik, 26, Polo, was arrested for driving under the influence

was released on a notice to appear.

of alcohol, operation of an uninsured motor vehicle and no rear registration plate light. Koltunchik was released on a notice to appear. On Dec. 10 at 7:50 p.m. Elizabeth Jackson, 34, Wheaton, was cited for operating a motor vehicle

with a suspended registration. Jackson was released on a notice to appear. On Dec. 10 at 8:23 p.m. Brian Lee Albee, 36, Polo, was cited for possession of adult-use cannabis in a

motor vehicle by a passenger. Albee was released on a notice to appear.

General calls for service for the weeks of Nov. 27-Dec. 11 - Citizen complaints/assists: nine. Juvenile: two. Animal complaint: one. Disturbance/domestic: two. Alarm: two. Lock outs: four. Traffic: 28. Driving under the influence: one.

Sisson joins Stillman Bank as vice president and commercial loan officer

ROCKFORD - Stillman Bank is pleased to welcome Jennifer Sisson as vice president and commercial loan officer, according to Thomas R. Hughes, president & CEO. In her position, Jen will primarily be involved with new business development and commercial lending. She will work from the Rockford office at 8492 E. State St.

Jen has 25 years of experience in the banking industry with 20 of those years in commercial banking services. She is also a graduate of Commercial Lending School through the Illinois



holds her Real Estate Broker License in the state of Illinois.

"We are pleased to welcome Jen to our team," Hughes said. "Her extensive knowledge and background in commercial lending will further strengthen our ability

to assist our business customers and help them meet their goals. Additionally, Jen's community involvement aligns with our longstanding history of making our communities a better place to live and work." A lifelong resident of

Boone County, Jen currently serves as a board member and treasurer for Boone County CASA, Women of Today's Manufacturing, and the Belvidere District #100 Charitable Foundation. She is also a past board member of the Belvidere Area Chamber of Commerce and a member of the Cosmopolitan Club of Belvidere and the Rockford Network of Professional Women.

Sisson can be reached directly at 815-332-8845 or jens@stillmanbank.com.To find out more about Stillman Bank's products and services, please visit www. stillmanbank.com.

Stillman Bank is an independently owned community bank founded in 1882. The bank has approximately \$580 million in assets and operates full-service banking offices in Byron,

Oregon, Rochelle, Rockford, Roscoe/Rockton and Stillman Valley.



DIRECTORY OF AREA **HUMAN SERVICES**

Alcohol Abuse Counseling & Recovery

A.A. Hotline 800-452-7990

Sinnissippi Centers, Inc.

732-3157 Oregon Rochelle 562-3801

Domestic Abuse Agency and

24-Hour Shelter and Helpline

HOPE of Ogle County 562-8890 or 732-7796

Counseling Services, Court Advocacy, Latina Advocacy, and **Shelter programs**

Education

University of Illinois Extension-Ogle County 421 W Pines Rd, Oregon 61061 732-2191

Low Income Housing

Ogle County Housing Authority

200 W Washington, Oregon 732-1301

Habitat for Humanity of Ogle County

P.) Box 628

Oregon, IL 61061 732-6855

Mental Health

Family Counseling Services 962-5585

Sinnissippi Centers, Inc. **Oregon**

Rochelle 562-3801 The Serenity Shed Grief Services 732-2499

Senior Citizens Services

Hub City Senior Center 562-5050 **Mt Morris Senior Center** 734-6335 **Polo Senior Center** 946-3818 **Rock River Center** 732-3252

Oregon, IL

Sexual Assault/Abuse **Rockford Sexual Assault Counseling**

24-hour hotline 636-9811 412 W Washington, Oregon 732-0000

Therapeutic

Pegasus Special Riders 973-3177

Veterans' Services

Rock River Center 732-3252 **Serenity Hospice and Home** 732-2499 **Medical Transportation** 677-6515

Wellness Services

Ogle County Health Dept

Serenity Hospice and Home

907 Pines Rd, Oregon 562-6976 510 Lincoln Hwy, Rochelle 562-6976 Habitat for Humanity of Ogle County Stud-a-thon kicks off for the holidays OGLE COUNTY housing, who otherwise the home is framed, so they

Habitat for Humanity of Ogle County is excited to announce the kick-off of its First Annual Stud-a-thon to help raise funds for the next home the affiliate will be building in Ogle County in 2024. Stud-a-thon is an opportunity for businesses, families, clubs, etc. to sponsor a stud for the next home that will be built in partnership with a family in need of decent, affordable

would not have the chance to achieve the dream of homeownership without the support of Habitat.

Sponsors can make their own personal mark on the home by painting their stud, putting a logo on it, or writing messages to the future family. Stud sponsorships start at \$200 for one stud, \$500 for three, or \$1,000 for six. Sponsors will be invited to a "Stud-Finder" event once

can see where their stud has been placed in the home. Stud-a-thon will continue into the new year as Habitat works toward its goal of securing 150 stud sponsors. As Gail Tuttle, president,

states, "Stud-a-thon is an opportunity for members of the community to help build a home without picking up a hammer. Funds raised will help us partner with another family in achieving their dream of homeownership. As we continue to receive calls daily from individuals and families in need of housing solutions, this fundraiser will help us take the next critical step forward for our very important work in 2024!" For more information go to habitatoglecounty.orgorcall 815-222-8869.

Themission of Habitat for Humanity of Ogle County is to seek to put God's love into action, by bringing people together to build homes, communities and hope. Since 2002 Habitat has built 14 houses in Ogle County along with countless critical home repairs and mobility projects. For more information go to https://



Every Friday our Fish, Chicken, Shrimp Dinners We do Carry Outs

Try out the hot slots every weekday!



Edward Jones

732-3157

800-541-5479

732-2499

Save the Date!

Learn how to simplify your spending and saving strategies

Join us for our presentation **Simplify Your Spending** and Saving Strategies

Take control of your financial future. Learn more about the basics of budgeting and the importance of managing credit and debt.

Hosted by Casondra Rowley

When

January 11, 2024

RSVP to casondra.rowley@

edwardjones.com or 815-732-4377 by Jan 5th Where

Cork and Tap Gallery Upstairs 305 W Washington Street Oregon, IL 61061

Sandwiches will be served.





Casondra Rowley Financial Advisor 315 W Washington Street Oregon, IL 61061 815-732-4377

MKD-3965G-A-PI EXP OCT 2024 ©2023 EDWARD D. JONES & CO., L.P. ALL RIGHTS RESERVED. AECSPAD 20480594

HOPE of Ogle County receives holiday season support

ROCHELLE — HOPE of Ogle County is so very grateful for the community support they have received this holiday season. It received generous donations to assist survivors of domestic abuse and their children including turkey donations, gas cards, comfort and toiletry items for survivors staying in shelter, as well as folks who adopted families and individuals for the holidays.

"The employees at HOPE are so touched that so many giving and caring folks support our clients and help spread the word about our services," Ruth Carter, HOPE of Ogle County executive director, said. "Generous donations provided by individuals, service clubs, businesses and family groups, from the smaller donations to larger and ongoing donations, keep our services to survivors moving forward and warm the hearts of our employees. Thank you to the many who support peace, kindness and a safe home for all. Have a safe and peaceful holiday season.



Rock Valley Credit Union employees present a donation to HOPE of Ogle County **Executive Director Ruth Carter.**





SVHS Environmental Club earns 3rd recycled bench The Stillman Valley High School Environmental Club has been actively collecting and recycling soft plastic for three years. Last year, they won a nationwide competition between 608 schools of similar size by collecting 1,955 pounds of plastic. The award was a recycled plastic bench for the school grounds. This year instead of a competition, TREX, the company that sponsors the recycling efforts, decided to just have a set goal of 1,000 pounds to be collected to earn a bench. After collecting the 1,000 pounds needed the SVHS Environmental Club has now earned a third recycled bench for their school. Recycling efforts will continue throughout the year and be added to the total to earn yet another bench for next year. Pictured are members of the Stillman Valley High School Environmental Club.

Oregon School District Foundation searching for new board member

OREGON – The Oregon School District Foundation board is searching for a new board member to join the board of directors. Interested parents, grandparents and community members are invited to apply to fill the open seat in the organization. Directors of the board meet six Mondays throughout the year to manage foundation business including fundraising, grantee selection and distribution, and overseeing scholarships.

"Our foundation is dedicated to the success the district by providing supply grants, scholarships, and needed equipment," Erin Folk, foundation president, said. "It's through the collaborative efforts of our volunteer board members that we can positively impact the lives of students and teachers, creating lasting change.'

Since 2018, the founda-

"The Oregon School District Foundation consistently contributes to enhancing educational opportunities and support for our students and teachers of OCUSD."

Dr. Tom Mahoney

tionraised\$115,000through fundraising events, financial donations and charitable giving, resulting in \$87,000 given out in scholarships, classroom grants and school equipment and technology.

The school foundation also manages the Teacher Loan Forgiveness Fund, raising over \$75,000 from local businesses, families, and foundations to recruit new teachers to the district and help with their student loan payments.

"The Oregon School District Foundation consistently contributes to enhancing educational opportunities and support for our students and teachers of OCUSD,' Dr. Tom Mahoney, OCUSD superintendent, said. "We are thankful for their commitment and efforts to our ongoing mission of supporting student success and academic growth."

The Oregon School District Foundation is also actively looking for individuals interested in volunteering for future events.

Those interested in joining the board or volunteering can send an email to Folk at erin@oregonpark.org

COMMUNITY CALENDA

Dec. 19

December, like every other month, can be hard. With all the "merry and bright" it can feel like there is not space for sorrow, loneliness, grief, mourning, or a myriad of other less than joyful feelings. For those in a dark season or

just feeling weighed down or worn, consider joining Reverend Megan Smick and Dana Cox, as they come together with Serenity Hospice and Home for a Blue Christmas. The holidays are a happy, joyous time for family gatherings and celebrating, but for those who are grieving it is

a reminder of what they have lost. Community Blue Christmas will be held at the Oregon United Methodist Church, 200 S. 4th St. in Oregon, Tuesday, Dec. 19 at 6:30 p.m. All are welcome, come as you are. There will be light refreshments after the service.

Brought to you by these sponsors:





Matthew Hermes Managing Broker

(815) 288-4648 Fax: (815) 288-1599 heartland1254@gmail.com

www.heartlandrealtyonline.com



712 N Division St. Polo, IL 815-946-2886

Thursday - Saturday 5PM to 1AM





Providing rewarding careers for over 120 years 1333 5 Daysville Rd. Oregon, It. 61061 . Apply at www.etnyre.com/careers

Jonas Martin Well Drilling Co.

Randy & Vickie Roop 171 S. Daysville Rd., Oregon, IL

815-732-2216



Hank's Repair

Hank Kaiser-Owner **ASE** Certified

P.O. Box 31 54 Stephenson St. German Valley, IL 61039 Cell ph. 815-238-5144

Bus. ph. 815-362-3451

Fax ph. 815-362-2316 **DeForest**

606 W. Washington St. 815.732.3225

www.deforestdental.com



211 E. IL Route 38, Rochelle, IL 61068

815-732-2156 www.oglecountylife.com

MT. MORRIS POLICE DEPARTMENT

Man arrested for unlawful possession of drug paraphernalia

MT. MORRIS — On Nov. 25 at approximately 10:45 p.m. Mt. Morris Police conducted a traffic stop in the 500 block of East Brayton Road for traffic violation. The stop resulted in the arrest of Robert D. Vandyke, 42, Mt. Morris, for unlawful possession of drug paraphernalia. Vandyke was cited on scene and released.

On Nov. 27 at approximately 3 p.m. Mt. Morris Police

On Nov. 27 at approximately 3 p.m. Mt. Morris Police conducted a traffic stop in the 3,000 block of West Illinois Route 64. The driver, Curtis J. Johnson, 30, Rochelle, was arrested for driving while license suspended/revoked. Johnson was transported to the Ogle County Jail, where he was released with a notice to appear.

On Nov. 27 at approximately 5:15 p.m. Mt. Morris

Police conducted a traffic stop in the 4,000 block of West Illinois Route 64. As a result of the stop, the driver, Javier Aguirre-Cano, 49, Rochelle, was arrested for no valid driver's license. Aguirre-Cano was transported to the Ogle County Jail where he was released with a notice to appear.

The Mt. Morris Police Department received a report of a domestic battery that had occurred on Nov. 23 in the 400 block

of North Hannah Avenue. On Nov. 29 after an investigation, Cory J. Love, 46, Mt. Morris, was located, arrested and charged with aggravated domestic battery. Love was transported to the Ogle County Jail where he was held without bond.

On Dec. 1 at approximately 11 a.m. Mt. Morris Police located a male subject in the 200 block of North Wesley Avenue. The subject, Andrew J. Swift, 37, Mt. Morris, was arrested on Lee County warrant for contempt of court. Swift was transported to the Ogle County Jail.

On Dec. 1 at approximately 10 p.m. Mt. Morris Police responded to the 400 block of West Lincoln Street for the report of a domestic disturbance. After an investigation, a 16-year-old juvenile was taken into limited custody and charged with domestic battery. The juvenile was released to a guardian, and a report was sent to the Ogle County Juvenile/Probation Department.

On Dec. 4 at approximately 9:45 p.m. Mt. Morris Police

conducted a traffic stop in the 500 block of East Brayton Road. As a result of the stop, Sarah J. Schwartz, 37, Oregon, was arrested and charged with driving while license suspended/

revoked. Schwartz was transported to the Ogle County Jail, where she was released with a notice to appear.

On Dec. 5 at approximately 6:30 a.m. Mt. Morris Police responded to the 10 block of West Lincoln Street for the report of a wanted subject. Mt. Morris Police located Trisha E. Dempewolf, 37, Mt. Morris, who had an Ogle County warrant for failure to appear on a previous charge. Dempewolf was transported to the Ogle County Jail.

On Dec. 5 at approximately 9:15 p.m. Mt. Morris Police conducted a traffic stop in the 100 block of East Illinois Route 64. During the traffic stop investigation, the driver, Timothy M. Simpson, 33, Savanna, was arrested and charged with driving while license suspended/revoked and violation of FOID Act/no FOID after a firearm was located in the vehicle. The passenger, Stephen W. Lawson Jr., 38, Savanna, was arrested on a Dekalb County warrant for failure to appear on a traffic violation. Lawson and Simpson were transported to the Ogle County Jail.

These charges are merely an accusation, and the defendant is presumed innocent unless proven guilty.

BYRON POLICE DEPARTMENT

Officers make arrest for criminal trespass to residence, resisting officer BYRON—On Nov. 18, operating a vehicle with tine was issued a citation

Remaiya R. Marshall, 26, of Rockford was arrested for criminal trespassing to residence and resisting or obstructing a police officer. On Nov. 18, Destiny M.

Harris, 23, of Cherry Valley was issued a citation for speeding. On Nov. 21, Shannon

D. Zellers, 60, of Byron was arrested on an active warrant. Zellers was transported to Ogle County Jail and held in lieu of bond.
On Nov. 22, Scott C.

Crain, 39, of Byron was arrested for aggravated battery-strangulation, aggravated domestic battery, and theft. Crain was transported to Ogle County Jail.

On Nov. 22, Christopher D. Harmon, 51, of Byron was issued a citation for no valid driver's license.

On Nov. 23, Gentille Niyonsenga, 22, of Rockford was issued citations for operating a vehicle with no proof of valid insurance, operating a vehicle with expired registration, and operating a vehicle with suspended registration.

On Nov. 24, Audra I. Smith, 35, of Winnebago was issued a citation for operating a vehicle with no proof of valid insurance and disregarding an official traffic control device.

On Nov. 24, Jeanette A.

Rose, 30, of Omaha, Nebraska was issued a citation for speeding.

On Nov. 28, Miranda M.

Coblente, 44, of Mt. Morris was issued a citation for operating a vehicle with expired registration.

On Nov. 29, Chistopher

A. Joseph Jr., 22, of Streamwood was issued a citation for operating a vehicle with suspended registration. On Nov. 29, Megan C.

Koser, 26, of Forreston was issued a citation for operating a vehicle with suspended registration.

On Dec. 4, Felipe Obil-Quiala, 41, of Palafor speeding.

On Dec. 6, Juan M. Arreguin-Lopez, 48, of Elgin was issued a citation for speeding.

On Dec. 8, Matthew W. Tuttle, 48, of Byron was issued a citation for speeding.

On Dec. 8, Angel G. Galva, 29, of Rockford was issued a citation for operating a vehicle with suspended registration.
On Dec. 11, Creed J.

Hamar, 29, of Byron was issued a citation for operating a vehicle while license is suspended.

On Dec. 12, Robert L.

Jones was issued a citation operating a vehicle with suspended registration.

On Dec. 12, Madison F. Moser, 18, of Byron was issued a citation for speeding.

Any arrests listed below are merely accusations and the defendant is presumed innocent unless proven guilty in a court of law.



From left to right: Durriyyah Kemp, assistant director; Kelli Morrow (Boone County), Amy Miller (Ogle County), and Lydia Nickels (former DeKalb County; now 4-H program coordinator). Not pictured are Jenny Kvamme and Teresa Schwarz (both Ogle County).

Local U of I Extension staff honored with awards at annual conference

OREGON - Ten local University of Illinois Extension staff members were honored at Illinois Extension's Annual Conference held on Nov. 15-16. The Extension Excellence Awards celebrated the outstanding achievement and exceptional teamwork displayed by talented staff members, from leading innovative projects to leadership in diversity, equity and inclusion. Other staff members implemented a program, Hometown Leaders, which was also selected to be presented to others in a workshop setting during the conference.

Inclusive Excellence Award (Individual)

Judy Hodge, a Program Coordinator in Boone County, initiated a partnership in 2021 in Boone County to enhance the inclusivity of Boone, DeKalb and Ogle Counties Master Gardeners' work and collaborate with the Belvidere Park District, which is part of the Northlands Association for Special Recreation (NASR), whose programs are open to any individual with disability-related special needs. Judy organized monthly Zoom nature meetings for NASR's adult day program, and in 2022, the program moved to the Boone County Health Department's Community Garden. This is where the Master Gardeners taught gardening to NASR participants. Judy facilitated the return of the program to the NASR facility in 2023 with the help of a grant for raised garden beds. This program initiative has positively impacted the participants' confidence and life skills, fostering a sense of pride and learning through gardening and community service. Judy's leadership has been crucial to the success of the program.

Excellence in
Innovation Office
Support (Team)
he Office Support team se

The Office Support team serving Boone, DeKalb, and Ogle Counties has

excelled in innovative collaboration and coordination. This team of five included Jenny Kvamme, Ogle County; Amy Miller, Ogle County; Kelli Morrow, Boone County; Lydia Nickels, former DeKalb County, now 4-H Program Coordinator; and Teresa Schwarz, Ogle County. The team established monthly virtual meetings that strengthened their connection within their offices and beyond, which allowed them to share knowledge, collaborate on projects, and support each other. They have recognized each member's strengths in different areas, which benefits all the offices. This collaborative approach has empowered the team and improved their engagement with tasks, commitment to their jobs, and teamwork. The team's initiative has fostered a stronger bond and understanding among them, enabling them to address common issues and make their offices more efficient and conducive to work spaces. Their proactive approach has made team members feel valued and heard.

Hometown Leaders

Program Presentation

Staff members Kathy Dombek, 4-H program coordinator; Heather Coyle, county director; Mike Delany, community and economic development educator; and Melissa Irwin, 4-H program coordinator, presented a workshop about the Hometown Leaders program implemented with 4-H youth and our partners, the Boone County Board and Boone County Government. This program is targeted to help the younger generation become more familiar with local government functions, learn more about the political roles and career paths reflected in local government, and encourage them to become involved in local government. The staff shared how the program was organized and how it could be implemented in other counties.

OCSWMD releases holiday information

OREGON — Thanksgiving has just passed and the holiday season has officially arrived, so the Ogle County Solid Waste Management Department (OCSWMD) has tips and suggestions for waste reduction and recycling during the holiday season and beyond.

Typical holiday seasons see a dramatic increase in residential waste generation, and 2023 is shaping up to be very similar. With additional purchases, food preparation, entertaining, gift wraps, and packaging, it is no wonder that residents produce more waste this time of year.

While planning meals this season, plan

portions accordingly by checking what you already have at home and by purchasing just what is required for your needs. Utilize reusable shopping bags, if possible, when shopping and have a plan to use leftovers in a timely fashion. If you have a backyard compost pile, use it for those fruit and veggie trimmings, eggshells, coffee grounds, and other plant-based wastes from your kitchen.

Be sure to utilize reusable plates, silverware, cups, napkins, and tablecloths. Avoid disposable options when setting the table this holiday season.

For gift-giving consider gift cards or gift certificates, especially from your local restaurants and shops, or consider the gift of an experience such as a day at the spa or a weekend experience or trip of some kind. These sorts of gifts will eliminate packaging that will need to be disposed of later and can create special memories for those on the receiving end. Also considering sending an electronic greeting card or something through social media to family and friends to avoid paper use and the waste of an old greeting card, and avoid wrapping paper if possible, by using re-usable gift bags.

With more and more shopping being done on-line, try to have your items shipped together if possible to avoid excess packaging. Flatten cardboard boxes for pick-up if you have recycling service. Plastic bags and wrap are not generally recyclable, but can be dropped off at the OCSWMD at 909 Pines Road in Oregon and some local retailers will also accept them for recycling.

If you have curb-side pick-up of recyclables, please remember to recycle right by only placing what is accepted into your bins. Items such as newspapers, magazines,

junk mail, flattened cardboard and paperboard boxes, beverage cartons, greeting cards, non-foil gift wrap, aluminum and steel cans, glass bottles and jars, and plastic containers #1-5 and #7 are all accepted in your curb-side recycling service. Items such as Styrofoam, plastic bags and bubble packaging, pizza boxes, plastic utensils and straws, and other trash are not recyclable and diminish overall recycling efforts when mixed in with recyclables. There are two county drop off recycling

stations as well, with one in Oregon on Pines Road at the Farm Bureau lot and in Byron at the Forest Preserve maintenance lot. The above guidelines also apply for these drop off locations for your recyclables. Please do not leave items on the deck or parking lots as these hosts have been gracious enough to allow the use of their property for community recycling.

The next Ogle County residential electronic recycling drop-off event will be until Jan. 26, 2024, by permit only, at the County Annex building at 909 Pines Road in Oregon. Register for this event by calling at 815-732-4020 or email the OCSWMD at solidwaste@oglecountyil.gov.

However, if you have old holiday light strands that need to be recycled there are drop-off bins at the Ogle County Court House, the County Annex building, fire stations in Rochelle, Byron, Stillman Valley, and Mt. Morris, and village halls in Davis Junction, Polo, Creston, and Forreston. Please only holiday light strands and extension cords; no decorations, garland, metal stands, or other electronics. Remove light strands from packaging and no plastic bags are accepted.

are accepted.

The annual Christmas tree recycling program will continue as well for 2023-2024. The drop-off points remain the same with drop-offs in Byron, Forreston, Leaf River, Monroe Center, Oregon, Polo, and Rochelle. Local FFA groups will also be collecting trees at the curb in and around Oregon, Byron, Polo, and Forreston on Saturday, Jan. 13, 2024. Please have bare trees out at the curb by 8 a.m. that day for pick up. Contact the OCSWMD for specific program locations. The drop-off program starts Dec. 26. Artificial trees, garland, wreaths, metal stands or other decorations are not accepted. Please remove trees from bags as well.



Christmas Church Services





Please Join Us
Candlelight Service at
4:00 and 10:00 pm



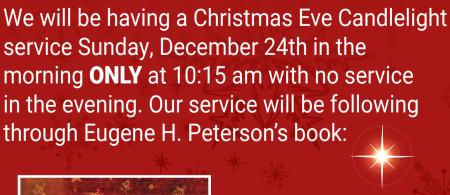
308 E. Brayton Rd., Mt. Morris


815-734-6354 www.trinitymmil.net











103 S. Maple St.

Stillman Valley IL 61084

www.valleycov.org | 815-645-8872

Advent at Kish

The prophet Isaiah gives God's people Good News about the coming Messiah who would redeem them. The truth of Isaiah's words are still Good News for us today.

Join us to find out more:

December 17: Light to am Third week of Advent

December 24: Joy 10am Fourth Week of Advent 10pm Candlelight Service

> Kishwaukee Community Church 8195 Kishwaukee Rd. 815-965-1940 www.kishchurch.org

All are invited to join us for our *9th Annual Christmas Eve Eve Service* Dec. 23rd at 6 pm!

The promise that God is with us, Immanuel, resounds for all time that we are never truly alone, our God is with us. We don't need to be anxious because our God is with us. We don't need to fear the future because our God is with us! Experience a life with God this Christmas season! Come out and have your family photo taken by Dakota Dempsey and stick around after service for Christmas desserts!

No Services Dec. 24th and Dec. 31st Services resume Jan. 7th at 10:45 am

RiverStone

RiverStone Christian Church 609 S. Tenth St. Oregon, IL

Immanuel godwith Us





December 24 ~ 10:30 am Christmas Eve Morning Traditional Worship Service

December 24 ~ 5:00 pm Christmas Eve Service Candlelight, Carols & Special Music



Pastor: Rev. Tyler Spellious *United Church of Byron, Illinois* **Website**: unitedchurchofbyron.org

Your One Stop Shop for Your Last-Minute Shopping!





FACEBOOK
-FOR MORE DETAILS!

Merlin's Greenhouse and Flowers • The Other Side Boutique • Hagemann Hortictutre 300 Mix St, Oregon, IL • 815-732-2969

Holiday Hours: Closed Monday, Dec. 25th Closed Jan. 1st & Jan. 2nd



BEST FLORAL SERVICES
BEST CARDEN / NURSERY CENTER



Then there's the

Certified Angus Beef ® brand

Prices Effective: Wednesday, December 13 thru Tuesday, December 26, 2023 ALL ITEMS WHILE SUPPLIES LAST I NO RAIN CHECKS I NO RETURNS I NO EXCHANGES CHRISTMAS EVE STORES CLOSE AT 5PM | CHRISTMAS DAY STORE HOURS ARE 8AM-NOON











www.sullivansfoods.net Available at all 11 Sullivans Foods including: 101 E HWY 64, MT. MORRIS 815.734.6868 OPEN 6:30AM TO 9PM 7 DAYS a Week



MONDAY, DEC. 18, 2023 • SECTION B • PAGE 1



Oregon boys bowling sets records in Cavalier Classic win

OREGON — The Oregon Hawks boys bowling team competed at the LaSalle-Peru Cavalier Classic at IV Super Bowl in Peru on Dec. 9 and came away with their second consecutive tournament championship, with junior Gavvin Surmo setting several Oregon school records.

In the second game of the day Surmo recorded a 300 game, the third such game in Oregon's 21-year history. In addition, Gavvin started the day with a 256 game and followed the 300 with a 245 game for an 802 three-game total, the highest threegame total in history. At one point he rolled 29 of 30 possible strikes.

Lastly following the three afternoon games, his six-game total of 1,404 also established a school record. His performance was not the only high point in the day, Senior Brady Davis shot a 1,256 series - including games of 246 and 256, good enough for a medal and fifth place on the day. Davis was followed closely by Matthew Stahl with a 1,215 series – a seventh-place finish and RJ Keene with an 1,149 series – 13thplace. Also bowling three games each were Ethan Smice (503 series) and Codey Dunbar (488 series). The team score of 6,015 is the highest team score since the 2016 season.

This was the second consecutive tournament where Oregon took the lead in the first game and never relinquished it.

Oregon's two girls bowled as individuals in the event and Ahren Howy had a 743 series and Katy Miller a 689 series.







From all of us at ReMax of Rock Valley!



109 N Hannah Ave., Mt Morris \$99,000 Call Lori

Sweet 2 bedroom house ready and waiting just for you. All the big items are already updated! The roof and new vinyl siding were just put on this fall. The gas water heater is 2 years old. The furnace and central air are less than 10 years old. The windows are all replacement Thermopa Bedrooms have hardwood flooring. The bathroom has a newer step-in shower. A few more touches and this affordable house is just what you have been looking for There is a patio in the back of the house and a large garden shed in the back yard. Sold "As Is"



1108 Arland Street, Rock Falls \$64,900 Call JD

Affordable ranch living on the edge of town! Located in the East Coloma school district, this 2 bedroom home offers a space to make your own, with tons of potential Featuring a new roof in 2022, plus a detached garage and spacious yard that offers additional value. Whether it may be serve as your new home, or a great addition to your rental portfolio, this home has plenty of possibility! Make



1112 E 3rd Street, Sterling

NOW \$54,900 Call JD

Calling all investors! Bring in immediate cash flow with the opportunity to add tons of long term equity... This two unit residence has lots of potential and is priced to sell. Both units are currently occupied. Seller pays all utilities



403 Birch Lane, Dixon

\$229,900 Call Taylor

The seller is offering a \$5000 flooring allowance given to the buyer at closing. Welcome to 403 Birch Lane located just outside of Dixon. This home is nestled in the gated Lost Lake community with a stunning view of the 88 acre lake. This community also includes access to tennishesketball courts as well as an 18 hole golf course. This home features 3 bedrooms and 2 1/2 bathrooms. Both full bathrooms are freshly updated with tile tub and shower surrounds. The large backyard boasts a fenced in patio area with an in-ground pool features a deep end of 9 feet and a newer liner. Enjoy your morning coffee out on the front porch as you watch the beautiful sunrise over the lake. This home includes the convenience of first floor laundry with a newer washer. The full basement has been completely waterproofed with a transferable warranty from Dry Otter Waterproofing. Don't miss the opportunity to make this elegant home yours, call today! \$229,900 Call Taylor



401 Lillemor Lane, Oregon \$950,000 Call Rebecca

ONE UP A KINDI Custom built with no expense sparker, his refrankance and a Cast stucco construction home is the true definition of luxury. Boasting tremendous cuth appeal, you will be amazed the moment you pull onto the pawer brick driveway at all this property has to offer. Peaturing over 5,000 square feet of living space on the main floor with additional square occupance of the sparker of habitous space on the main floor with additional square occupance of the sparker of habitous space of the sparker of habitous space on the sparker of habitous space of habitous space on the sparker of habitous space of habitous space of habitous space of habitous space of habitous of habitous of habitous or custom built in and living room with gas lireplace. Oversized withouts and sold doors with custom blinds and grand views of your own private oasis. Antico porcelain tile and rown modified pan be found throughout the main floor. Dedicated master suite with large walk in closet, en-suite bathroom, exercise room and heated, outdoor shower for year round usel Grand four season room with tall ceilings and views of the professional landscaping done by Crimson Valley. No longer worry about some removal or moving the yard as this yard is entirely permeable and the entire driveway is heated! There is also a heated garage and workshop. Two stuircases lead to the basement also has 2 framed in bedrooms and additional bathroom along with a full bathroom, laundry area and ample storage. Call for a full amenty list and your private showing today!



3542 Main Street, Polo \$285,000 Call Merri

Welcome Home to this charming 4 (potentially 5) bedroom ranch in a little country subdivision just north of Polo. This property gives you the opportunity to enjoy country living while still having a sense of community. It sits on approximately 3/4 of an acre lot and features a peaceful front and back patio areas. As you enter the home, you are welcomed into the open layout of the dining room living room and kitchen which boasts a generously sized granite island and all updated appliances. Enjoy relaxing in the living room with the gas fireplace or while the sun beams in through the skylights. The office on the main floor is perfect to work from home a 3rd bedroom on the main level. The lower level features a great space for entertaining with the rec room and wet bar all set up and ready for use. There are two additional bedrooms with an other oversized bathroom. Don't forget about the attached 3-car garages with oversized bay and the additional detached 1-car e perfect for additional storage. This home has it all! Solar >- 2019, 11,000 watt Generac Generator 2019. Furnace and replaced in 2018.



710 E Oregon Street, Polo \$259,900 Call Carla

this one-of-a-kind listing located on the edge of Polo! This 3.3 rty includes a unique, fully remodeled 50tt diameter Monolithie, a 28 \times 20 hay barn, a 32 \times 14 horse barn with three stalls, at teehousel. Fall in love with this rustic, coxy home that features all main floor living with an enclosed loft area. Entering the home you are greeted with a warm great room featuring space for living and dining with an open floor plan into a kitchen and live edge but with hand heven Pine posts. This home includes 4 bedrooms, 2 full baths, a great room, a beautiful spacious kitchen, and office orom, and a recentional proom upstains with an additional borous room. Masterful rustic touches include Ponderosa Pine ceilings and borus room. Masteriul rusic touches include Ponderosa Pine ceilings a solid wood doors. The primary bath offers a walk-in state file shower, wh the guest bath features a soaking tub, double vanities, and tons of count space. The laundry orom has a pet bath, and there is also a bull-in-knet runder the stairs. This home provides custom storage areas throughout, giving you space to store without clutter. Newer mechanicals have been installed such as an instant hot water heater and water softener (2017), entire ventilation system including ductwork, A/C, furnace and HRV (2022) and it has the option of in-floor propane heating. All appliances will be stayi including washer and dryer. Located blocks from Polo Schools, outdoor olic pool, and the 5 mile long Joe Stengel Trail for he



2452 III Route 26, Polo \$398,000 Call Lori

Boundless opportunities await with this rural set real estate and business. Located on the intersection of two highways, Rte 26 and Rte 64, smack dab between Forreston, Polo, traffic from bikers to truckers, to from the Rock River to the Mississippi. You can forget city regulations and have creative freedom to make this a music venue, biker bar, heck, you could make it a biker dance hall! There's TONS of room inside for pool tables, slots, a stage, you name it. There's a fully functional kitchen, lots of basement storage, and 3 residential rental units on the second floor as well. The lot itself has plenty of room to expand as you wish. With 3.21 acres to work with, you could have a beer garden, dining patio, outdoor stage, and more!



00 River Road, Oregon \$413,154 Call Carla

32.79 acre parcel is offered as buildable with Ag zoning and with RIVER FRONTGE!! Dock at your own property! This wooded wonderland offers privacy and seclusion like no other property available on the Rock River. Wooded timber with easement access from River Rd.



1107 E III Route 64, Oregon \$450,000 Call Rebecca

NEW ROOF WITH 50 YEAR SHINGLES, GUTTERS AND SOME FRESH EXTERIORE PAINTING AT THIS COMMERCIAL PROPERTY WITH OVER 9,000 SQUARE FEET OF FINISHED SPACE ON A 1.36 ACRE LOT! Prime real estate location located on Route 64 just east Prime real estate location located on Houte 64 just east of beautiful, downtown Oregon. Currently used as a retail space, this property has fresh neutral paint and epoxy coated flooring throughout. The main floor is open and has a great deal of square footage along with a his and hers bathroom. There is a finished loft area that previously erved as office space. Partial basement with a half bathroom and egress windows. There is a large parking lot with plenty of parking spaces along with additional land for expansion of the building or parking area. Currently well & septic with city water/sewer at the lot line. Bring your ideas as the possibilities are endless with this building





















606 E Washington St., Oregon, IL





SPORTS NEWS

Looking to the Forreston tournament

ALKING to the Las Vegas airport to catch a flight, I ran across a few members of the Indiana Pacers. Ironically, we both had basketball on our minds, as they were in Vegas to play the Lakers in the championship of a new-fangled NBA tournament, while I was on my way to Utah to see my granddaughters play.

The only reason our paths crossed is that most of the roads near the airport were shut to transportation because of a shooting at nearby UNLV. I imagine they were on their way to the T-Mobile Arena for practice or maybe back to a hotel.

Besides the million-dollar salaries, the Pacers had a chance to earn another \$500,000 individually if they beat the Lakers. Even with a loss, they would take home a hefty cash price, but that is nature of things when you are the best in the world in such a lucrative craft as basketball.

Unlike basketball at its highest form, I was on my way to see a bunch of 10-yearolds in their first game ever after one practice. But home is where your heart is, and my heart wasn't on watching the NBA. It was on seeing loved ones double-dribbling, traveling, throwing air balls up and fortunately, refs at that level let overlook most of it. So, while the Pacers and Lakers went at it

in a sold-out arena and in front of millions on TV, I sat among a sparse crowd in a

grade-school gym enjoying myself more than if I was courtside in Vegas.

This upcoming week offers me a happy medium between the two with the Forreston



Andy Colbert

boys tournament. One of the longest-running events in the state at over 60 years, the tourney is a nice blend of NUIC and BNC.

It also may be the most stable holiday tourney in the state with virtually the same teams every year. Once you get into Forres-

ton, you don't give up your seat. Centrally located to most entrants, it's like having a yearly family reunion with so many familiar faces among players, coaches, fans and officials.

Credit to Forreston for being the host with the most for these many decades.

Here's an idea for a coffee table book

— a pictorial of iconic Illinois high-school gyms, of which there are many. Most are in downstate, where the sport reigns supreme. Compare that with suburban cookie-cutter types with comfort, but no character.

Another difference between downstate basketball versus elsewhere is that those gyms still have season ticket holders. Season ticket holders for basketball are a dying breed, as the popularity has waned.

Sure, some schools around here offer

it, but not like the old days when it was a sought-after ticket, with some families keeping the same seats for generations.

Wherever you are watching your boys and girls basketball tournaments over the holidays, encourage not just your team, but also the officials.

Don't be a crybaby like Patrick Mahomes, who threw his helmet to the ground and went into a tirade about a call in Kansas City's loss to Buffalo. With a minute left, KC scored a potentially winning touchdown, but it was called back for offsides.

Mahomes, who is generally considered a nice guy, went berserk on the sidelines afterwards. It was an ugly scene and set a poor example. When a star like Mahomes does this,

impressionable young people may believe they should model their behavior after him, as well. I wonder if Mahomes realizes the damage he does to officiating at all levels?

Oddly, the call made by the official was correct and there was no reason to have a beef over it. Even it was a blown call, how about extending some grace for the much-maligned refs.

None of us can be 100 percent perfect.

Andy Colbert is a longtime Ogle County resident with years of experience covering sports and more for multiple area publications.

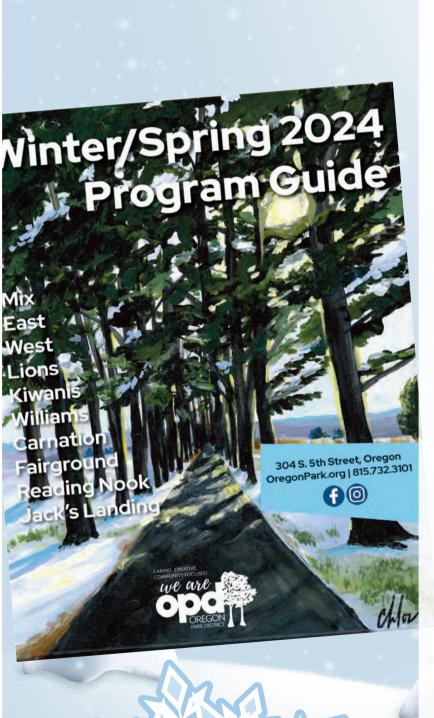
AREA SPORTS

Oregon boys bowling defeats Sterling

The Oregon boys bowling team hosted Sterling at Town & Country Lanes in Mt. Morris on Dec. 6 and raised its season record to 7-2 with a 3,509-3,115 non-conference victory. In another well-rounded performance, the Hawks were led by Gavvin Surmo with a 627 series (203, 247, 177), followed closely by Brady Davis 610 series, Matthew Stahl's 592 series, Codey Dunbar's 572 series, Caleb Ehrler's 557 series and RJ Keene's 551 series. The JV kept its undefeated season going (7-0) and was led by Aiden Currier with a 519 series. The JV2 was led by Landon Bailev with a 446 series.

See SPORTS page 3

Oregon Park District Winter/Spring guide releases Friday, December 22nd at www.oregonpark.org.



Registration

opens Jan.

for members

As 2023 comes to a close, the Oregon Park District is excited to look towards 2024 and the many exciting opportunities ahead.

In preparation for 2024, staff will begin to roll out the 2024-2027 strategic plan. Our team has developed and approved a new Strategic Plan, accompanied by an updated Mission, Vision and Values. Throughout this process, our passionate staff worked together to identify our current culture and the values we plan to pass along to our community. Together, with an impressive range of skillsets, our team is driven to deliver meaningful recreation experiences and events to our patrons which exhibit our abilities to be caring, creative and community-focused.

Other exciting opportunities are also on the horizon. The District applied for an Open Space Land Acquisition and Development (OSLAD) Grant in 2023 to assist with park improvements at Park East. We expect to be notified in January if we receive this important funding. If approved, the OSLAD program would provide up to \$600,000 in grant funding for Park East.

Engineering work will continue in 2024 to complete the bike path connecting Route 64 to Lowden State Park. The District has been awarded \$3,000,0000 in Illinois Transportation Enhancement Funds to complete the bike path and connect our community with one of our beloved State Parks. Keep an eye out for construction to begin in 2025.

I am pleased to report the District continues to be fiscally responsible and will exceed our year end fund balance goals. This is achieved year after year through a well thought out tax levy, careful consideration for our expected expenses, a rolling capital improvement plan and proper long-range planning.

Lastly, a special thank you to the Oregon Park District team. Our community is truly blessed to be served by an amazing group who are caring, creative and community-focused. Collectively, our team has served more than 17,000 program participants, 49,000 facility users and tens of thousands of park visitors in 2023.

I look forward to our continued success in 2024 and invite you to join us on our journey to bring you caring, creative and communityfocused opportunities.

Sincerely,

Erin Folk, CPRE **Executive Director**



SPORTS:

Area sports

From page 2

scores

Oregon boys bowling hosts South Beloit

The Oregon boys bowling team bowled South Beloit at Town & Country Lanes in Mt. Morris on Dec. 12 and came away with a 3,494-2,841 conference victory. Oregon was led by Matthew Stahl with a 692 series (223, 235, 234), followed by Codey Dunbar's 626 series, Gavvin Surmo's 602 series, Brady Davis 542 series, Caleb Ehrler's 519 series and RJ Keene's 513 series. The win raised the season record to 8-2. The Oregon JV boys won in convincing fashion 3,310-1,980, raising their record to 8-0. The JV was led by Ethan Smice with a 610 series, followed closely by Caleb Brooks with a 593 series. The JV2 was led by Landon Bailey with a 521 series and



bowled unopposed.

BYRON PUBLIC LIBRARY

Special Hours

The Byron Public Library will be closed Saturday, Dec. 23 through Monday, Dec. 25 in observance of the Christmas holiday, and Dec. 31, 2023 and Jan. 1, 2024 in observance of New Year's Day. We wish all of our patrons a safe and happy holiday season!

Did you know

That the library has craft projects for adults? During open hours in the Creative Studio adults are welcome to come in and make a free seasonal card or craft from the material available on the studio tables. Please note that table crafts are not available during Teen Time or other library programs in the Studio. Stop by the Creative Studio to indulge in your craftier side!

Creative Studio

Our Creative Studio is open on Sunday afternoons and two evenings a week, so stop by for monthly crafts and to use our maker space equipment! Crafts out on the tables are free of charge, while some other



The Byron Library teen volunteers ran an amazing Reading Buddies program in which they read and made a craft with children. The kids loved the one-on-one attention they received from their teen buddies!

projects will incur a cost depending on materials. Middle school and high school youth can use some of the materials while with an adult, or during Teen Time. Creative Studiohours: Sunday 1-5:00 pm, Monday 9:00 am-1:00 pm & 5-8:00 pm, Tuesday 9 am-1:00 pm & 5-8:00 pm, Wednesday 9:00 am-1:00 pm, Thursday 9:00 am-1:00 pm, Friday & Saturday closed.

Check out Our Mobile App

Did you know that there is an easy way to use the library from your phone? Just download the Prairie Cat app to your phone or mobile device and log in with your library card number and PIN! You'll be able to view your checkouts and holds, renew renewable materials, and search the library catalog. There's even a digital copy

of your library card!

Curbside Delivery

The library is open for browsing, but patrons can still use our curbside service! Place your holds online at byronlibrary.org or call us at 815-234-5107. Not sure what you want? Call us for help! We will call or email you with a confirmation when your holds are ready to be picked up. Call us when you arrive at the library, and

we will bring your items out to you, already checked out. A receipt with your due dates will be included with

your items.

Visit the Byron Library
Facebook page, or subscribe to our newsletters
at byronlibrary.org, to keep
up to date on library news
and programs! Be sure to
also check out the Byron
Library and Byron Library
Teen Instagram pages!

FORRESTON PUBLIC LIBRARY

Book Sale

December 7th through December 30th. Still looking for Christmas gifts or a book to enjoy in the new year? Stop by our book sale anytime the library is open through December 30th! We have new and gently used books and DVDs for all ages and interests.

Toddler/Preschool Storytime

Wednesdays at 10:00 am. Bring your favorite toddler or preschooler for a time

of Christmas stories, songs, crafts, and fun! This relaxed program is a great way for little ones to meet new friends and discover the joy of reading. There will be no Storytime on December 27th and January 3rd.

Community Room

Looking for a place to hold your event? Our community room (with a small kitchenette) is available for meetings, parties, showers, family reunions, and more. Please call the library at (815)938-2624 for additional information.

Soft Plastic Recycling

We are collecting film-type plastic for recycling. This includes plastic bags, zipper type baggies (with the zip portion removed), cereal/snack bags, bubble wrap, and other soft plastic. Please make sure bags are free from debris and remove all paper/sticker labels. Thank you!





Monopoly.

I'm applying to be your new companion, especially if you'd like a nice cat who won't pester you for attention, but will simply be content being nearby. My name is Monopoly and I'm around 2 years old. I was found as a stray and had kittens in a barn! I was a good mother to them just as I will be a good friend to you. It may take me a short time to feel comfortable and safe, but when I do I'll be a very sweet, loving, and calm pet. I hope you'll consider adopting me!



(815) 562-5207 1381 N. 7th St., Rochelle

Timp

Trust with a Groomer is important - our Groomer has over 10 years experience &

rooming

Please call for appointments

expertise.

dachsies to **DANES**

Boarding And Grooming 815-453-2843

1751 Melugins Grove Rd Steward, IL 60553



Call:

Andrew Heiserman 815-561-2123 Christel Ackland 815-561-2153

or

Chris Grimm 815-561-2125

to advertise on the Pet of the Week Page!



Here's Our Card

Whatever you're looking for, these local businesses ask you to consider them first.

ACCOUNTING

Jeanette Heesaker, CPA **Masters in Business Administration**

and Finance Certified Managerial Accountant Accounting and Tax Services

For Business/Individual/Partnership 132 W. Second St., Suite 1 • Byron, IL 61010 (815) 234-8100

AUTO REPAIR



Tony Kurzac

107 E. Washington St. Route 64 Oregon, IL 61061 815-312-7089

Auto Repair

HEATING AIR CONDITIONING Carrier Turn to the experts **GAUL'S CLIMATE CONTROL** 815-734-7314 Randy Gaul 604 N. Division 815-946-2386 Polo, Illinois 61046

AIR CONDITIONING

AUTO REPAIR

Hank's Repair Hank Kaiser-Owner ASE Certified P.O. Box 31 54 Stephenson St. German Valley, IL 61039

Bus. ph. 815-362-3451

Cell ph. 815-238-5144 Fax ph. 815-362-2316



Sell New & Used Tires/Rims

All Makes & Models

Cars/Truck Service

Trailer Repair

Lowest Price Around

AUTO REPAIR Lloyd Duncan 309 N Wesley Ave Mt Morris IL 61054 779-340-0734

CABINETS allevCraft Janderafted quality to last a lifetime

Kitchen - Bath - Laundry - Office - and more! Fully Custom, From Design to Installation Free Estimates, Friendly Local Service

Come visit our showroom 2477 E. IL Hwy 64 Oregon, IL 61061 **Appointments Appreciated**

Contact Eric

Fax

815.973.9951

815.900.2090

CANNABIS CONSULTING



Christopher Valdivieso

valdiconsulting.com

To Book a Phone Consultation, Call Today!

Call: 815-973-2086 or Email: christophervaldivieso719@gmail.com

CONCRETE **Neil Wills**

Free Estimates Fully Insured

President / Owner Flatwork / Foundations

815.978.6073 741 Oaks Lane

Byron, IL 61010



CONSTRUCTION

Mark Miller Construction For All Your Building Needs!

Commercial/Residential Work SERVING OGLE COUNTY FOR OVER 30 YEARS

- New Construction Roofing • Windows • Additions · Complete Remodeling · Siding · Painting · Interior/Exterior
- Drywall FlooringDecks
 - Free Estimates Lead Certified

815-761-1626

CONSTRUCTION **NAVARRO & SONS Construction Company**

Ceramic Tile • Wood Floors • Painting • Siding-Basements • Room Additions • Baths • Kitchens Over 25 yrs. exp. Custom touch No job too big or too small FRANK NAVARRO · OREGON / BYRON PHONE: 815-234-7588 FAX: 815-234-7568



WWW.5ALARMFIREWORKS.COM
FESTIVALS, CONCERTS, WEDDING HOMECOMINGS, CORPORATE EVENTS

FENCING

PRAIRIE FENCE

815-677-1402

- Agircultural Residential Commercial
- Hi-tensile electric Vinyl fencing - Woven wire - Chain link
- Board rail - Horse fence
- Split rail - Privacy

FREE ESTIMATES!

FIREWOOD FIREWOOD 815-751-2255 ALL HARDWOODS, SEASONED, DELIVERED, STACKED

GARAGE DOORS 990 W Pines Rd. Oregon, IL 61061 815-440-9827 office@illinoisdoormasters.com

Servicing and Installing Garage doors

HANDYMAN

GUTTERS



CALL FOR EE ESTIMATES 5" 2 6" Seamless Gutters

GUTTER GUARDS & GUTTER CLEANING



FREE **ESTIMATES**

HOME IMPROVEMENT & RENOVATION, LLC

Dan Houston 815.871.5748 • Craig Kosch 815.566.7424

www.integrityhomeimp.com

HAIR CARE 22 Main Street < Leaf River II Men, Women, Kids 815-738-6122 HAIR CUTS



Toby Behmer Owner/Applicator Stillman Valley, IL 815-393-6471 toby@turfrxil.com

Fully Licensed Lawn Treatments Tree & Ornamental Care General Pest Control Mosquito Suppression Over 15 Years Experience

C.J. HOME MAINTENANCE and REPAIR We fix almost anything in and around the home!

20 Plus Years Experience Regular and Emergency Service 24 Hours A Day 7 Days A Week Phone 1-815-234-4511

PAINTING

PAINTING

K & J

DECORATING. INC.

Specializing in painting or staining kitchen

cabinets or woodwork.

STORAGE SHEDS

tructures We Specialize in Portable/Quality Built Storage Sheds

See Displays at 3500 S. Chana Rd. Chana IL 61015

Call Norm or Albert for Free Literature packet

779.861.3542

TREE REMOVAL

NO JOB TOO SMALL!

Over 40 Years Experience

Cell 1-815-222-6239

WALLPAPER

FREE ESTIMATES

Byron, Oregon, Mt. Morris Areas

Cell (815) 353-5754

Stillman Valley, IL

STAINING

Insured



New Construction • Complete Remodels • Additions • Windows Doors • Sunrooms • Kitchens • Basements • Baths • Garages

PAINTING Tennison Painting

VISA



Ph: (815) 501-2893 Email: |imtennison@gmail.com www.TennisonPainting.com

TREE CARE 'Your Trees

Certified Arborist!" Trimming & Removals • Climbing Specialists • Insect & Disease Control

• Planting Service • Arborist Consulting Fully Licensed & Insured

WATER SOFTENER

732-4710



Deserve a

PET GROOMING

Dun Wright Grooming MOBILE

GROOM **Cut of Your Choice**

- Less Stress on Yourself and Your Pet
- No More "Separation" Anxiety No More Day-Long Waits for Pets
- (depends on coat condition Specialty/Flea Baths Available Bath/Hand Blow-Drying/Toe Nails Clipped

Contact person: 815-440-4779 Pam Wright

High Top Tree Service LLC Byron, IL Tree removal/trimming * Storm damage Stump grinding

TREE SERVICE Climbing specialist Call or Text: 815-980-0678

Tree Trimming



• Stock & Custom Design

· Many Options Available

Removal Stump Grinding Storm Clean Up Gabriel Mack P: 779-251-0254

• Competitive Pricing Site Preparation Available

F: 815-946-4372

Over 30 Years Experience AFFORDABLE WATER 815-625-3426

Toll Free: 877-353-7638



WHEELS

Wouldn't you like your business card seen by 28,500 people? CALL 815-732-2156

BERTOLET MEMORIAL LIBRARY

Holiday Hours

Bertolet Memorial Library will be closed Friday December 29th through Monday, December 25th. We will also be closed Monday, January 1st.

Mitten Tree

Mittens to wear; Hats for their hair; Scarves for their neck: Gloves too? Check. Our annual Mitten Tree is now on display through the end of December. Please help decorate our Mitten Tree with thick, warm mittens, gloves, hats, and scarves for all ages. Items will be distributed through New Life Community Center in January.

Snow Removal

Bertolet Memorial Library is accepting bids for snow removal from our sidewalks. Following an overnight snowfall, snow will need to be removed by 10:00 AM, and some daytime snow removal may also be necessary. Please submit your written proposal to the library in person or by email to bertolet 705@gmail.com. For more information, please contact Linda at (815)738-2742.

YOUTH PROGRAMS Mr. Steve's Ho Ho Ho **Christmas Show**

Saturday, December 16th, 10:00 AM Mr. Steve returns for a special Christmas program! There will be seasonal songs, special trivia prizes, and candy canes for all!

Drop-In Winter Craft Night

Monday, December 18th, 5-7 PM Kids & Teens: Drop in to the library to make seasonal crafts to take home.

Holiday Movie

Wednesday, December 27th, 3:00 PM In this 2018 remake of a Christmas classic is a grumpy old creature living in a cave on Mt. Crumpet who can't stand to see his neighbors in Whoville enjoying themselves. Things are especially bad at Christmas, when the Whos kick their merriment into high gear with fantastic celebrations. This year, the Grinch decides to dress up like Santa Claus on Christmas Eve and steal all the Christmas gifts and decorations so the Whos can't enjoy the season. What he finds, however, is that Christmas in Whoville is much more than gifts and decorations, it's a time to celebrate love and friendship.

Grinch BINGO

Tuesday, January 2nd, 4:00 PM Last week, the Grinch learned that Christmas is more than gifts and decorations. This week, celebrate those friendships by bringing your friends to Bertolet Memorial Library for a seasonal edition of Grinch BINGO!

Stories with Stacey

Thursdays at 10:00 AM Join Miss Stacey for fun stories for your toddlers and preschoolers! No Stories on December 28th or on January 4th.

ADULT PROGRAMS **Holiday Movie**

Wednesday, December 27th, 3:00 PM In this 2018 remake of a Christmas classic is a grumpy old creature who can't stand to see his neighbors in Whoville enjoying themselves. This year, the Grinch decides to dress up like Santa Claus on Christmas Eve and steal all the Christmas gifts and decorations so the Whos can't enjoy the season. What he finds, however, is that Christmas in Whoville is much more than gifts and decorations, it's a time to celebrate love and friendship.

Grinch BINGO

Tuesday, January 2nd, 4:00 PM Last week, the Grinch learned that Christmas is more than gifts and decorations. This week, celebrate those friendships by bringing your friends to Bertolet Memorial Library for a seasonal edition of Grinch BINGO!

December Book of the Month

The Christmas Bookshop by Jenny Colgan: Carmen and Sofia are sisters who do not get along. Carmen begrudgingly moves in with Sofia to help care for her children and be closer to her new job. As Carmen settles into redesigning an old bookstore and attracting new clients into it, she learns more about herself and people. Can this new perspective on life heal the sisters' relationship? Stop by the circulation desk to pick up your copy.

December Take & Make Craft

Welcome in winter with this pretty star and the options are endless to make it. Stop by the circulation desk to pick up your kit.

Create-a-Card

We will formally resume in the spring, but supplies will be available year round for independent access.

Plastic Recycling

We ask that you make sure plastic is clean with no debris in the donation. *No animal feed bags are allowed* Also please remove any ziploc-type seals and paper/ sticker labels. Thank you for your cooperation.

NEW RELEASES Adult Books

Marshaling Her Heart by Mary

The Oceans and the Stars by Mark

The Ball at Versailles by Danielle

POLO LIBRARY NEWS

YOUTH PROGRAMS

Tot Time Tuesdays

Tuesday mornings at 10 a.m., for ages 1 to 3, social time for the littles and grown ups, many hands-on activities, arts and music, and of course, storytime & snack!!

Maker Baker Monday

3rd Mondays monthly, Maker Baker Monday, December 18th, 4:30 p.m. to 6 p.m., in our library

downstairs kitchen area, put your personal holiday touch to cookies, open to ages 10 & up, registration is required & space is limited.

ADULT MONTHLY PROGRAMS Book to movie

3rd Thursday, December 21st at the Polo Library, join the group for January's book to movie, read "Agatha Raisin and the Quiche of Death #1" by M.C. Beaton and watch "Agatha Raisin - Season One". If you like to join this group, please stop in to get your copy of the book and movie.

Book discussion

4th Monday, December 18th at 1:00 p.m. at the Polo Library, book discussion of "Wake Up With Purpose!" by Sister Jean Dolores Schmidt. January's book will be "Black Cake" by Charmaine Wilkerson.

DNA Genealogy Assistance

1st Wednesday, 5 p.m. to 7 p.m. and 3rd Saturdays monthly, 10 a.m. to 12 p.m. (December 6th & December 16th), Donna Baumann will be here to help you with genealogy questions, DNA questions or just help research your genealogy with any resources she has access to.

Yoga with Becka is back!!

Wednesday, December 27th, 6 p.m. to 7 p.m., downstairs children's library area. Encouraged to bring your own yoga mat. Registration is required, space is limited. Yoga will be held on the last Wednesdays, monthly.

Library of Things

Check out our Library of Things for hands-on activities, board games, Playaway learning tablets, educational books with learning materials, STEAM type kits, and more for **ALLAGES!!!**

Reminder

Visit pololibrary.org to access the online catalog, to see what programs and services we offer, and for the latest public events held here at the library. Call us at 815-946-2713 for more information.

AREA CHURCH DIRECTORY

BYRON

ALL SAINTS LUTHERAN CHURCH 624 Luther Drive, Byron IL 61010 815-234-5277

Pastor: Janet Wold Sunday Worship Service held at 9:00 am. A recording of each Sunday's worship service is available on our Facebook page and our website later in the day. Communion is served every Sunday. Sunday School for ages 3 through Adult is held at 10:00 am September through May. Confirmation studies for 7th and 8th grade students are held each Sunday morning at 10:00 am. Monday afternoon Bible Study is held at 1:30 pm via Zoom. In person Bible Studies are held Tuesday evening at 7:00 pm and Wednesday afternoon at 1:30 pm. Book Club and The GATHERING meet monthly; quilters meet twice monthly. Visit our website http://www.AllSaintsByron.org or call the church office for further information.

CORNERSTONE FAMILY CHURCH

205 N. Peru St., Byron 815-234-8737 cornerstonefam ily.church Sr. Pastor: Erik Ness, NextGen/ Family Pastor: Collin Nicholls Children's Ministry Director: Lori Martin

Worship Service on Sundays at 10am with Children 's Worship Service and Sr High Youth Min istry Sundays at 6:00pm, Jr High Youth Ministry Wednesdays

at 6:30pm Numerous Small Groups Available for All Ages throughout the week . Please call our Church Office or visit our website for more details . Office Hours: 8:00am -4:30pm Mondays-Thursdays

BYRON ST. MARY CATHOLIC CHURCH

226 E. 2nd St, Byron, IL 61010 - Phone 815-234-7431 - Fr. Richard Rosinski. Weekday Masses: Tuesday - Friday 7:30am, Weekend Masses: Sat. 5:00 pm, Sun. 8:00 am and 9:30 am, Reconciliation: Fri. 8:00 am – 8:30 am; Sat. 3:30 pm – 4:30 pm or by app. Eucharist Adoration Fri. 8-9am www.saintmaryinbyron.org secretary@saintmaryinbyron.org

SHEPHERD EVANGELICAL FREE CHURCH NEW LOCATION! Jarrett Prairie Center 7993 N. River Rd., Byron Phone 963-

5216 Rev. Michael Axmark, Pastor. Discover Time 9:30 a.m., Fellowship 10:15 a.m., Worship 10:30 a.m. Mailing Address: P.O. Box 838, Byron, IL 61010

UNITED CHURCH OF BYRON

A Member of the United Church of Christ 701 W. Second Street; PO Box 927, Byron IL 61010, 815-234-8777 Email: ucb@comcast.net Website: unitedchurchofbyron.org Pastor: Rev. Tyler Spellious Youth Ministry Coordinator: Richard Simpson

Sunday Schedule & Worship opportunities: Service of Meditation & Prayer: 8:15am- 8:45am Adult Sunday School Hour: 9am Kids Sunday School: (for ages 3 thru 5th grade) 9:30 -10:15am Coffee & fellowship time: 9:30am - 10:30am Main Worship: 10:30am

Spark Youth Group (for ages 6th grade thru 12th grade) - Sundays, 5pm-7pm For complete ministry schedule and other activities, please check our website or Facebook page or contact the church office. Whoever you are or wherever you are on your journey, you are welcome here!

BEACON HILL ASSEMBLY OF GOD "Building Faith for Life"

6467 N. German Church Rd., Byron, IL - Ph. (815) 246-2685 - beaconhillbyron. org Mailing Address: P.O. Box 448, Byron, IL 61010 Pastor: Gary Cortese

Service Times: Sundays at 10AM; Wednesday night Faith-Lift at 6:30PM Find us on Facebook/Beacon Hill Assembly of God

CHANA

CHANA UNITED METHODIST

Pastor Josh Brown, 606 Main Street, Chana, IL 61015. Church office 815-732-7683. (E-mail address: chanaumc@gmail.com Adult & Children's Education 9:00 a.m. Worship Service 10:30 a.m. Holy Communion celebrated the first Sunday of each month. At Chana Church you will find Open Hearts-Open Minds-Open Doors.

DAVIS JUNCTION

DAVIS JUNCTION UNITED METHODIST CHURCH

Open Minds, Open Hearts, Open Doors • "God's Heart in Our Community" Located in town on Rt. 72 • Our Pastor is Rev. Keith Kelsey-Powell **Sunday** Services: Worship 10:30am, Childrens time during Worship Service. Fellowship following the Worship Service each Sunday. Communion the first Sunday of the month. Potluck luncheon following Worship every 4th Sunday, except in the summer months of June, July and August. Various small groups meet throughout the month. For more information about the small groups please call 298-2310. AA meets Wednesdays at 5:30pm and Saturdays at 9am. For more information please visit our website WWW.DJUMC.ORG

DIXON

LOST LAKE COMMUNITY CHURCH OF THE NAZARENE

Pastor John Trotter 815-973-5981 90 W. Flagg Road Dixon IL 61021

8:00am Sunday School 9:00am Church Service www.lostlakechurch.org

FORRESTON

FAITH LUTHERAN CHURCH 402 2nd Avenue, Forreston, IL 61030, Phone 815-938-3203Pastor Scott Ralston Sunday Worship 9:00 am; Sunday School 10:00 am

FIRST UNITED METHODIST CHURCH 402 First Ave., Forreston, IL Phone: 815-938-2380

Pastor Suna-Eun Kim OPEN HEARTS, OPEN MINDS, OPEN DOORS Worship at 9:00 a.m. (childcare provided) with coffee and fellowship immediately following Sunday School An AA meets Mondays, 8:00 AM. Monthly United Methodist Women's meetings. God is Good, All the Time, All the Time, God is Good!

ST. JAMES LUTHERAN CHURCH

Pastor Karen Tews West Grove Rd. At Columbine Rd. Worship Service 10:30 am. Communion is served every Sunday. "Singing the Song of Christian Faith in Worship, Service, Learning, Outreach and Welcome" in a beautiful rural setting.

Everyone is cordially invited to be with us.

LEAF RIVER

ADELINE ZION EVANGELICAL CHURCH 9106 Cedar St. in Adeline, Leaf River, IL 61047 • Ph:815-541-4863 Sunday Services: Sunday School 9:00 am, Worship Service 10:15 am VISITORS WELCOME

LEAF RIVER BAPTIST CHURCH

Pastor Billy Hardy Live Sermon Streaming: Sundays at 10:00 AM at www.facebook.com/ LEAFRIVERBC/ Archived Sermons on our YouTube channel: Leaf River Baptist Church (Until further notice)

9:30 Church Service. Nursery available, 11:00 Sunday school for all ages. Nursery available 6941 N Mt Morris Rd, Leaf River, IL 61047 815-738-2205 leafriverbc@gmail.com

LINDENWOOD

IMMANUEL LUTHERAN CHURCH – LCMS immanuel-lindenwood.org (for sermons, events, etc.) 16060 E. Lindenwood Road, Lindenwood, IL 61049

815-393-4500 • office@immanuel-lindenwood.org **Sunday Mornings:** Divine Service @ 9am; Food & Fellowship @ 10am; Sunday School and Adult Bible Study @ 10:30am Food Bank: 1st and 3rd Saturdays, 9am-12pm Pastor: Rev. Dr. Matthew Rosebrock pastor@immanuel-lindenwood.org

LINDENWOOD UNION CHURCH 101 N Galena st, P.O box 67, Lindenwood

Regular worship service Sundays at 10:00am with fellowship following.

Tuesdays 10:00 am Sr Exercise! Lunch afterwards. Thursdays 1:00 pm - 3:00 pm Library time. Snacks and coffee. For more information call 815-985-7054. Everyone is welcome!

KINGS

ELIM REFORMED CHURCH

140 S. Church Road, Kings, IL 61068 • Pastor Marv Jacobs Phone 815-562-6811 E-mail: goelimchurch@gmail.com Website: www.goelimchurch.org Sunday morning worship 10:00 am

Pastor Marcia Peddicord

MOUNT MORRIS

DISCIPLES UNITED METHODIST CHURCH "By God's grace in Christ, we LIVE, LOVE, and SERVE"

All are welcome here! 9:30 a.m. - Sunday Worship with Communion open to all, followed by fellowship 10:45 a.m. Sunday School (Sep. – May) 102 N. Maple Ave., Mt. Morris, IL 61054 815-734-4853 secretary@disciplesumc.org www.disciplesumc.org

EVANGELICAL FREE CHURCH OF MT. MORRIS 102 S. Seminary Ave., Mt. Morris, IL 61054 815-734-4942 www.efcmm.org Senior Pastor: Bruce McKanna. Sunday Schedule: 8:30 a.m. Sunday School

for all ages. 9:30 a.m. Coffee Fellowship. 10:00 a.m. Morning Worship with Childcare and Children's Church. MT. MORRIS CHURCH OF THE BRETHREN 409 W. Brayton Road, Mt. Morris, IL 61045 Phone 815-734-4573

Pastor-Rodney Caldwell. Sunday Worship 9:30 a.m. followed by fellowship time and Sunday School. Worship service available online, call for details. Email: mtmorriscob@gmail.com

MT. MORRIS TRINITY LUTHERAN CHURCH 308 E. Brayton Rd. Mt. Morris, IL Phone: 734-6354 Rev. Josh Ehrler Worship Services: Saturday 5:30 PM; Worship Sunday 9:30 AM . Sunday Church School - follows Worship Service (Sept.-May) Chime Choir

Wednesday 6:00 PM LITTLE PRAIRIE MENNONITE CHURCH

409 W Brayton Rd. Mt Morris, IL 61054 (Church of the Brethren Basement Entrance) Worship Services: 10:00 AM Sunday Morning, 7:00 PM 1st & 3rd Sunday Evening, 7:30 PM 2nd & 4th Wednesday Evenings of the Month. Pastor: Norman Reinford 779-861-3700

OREGON

EAST OREGON CHAPEL CHURCH OF GOD

East Oregon Chapel Church of God The Sharing is Caring Church Pastor Jesse Allen EOCCOGministries@gmail.com 107 N Daysville Rd. Oregon, IL Phone: 815-732-2960

Sunday School 9:30 a.m. with Sunday Worship following at 10:30 a.m. Breakfast is served every fifth Sunday beginning at 9:30 a.m.
Wednesday evenings both Adults (all year) & Youth (during the school year) meet weekly beginning at 6:30 p.m.

In the event that Oregon Schools are not in session the Youth group does not meet Thursday morning Women's Bible study meets at 10:30 a.m. We look forward to meeting you!

EBENEZER REFORMED CHURCH

2997 N. German Church Rd., 815-732-6313 3 miles east of Oregon on Rt. #64 then 2 miles north on German Church Rd. \bullet Rev. Josiah Youngquist www.EBENEZERREFORMED.com • Sunday school 9:00 a.m. Worship 10:00 a.m.

LIGHTHOUSE UNITED METHODIST

Pastor Dave Rogula 4962 S. Daysville Rd., Oregon, IL 61061 lighthouseUMC@ Worship at 11:00 a.m. Holy Communion celebrated the first Sunday of each of month. Lighthouse will lite up your life!

OREGON CHURCH OF GOD 860 W. Oregon Trail Road Oregon, IL. Phone: 732-6847 or 732-2604 Pastor Michael Hoffman; Sunday School, 9:15 a.m.; Morning worship, 10:30 a.m.;

Wednesday activities: Adult, Children, and Youth Groups 7 p.m. At the church. **OREGON FIRST BAPTIST CHURCH** 505 Hill St. Oregon, IL 61061 Phone: 732-2642

Pastor: David Snow "A Christ-centered, Bible-believing, family-oriented ministry." Sunday School 9:30 a.m.; Sunday Morning Service 10:30 a.m.; Sunday Evening Service 6:00 p.m.; Wednesday Night Bible Study 7:00 p.m.

OREGON UNITED METHODIST CHURCH 200 S. 4th Street, Oregon, IL 61061 | 815-732-2994 | www.oregonumc.org Pastor Rev Megan Smick 9:00 am Adult & Youth Bible Study 10 am Worship & Children's Sunday School In-person or live on Facebook

https://www.facebook.com/OregonUMC

5:30 pm Wednesday Night Meal

All are welcome!

RIVERSTONE CHRISTIAN CHURCH

609 S. 10th Street , Oregon, IL 61061 Pastor Craig Arnold ~ 812-236-1213 Sunday Service @ 10:45 AM ~ contemporary style worship with coffee and doughnuts in our cafe! Online worship is also available via Facebook. We believe in sharing Communion every Sunday as an act of worship. RiverKids Service @ 10:45 AM for nursery-6th grade ~ provides a safe and fun environment where kids can learn about who God is and who they are because Encounter Youth Ministry for kids in 7th-12th grade meets on Sunday afternoons.

Please see our Facebook page for scheduled dates and times.

For complete ministry info and events, visit us online at Riverstonecc.com or on Facebook at facebook.com/RiverStoneChristianChurch ST. BRIDE'S EPISCOPAL CHURCH

1000 Highway 64, West (Hwy 64 W & Mongan Drive on Liberty Hill), Oregon • 732-7211 - Office Rev. Eldred George

Webpage: saintbrides.org • E-mail:saint.bride.church@gmail.com • Worship Services: Sunday 10 am Holy Communion with Hymns

ST. PAUL LUTHERAN CHURCH, NALC 114 S. 5th St. Oregon, IL Phone: (815) 732-2367

11:30 a.m. Worship **POLO**

Rectory/Office: 211 North Franklin Ave., Polo, IL 61064

Website: stpaulnalcoregonil.weebly.com

10:15 a.m. Fellowship/Education hours

PHONE: 815-946-2535 • Rev. Joseph P. Naill

Masses: Sun 10:30am, Tuesday Mass 8 a.m. Sacrament of Reconciliation: First Sunday of each month after 10:30

ST. MARY CHURCH

OFFICE HOURS: Tuesday-Friday from 9 a.m. to 3 p.m.

302 S. Franklin Ave., Polo, Illinois • 815-946-2848 • Luke N. Schier, Pastor Sunday Worship: 9:30am We include our children in our Sunday Worship Experience. ""THE GRAND Kids Class" Ages 3-10 are then dismissed right after Praise & Worship. Blended Services. "Passion for God" "Compassion for People" Visit our website: PoloOpenBible.org

CHURCH OF THE OPEN BIBLE

CROSSROADS COMMUNITY CHURCH ~ POLO CAMPUS

Meeting Sundays @ 10AM Service 205 N. Jefferson Avenue, Polo ~ 815.837.5255 nolo@crossroadscn.com We offer contemporary worship and relevant Bible teaching through engaging messages and powerful video. Join us after services for coffee, snacks & fellowship. Kidzlink Children's Ministry (nursery-5th grade) ~ during 10AM

FAITH DISCOVERY CHURCH 801 W. Oregon St., Polo • 815-946-3588 • Jeremy Heller, Pastor

Sunday School 9:00 a.m., Worship Service 10:00 a.m., Nursery Available,

Wednesday Bible Study 7:00 p.m. We Are an independent non-denominational Christian church, Visitors are always welcome **FAITH UNITED METHODIST CHURCH** 702 E. Dixon Street, Polo, IL 61064 • Tel:815-946-3212

Crave Youth Group (6th-12th grade) $^\sim$ Wed. 6:30PM - June 1st .

Visit our website: www.crossroadscn.com

Sunday School for all ages 9am followed by Worship at 10am Pastor Brian LeBaron Website: www.faithumcpolo.com • facebook.com/Faithumcpolo

STILLMAN VALLEY RED BRICK CHURCH OF STILLMAN VALLEY

Pastor Rev. Dr. Chris Brauns | Associate Pastor David Bogner 207 W Roosevelt Road (Rte 72), Stillman Valley. 815-645-2526 | www.theredbrickchurch.org Sunday: Worship at 9:00 and 10:30 am. Sunday School at 9:00 am. Wednesday: AWANA (Sept – April) from 6:00 to 7:30 pm. Men, women, youth Bible Studies throughout the year. See website for all activities or contact the church office.

KISHWAUKEE COMMUNITY

EVANGELICAL PRESBYTERIAN CHURCH 8195 Kishwaukee Road, Stillman Valley, IL 61084 / 815-965-1940 Rev. Nick Garner, Pastor www.kishchurch.org Sunday Schedule: Discipleship Hour 9:00 AM, Coffee Fellowship 11:15 AM

For complete ministry schedule check out our website or call the church office. **VALLEY EVANGELICAL COVENANT CHURCH**

Lead Pastor Barry Norris 103 S Maple St, Stillman Valley, IL 815-645-8872 | www.valleycov.org Sunday Morning 9am 'Gather' for learning & conversation, 10:15am Worship both onsite and online at facebook.com/YECCfSV Home of Valley Covenant Preschool 815-645-8882 Director Jill Huber Bible Studies, Youth Group, Bread of Life Food Pantry Please visit website for more information or contact the church office M-F

GRACE FELLOWSHIP CHURCH DAVIS JUNCTION

Pastor Brad Pittman www.graceisforyou.com 10479 E. High Rd., Stillman Valley, IL 61084 • 815-973-1369 **Worship Service: Saturday at 5pm** Pastor Brad Pittman

WINNEBAGO

MIDDLE CREEK PRESBYTERIAN CHURCH

12473 Montague Road, Winnebago, IL 61088 Located West of Tower Road on Montague Rd. Sunday: Worship Service at 9:30 am. Office Hours: Mon., Tues., Thurs. & Friday 9am-2pm.
Phone: 815-335-2609. Email: middlecreekchurch@gmail.com

MT. MORRIS PUBLIC LIBRARY

Library Closings

Mount Morris Library will be closed on Monday, 12/25, to allow staff to celebrate Christmas with loved ones. The library will also be closed on Monday, 1/1, to celebrate the New Year! Happy Holidays to Everyone!

Story Time!

We will be reading books and the children will create a craft this Wednesday, 12/20. Story time is every Wednesday @11:15, bring your little ones to enjoy stories and a craft at the Mount Morris Library!

Take-n-Make

Stop by any time this week to grab the new craft kit for the holiday! It is a Santa Candy Cane holder. This is a great craft for any age and you can take it home to make it when you are ready! Available while supplies last!

Christmas Chain

We are building a great chain all around our Christmas tree! Drop in to create your chain to add to our tree! We would love to have it loop around the tree over and over and over and over...

Lego Club This Week!!!

Lego night is the third Thursday of each month. Stop by on December 21st, from 6 – 7pm! Bring a friend and build some fun with Lego bricks! All children and parents are invited every third Thursday of the month. Children under 8 need to bring a parent with them.

Cookie Decorating!

School's out and that means it's a great time to visit the library and give those kids something to do! Stop by on Saturday, December 23 between 11:30am-1:30pm to decorate cookies!!! We will have premade cut-out cookies and all the frosting and sprinkles needed to make a gorgeous cookie! Kids will get to take their cookie home with them to eat-or leave out for Santa!

Board Game Extravaganza!

The library always has LOTS of games but let's get them out and really have a great time! Families can stop by on Thursday, December 28, anytime between 2-6pm to play some awesome board games! We will have popcorn and juice to keep you going!

School's Out!

Stop by the library daily for activities for the kids! We will have a variety of different craft projects, activities, and coloring sheets. Not to mention our assortment of games and toys that can keep them occupied! Let us help find an interesting book or movie to take home, too!

Axis 360 is changing to BOUNDLESS

Your library's Axis 360 digital service has been upgraded to Boundless. The library can provide you with information about the transition to Boundless. All your user info and history, including holds position, bookmarks, notes, and other saved data will be seamlessly transitioned to the new Boundless platform.

Adult Book Club

The December book is "A Christmas Memory" by Richard Paul Evans. Described as "From the #1 New York Times bestselling author of The Christmas Box and the Noel Collection comes A Christmas Memory, a poignant, deeply felt novel about loss, grief, the healing power of forgiveness, and the true meaning of the holiday season." Everyone is welcome to join this book club group! Copies of the book are available at the library. Contact the library for more information about when this group meets

Cookbook Club Next Meeting!

Join us as we explore The Cookbook Club! Wonderful

recipes combined with friendship creates something both beautiful and delicious! Stop by to choose your recipe from this month's book and bring your dish to pass at our next meeting! Join us on January 9th this month, 6pm at The Senior Center for another exciting meal!

Ink with a Friend: Card Making at the Library

The holidays are here and we know what a great time it is to make some lovely home-made cards to send to family and friends. We will be offering a card-making class from local crafter, Liz Gullett. She will be here on Thursday, January 11th from 5-7! You will get all the materials to make two beautiful cards to take home. Stop by to see the samples, fees are by donation. Registration is limited so call the library or stop by to save your spot before January 4th!

Display Case Showings We have a new display just for the holidays! Stop by to

see the gorgeous holiday showcase of a wintery town and a beautiful creche! We are always looking for collectors or artists who are willing to share their treasures in our display cases. If you are interested, please call, 815-734-4927. **Explore More Illinois**

Explore More Illinois is easy to use with your library card. Visit the library's website to browse attractions. You can find the information on our website, www.mtmorris-il. org under the resources page.

Adult Programming

We are trying to get back into the swing of offering monthly programs for adults. We would love to hear from you. Do evenings or weekends work better? Do you have any program ideas? Do you have a program you would like to share? Contact Mary Cheatwood at the library through email at mmlib@mtmorris-il.org or call 815-734-4927.

Weekly Brain Busters

King Crossword **ACROSS** 1 TiVo precursor 4 Wide 15 17 9 America's 20 uncle 12 Consume 24 13 Heart line 14 La-la lead-in 25 26 27 28 29 15 Gym machine 31 33 34 17 And so on (Abbr.) 36 38 40 18 Nabokov novel 42 43 19 Bowling lanes 47 45 46 21 Packs tightly 24 Go yachting 48 50 49 52 25 Yale grad 55 26 Author 54 56 Umberto 28 Aegean island 31 Building 10 Bohemian

- 56 Schlep 57 Air safety org. 11 Apple com-
- 33 Farm female Philly hoop
 - ster
- 36 Rice recipe 59 Director Lee 38 PC key
- **DOWN** 40 Chaney of horror films 1 Animal doc
- 41 First lady of scat

wings

order

35 Steakhouse

- 43 Bistro furniture
- 45 Telepathic
- 47 Sushi choice
- 54 Memo letters

55 Deadly virus

- 48 Hostel 49 Heavy burden 8
- Train unit
- 3 Hwy. 4
- Villain
- 5 Woo
- "... quit!"
 - Texas city
 - 9 Sheet metal

 - producer

puters 16 Small batter-

20 Tale teller

port

22 "That's -

know" 23 1.000-vear

spans

need to

21 Army trans-

ies

- World record? 27 Have debts 51 Slangy suffix

 - 29 Bassoon's kin 52 Sister
 - 30 Taxpayer IDs 53 Silly Putty 32 Pretzel topper container

34 Getty of "The

flickerers

39 Salad type

42 Suspect's

excuse 44 Crunchy

45 Peeve

sandwich

46 "May It Be"

50 Bagel topper

singer

37 Fireplace

Golden Girls"

© 2023 King Features Synd., Inc.

MAGIC MAZE

В

E

 \mathbf{E} E Τ R R O

K L

R Q

O

E M K

H F D C O A Y G W L T E L V O

SOPNHLKAAAPIFW

H F E C B Z Y W M R B W V U Find the listed words in the diagram. They run in all

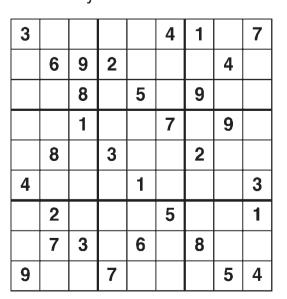
directions forward, backward, up, down and diagonally Unlisted clue hint: YOUR TRUSTY STEED Magical **Atomic** Rocket

Super Balance of Nuclear Solar Will Flower People in Star World **Pulling** Staying Hydroelectric

©2023 King Features Syndicate, Inc. All rights reserved.

Weekly **SUDOKU**

by Linda Thistle




Place a number in the empty boxes in such a way that each row across, each column down and each small 9-box square contains all of the numbers from one to nine.

DIFFICULTY THIS WEEK: ◆

◆ Moderate ◆◆ Challenging ♦ ♦ ♦ HOO BOY!

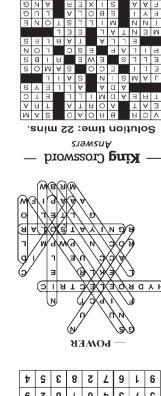
© 2023 King Features Synd., Inc.



Find at least six differences in details between panels.



moved. 5. Wreath is missing. 6. Shovelful of snow is smaller. Differences: 1. Ear flap is moved. 2. Collar is smaller. 3. Tree is smaller. 4. Arm is



Answer **Meekly SUDOKU**

BUY OR SELL Classified Place A Classified Ad Marketplace



101

OGLE

LEGAL NOTICE NOTICE OF PUBLIC

HEARING LEE COUNTY **ZONING BOARD OF APPEALS** LEE COUNTY. **ILLINOIS**

MONDAY, DEC. 18, 2023

To Whom It May Con-

On December 4, 2023,

Steward Creek Solar, ed liability company, with its principal place of business located at 321 E. Main Street, Suite 500 Charlottesville, Virginia 22902, as developer of certain real property located in Alto and Willow Creek Townships, Lee County, Illinois, and more particularly described in Exhibit A. which is attached hereto and incorporated by reference (collectively referred to as the Property), filed a Second Amended Petition for Special Use Permit (the Petition) with the Lee County Planning I and Zoning Office requesting it be granted a special use for the Property, which is zoned Ag-Rw-al/ Agricultw-al District, to allow for the construction and operation of Com-

Notice is hereby given that the Zoning Board of Appeals will conduct a public hearing on the Petition at 6 p.m., on January 4, 2024, in the Judge James E. Bales the third floor of the Lee County Old Courthouse Building, 112 East Second Street, Dixon, Illinois 61021. Please be s://www.you-

mercial Solar Energy

Facilities (CSEF).

tube.com advised that and the through meeting the will Zoom also be Meeting streamed platform. online in The real public time will via Y be able ouTubeto at: http participate by utilizing the Zoom Meeting platform. To join the Zoom Meeting by computer, please vishttps://zoom.us/j/9 I 539239 I 54?pwd=b-G96UjNYR0RPSjRU-RUx2UFJjeWx WOT09 Meeting ID: 915 3923 9154 Password:

The transcripts and minutes of each meeting conducted by the Zoning Board of Appeals will be posted on the Lee County website www.leecountyil.com as they are received. Steward Creek Solar. LLC, is a wholly owned subsidiary of Hexagon Development, LLC. Dated this 4th day of

209840

December, 2023. STEW ARD CREEK SOLAR, LLC, an Illinois limited liability compa-

EHRMANN **GEHL-**BACH BA_DGER & CONSIDINE, LLC By Courtney E. Kenne-

dy Courtney E. Kennedy Ehrmann Gehlbach Badger & Considine, LLC Attorneys for Peti-

tioner 114 E. Everett Street, Suite 300

Dixon, Illinois 61021 (815) 288-4949 kennedy@egbclaw.com

EXHIBIT A

PI N/Parcel # OWNER Legal

Description Property 01-06-28-300-001 ALBERTE HERRMANN TRUST The West Half (W 1/2) of the Southwest Quarter (SW 1/4) of Section Twenty-Eight (28), in Township Thirty-Nine (39) North, Range Two(2) East of the Third Principal Meridi-

an, being situated in the Township of Alto, County of Lee, and State of from the corner of Stew-

ard Rd and McGirr Rd

01-06-35-400-001

COSTIGAN STECKELC/O MARTIN GOODRICH&

of Section 2; thence

South 0 degrees 15

minutes 52 seconds

East, a distance of

843.00 feet on the east

line of said Northeast

88 degrees 04 min-

utes 00 second West,

a distance of 3716.74

feet; thence North 0

degrees 22 minutes 47

seconds West, a dis-

tance of 872.50 feet to

the north line of said

East Half; thence North

88 degrees 32 minutes

20 seconds East, a dis-

tance of 1118.18 feet to

the southwest corner of

said Southeast Quarter

North 1 degree 26 min-

utes 51 seconds West.

a distance of 2644.15

feet on the west line of

said West Half, to the

northwest corner of said

West Half: thence North

88 corner of said West

Half; thence North 88

degrees 42 minutes 02

seconds East, a dis-

tance of 1334.24 feet

on the north line of said

Southeast Quarter, to

the northeast corner of

said West Half; thence

South 1 degree 16 min-

utes 34 seconds East,

a distance of 2639.84

feet on the east line of

said West Half, to the

southeast corner of said

West Half: thence North

88 degrees 30 minutes

53 seconds East, a dis-

tance of 413.13 feet on

the north line of said

Northeast Quarter of

Section 2; thence South

utes 23 seconds East,

a distance of 501.66

feet: thence North 89

degrees 30 minutes 53

seconds East, a dis-

tance of 279.66 feet;

thence North 0 degrees

44 minutes 23 seconds

West, a distance of

501.66 feet to the north

line of said Northeast

Quarter; thence North

88 degrees 30 min-

utes 53 seconds East,

a distance of 580.44

feet on said north line,

to the Point of Begin-

ning, containing 150.62

acres, more or less.

Subject to the rights

of the public to that

portion used, taken or

dedicated for roadway

purposes. The South

80 rods of the East 80

rods of the South Half

(I/2) of Fractional Sec-

tion 7; all in Township

39 North, Range 2 East

of the Third Principal

Meridian, situated in the

County of Lee, in the

0.25 Miles from the in-

tersection of Woodlawn

STECKELC/0 MARTIN

GOODRICH& WAD-

Half of the Southeast

Quarter of Section 35,

Township 39 North,

Range 2 East of the

Third Principal Merid-

ian, part of the North-

east Quarter and part

of the East Half of the

Northwest Quarter of

Section 2, Township 38

North, Range 2 East of

the Third Principal Me-

ridian, all in Lee Coun-

ty, Illinois, described as

follows: Beginning at

the northeast corner of

said Northeast Quarter

of Section 2; thence

South 0 degrees 15

minutes 52 seconds

East, a distance of

843.00 feet on the east

line of said Northeast

Quarter; thence South

COSTIGAN

West

Rd and Herrmann Rd

21-12-02-200-004

DELL INCThe

ANNE

State of Illinois.

aegrees 44

COUNTY

utes 00 second West, WADa distance of 3716.74 **DELL INCThe** feet; thence North 0 West Half of the Southeast degrees 22 minutes 47 Quarter of Section 35, seconds West, a distance of 872.50 feet to Township 39 North, the north line of said Range 2 East of the Third Principal Merid-East Half; thence North ian, part of the North-88 degrees 32 minutes east Quarter and part 20 seconds East, a disof the East Half of the tance of 1118.18 feet to Northwest Quarter of the southwest corner of Section 2, Township 38 said Southeast Quarter North, Range 2 East of the Third Principal Meridian, all in Lee County, Illinois, described as follows: Beginning at the northeast corner of said Northeast Quarter

of Section 35; thence North 1 degree 26 minutes 51 seconds West, a distance of 2644.15 feet on the west line of said West Half, to the northwest corner of said West Half; thence North 88 degrees 42 minutes 02 seconds East, a distance of 1334.24 feet on the north line of said Southeast Quarter, to the northeast corner of said West Half; thence South 1 degree 16 minutes 34 seconds East. a distance of 2639.84 feet on the east line of said West Half, to the southeast corner of said West Half; thence North 88 degrees 30 minutes

53 seconds East, a distance of 413.13 feet on the north line of said Northeast Quarter of Section 2; thence South 0 degrees 44 minutes 23 seconds East, a distance of 501.66 feet: thence North 89 dearees 30 minutes 53 seconds East, a distance of 279.66 feet; thence North O degrees 44 minutes 23 seconds West, a distance of 501.66 feet to the north line of said Northeast Quarter: thence North 88 degrees 30 minutes 53 seconds East, a distance of 580.44 feet on said north line, to the Point of Beginning, containing 150.62 acres, more or less. Subject to the rights of the public to that portion used, taken or dedicated for roadway purposes. The South

State of Illinois. 0.25 Miles from the intersection of Woodlawn Rd and Herrmann Rd

County of Lee, in the

80 rods of the East 80

rods of the South Half

(112) of Fractional Sec-

tion 7; all in Township

i nira Principai

01-06-15-200-007 Robert D. Ame and Patricia Ame as Co- Trustees of the Ame Trust No. 101 dated the 11th

day of June 2003 The West 1247.15 feet, as measured along the North and South lines of the North Half of the Northeast Quarter of Section 15, Township 39 North, Range 2 East of the Third Principal Meridian, all in Alto Township, Lee County, Illinois. 0.25 Miles

from the corner of Lo-

cust Rd and Elva Rd

01-06-15-200-008

PALMER **FAMILY** TRUST NO 1, BARBA-The North Half of the Northeast Quarter of Section 15, Township 39 North, Range 2 East of the Third Principal Meridian, EXCEPT the West 1247.15 feet, as measured along the North and South line thereof and ALSO EXCEPT-ING, that part of said Northeast Quarter, described as follows: Beginning at a point on the East line of said Section that is 268.91 feet South of the Northeast corner thereof; thence continuing Southerly, along the said East line 427.06 feet; thence Westerly, at an angle of 90 degrees 12 minutes, measured counterclockwise from said East line, 510.00 feet; thence Northerly, at an angle of 89 degrees 48 minutes measured counterclockwise from the last described course,

427.06 feet; thence

Easterly, at an angle

of 90 degrees 12 min-

utes, measured coun-

terclockwise from the public road purposes described line. 510.00 feet, to the Point of Beginning, all situated in the County of Lee and State of Illinois. The corner of Locust Rd and Elva Rd

01-06-12-400-006

CARDINE LINDA

The North 1/2 of the

of the Third Principal Meridian, Lee County, Illinois. 0.25 from the corner of County Line Rd and Elva Rd 01-06-12-400-005 CARDINE LINDA The North 1/2 of the Southeast 1/4 of Section 12, Township 39 North, Range 2 East of the Third Prin-

cipal Meridian,

County, Illinois. Miles from the corner of County Line Rd and Elva Rd 01-06-12-400-004 CARDINE LINDA The South 1/2 of the Southeast 1/4 of Section 12, Township 39 North, Range 2 East of the Third Principal Meridian, Lee County, Illinois, THEREFROM the following: Commencing at the Southeast corner 39 North, Range 2 East of the Third Principal Meridian, Lee County,

Illinois, thence West along the South line of said Section 12 a distance of 1050.0 feet for a place of begin-East line of Section 12 a distance of 208 feet: thence Easterly and line of Section 12, a distance of 208 feet; thence Southerly and parallel with the East line of Section 12, a distance of 208 feet; thence West along the South line of Section 12 a distance of 208 feet to 39 North, Range 2 East the place of beginning;

situated in the County

01-06-15-200-009 CARDINE LINDA Part of the South-half of the Northeast Quarter of Section 15, Township 39 North, Range 2 East of the Third Principal Meridian, bounded and described as follows: Commencing at the Southeast corner of the Northeast Quarter of said Section 15; thence North 1 degree 20 minutes 39 seconds West along the East Line of the Northeast Quarter of said Section 15, a distance of 662.33

feet to the Point of Beginning of the hereinafter described parcel of land; thence South 88 degrees 48 minutes 54 seconds West, a distance of 2656.93 feet to the West line of said Northeast Quarter; thence North 1 degree 31 minutes 09 seconds West along said West Line, a distance of 663.03 feet to the Northwest Corner of the South-half of said Northeast Quarter; thence North 88 degrees 50 minutes 26 seconds East along the North Line of said South- half, a distance of 2658.95 feet to the East line of said Northeast Quarter; thence South 1 degree 20 minutes 39 seconds East along said East line, a distance of 661.83 feet to the Point of Beginning, containing 40.419 acres, more or less, subject to and subject to all easements, codes and/or ordinances of record, if any, all situated in the Township

of Alto, the County of

that land being used for

Illinois.

North line of said North-

west Quarter, 992.43

of

State

0.25 Miles from the corner of Locust Rd and 01-06-29-400-006

DAVIDL HERRMANN&

MANN LIVING TRUST

The East Half (E 1/2) of

the Southeast Quar-

ter (SE 1/4) of Section

HERR-

BRENDAS

OGLE

Twenty-Nine (29) in tion 12, Township 39 Township Thirty- Nine North, Range 2 East (39) North Range Two{2) East of the Third Principal Meridian, being situated in the Township of Alto, County of Lee, and State of Illinois; EXCEPTING THEREFROM the following described tract of land, to-wit Part of the East- half of the Southeast Quarter of Section 29, Township 39 North, Range 2 East of the Third Principal Meridian, bounded and described as follows: Commencing at the Southeast corner of said Section 29; thence South 89 degrees 19 minutes 59 seconds West along the South Line of said Section 29, a distance of 1315.69 feet to the Southwest Corner of the Easthalf of said Southeast Quarter; thence North O degrees 18 minutes 04 seconds West along the West Line of the East-half of said Southeast Quarter, a distance of 1063.30 feet: thence North 89 degrees 33 minutes 22 seconds East, a distance of 35.21 feet Easterly of, as measured perpendicular to the Centerline of a public road designated Steward Road {F.A.S. Route 180. County Highway No. 8) said point being the Point of Beginning of the hereinafter described tract of land: thence North O degrees 26 minutes 38 seconds West parallel with the Centerline and along the Easterly of 313.1 feet; thence Right-of-Way Line of said Steward Road, a distance of 366.70 measured clockwise reet; thence North 89 degrees 33 minutes 22 Meridian, situated in the of Lee and the State of Illinois. The corner seconds East perpenof County Line Rd and dicular to said Centerline, a distance of 316.70 feet; thence South O degrees minutes seconds East parallel with said Centerline, a distance of 366.70 feet; thence South 89 degrees 33 min-

> 01-06-01-100-001 ERICKSON JOHN B &LESSLIE The Northerly 80 acres of the following described property: The North 1/2 of the Northwest 1/4 of Section 1, Township Number 39 North, Range Number 2 East of the Third Principal Meridian, in the County of Lee and State of Illinois.

and State of Illinois.

Rd and McGirr Rd

3537 Gurler Rd, Steward, IL 60553 01-06-13-100-006 GRABBE VERN R The North 310 feet of the East 992.43 feet of the North Half (NI/2) of the Northwest Quarter (NWI/4) of Section Thirteen (13) in Township Thirty-Nine (39) North, Range Two (2), East of the Third Principal Meridian, all in Lee County, Illinois. EXCEPTING THEREFROM That part of the Northwest quarter of Section 13, Township 39 North, Range 2 East of the Third Princidistance of 1960.72 feet to the point of beginpal Meridian, described as follows: Commencning, thence continuing South along said East ing at the Northeast Corner of said Northline 650.15 feet, thence west Quarter; thence West 335.0 feet, thence North 650.15 feet, Westerly, along the

clockwise from said North line, 290.0 Feet; Thence Easterly, at an angle of 90°20'41", measured clockwise from the last described course, 479.24 Feet; Thence Northerly, at an angle of 94°25'33", measured clockwise from the last described course, 281.35 Feet to

said North line; Thence

Westerly, along said

North line, 502.87 feet to

the Point of Beginning,

containing 3.22 acres,

all in Alto Township, Lee

COUNTY

Southerly, at an angle

of 88°33'30", measured

Thence

Beginning;

County. Illinois. 0.5 Miles from the corner of County

Line Rd and Elva **VERN** The South Half of the Northwest Quarter and the Northeast Quarter of the Northwest Quarter of Section 12 in Township 38 North, Range 2 East of the Third Principal Meridian, EXCEPTING THEREFROM part of the Northwest Quarter of Section 12, Township 38 North, Range 2 East of the Third Principal Meridian, Lee County, the Illinois, described as follows: Commencing ner of said Section 12; thence Easterly along the North line of said Section 12, a distance of 1682.4 feet for the to a point 40.00 feet place of beginning; thence Southerly at an angle of 90 degrees 50 minutes measured counterclockwise from the Northeast Quarthe last described course, a distance ter of the Northwest of 417.5 feet; thence Quarter of Section 12 90 degrees 50 minutes

the olace of beainnina; ALSO EXCEPTING utes 22 seconds West perpendicular to said THEREFROM that part Centerline, a distance of the Northwest Quarof 316.70 feet to the ter of Section 12, Town-Point of Beginning, all ship 38 North, Range 2 situated in the Township East of the Third Princiof Alto, County of Lee, pal Meridian, described as follows: Commenc-The corner of Steward ing at the Northwest corner of said Section; thence Easterly along the North line of said Section, 1995.5 feet for a point of beginning; thence Southerly at an angle of 90 degrees 50 minutes, measured counterclockwise from the last described course, 417.5 feet; thence Easterly at an angle of 90 degrees clockwise from the last described course, 208.73 feet; thence 89 degrees 10 minutes, measured clockwise course, 417.5 feet to North line 208.73 feet to the point of beginning; ALSO, the South Half of

Half of the Southeast Quarter of Section 12, EXCEPT the tract described as commencing at the Southeast corner of the Southeast Quarter of said Section 12, thence North along the East line of said Section 12 a distance of 1518.03 feet to the point of beginning, thence continuing North along said East line 1089.00 thence West 200.00 feet, thence South 1089.00 feet, thence East 200.00 feet to the point of beginning; all in Township 38 North, Range 2 East of the Third Principal Meridian, all in Willow Creek Township, Lee County, Illinois. 0.25 Miles from the corner of County Line

OGLE

ning; ALSO, the North measured

Rd and Willow Creek 01-06-13-100-003

GRABBE VERN R The North Half (NI/2) of the Northwest Quarter (NWI/4) of Section Thirteen (13) in Township Thirty- nine (39) North, Range two (2) East of the Third Principal Meridian, except the North 310 feet of the East 992.43 feet of the North half of

Northwest Quarter of Section 13 in Township 39 North, Range 2 East of the Third Principal Meridian, all in Lee County, Illinois.

The corner of Woodlawn Rd and Elva Rd

21-12-12-100-005 GRABBE VERN R The South Half of the Northwest Quarter and

in Township 38 North, Range 2 East of the Third Principal Memeasured clockwise EXCEPTING from the last described course, parallel with THEREFROM part of the North line of said the Northwest Quarter Section 12, a distance of Section 12, Township 38 North, Range 2 East Northerly at an angle of of the Third Principal 89 degrees 10 minutes Meridian, Lee County, Illinois, described as from the last described Commencing course, a distance of at the Northwest corner of said Section 12: 417.5 feet to the North line of said Section 12: thence Easterly along thence Westerly at an the North line of said angle of 90 degrees Section 12, a distance 50 minutes measured of 1682.4 feet for the clockwise from the place of beginning; last described course, thence Southerly at an along the North line of angle of 90 degrees 50 minutes measured said Section 12, a discounterclockwise from tance of 313.1 feet to the last described course, a distance

of 417.5 feet; thence Easterly at an angle of 90 degrees 50 minutes measured clockwise from the last described course, parallel with the North line of said Section 12, a distance of 313.1 feet; thence Northerly at an angle of 89 degrees 10 minutes clockwise measured from the last described course, a distance of 417.5 feet to the North line of said Section 12; thence Westerly at an angle of 90 degrees 50 minutes measured clockwise from the last described course,

50 minutes, measured along the North line of said Section 12, a distance of 313.1 feet to the place of beginning; Northerly, at an angle of ALSO EXCEPTING THEREFROM that part of the Northwest Quarfrom the last described ter of Section 12, Township 38 North, Range 2 said North line; thence East of the Third Princi-Westerly along said pal Meridian, described as follows: Commencing at the Northwest corner of said Section; thence Easterly along the Northeast Quarter of Section 12, EXCEPT the North line of said the tract described Section, 1995.5 feet for as commencing at the a point of beginning; Northeast corner of the thence Southerly at an angle of 90 degrees Northeast Quarter of said Section 12, thence 50 minutes, measured South along the East counterclockwise from line of said Section 12 a the last described

thence East 335.0 feet

to the point of begin-

course, 417.5 feet to said North line; thence Westerly along said North line 208.73 feet to the point of beginning: ALSO, the South Half of the Northeast Quarter of Section 12, EXCEPT the tract described as commencing of the Northeast Quarter of said Section 12. thence South along the East line of said Section 12 a distance of 1960.72 feet to the point of beginning, thence continuing South along said East line 650.15 feet, thence West 335.0 feet, thence North 650.15 feet, thence East 335.0 feet to the point of beginning; the Southeast Quarter of Section 12, EXCEPT tract described as commencing at the Southeast Quarter of said Section 12, thence North along the East line of said Section 12 feet to the point of beginning, thence continuing North along said East line 1089.00 feet,

from the last described

an, all in Willow Creek Township, Lee County, 0.25 Miles from the intersection of Woodlawn Rd and Lee

feet, thence South

1089.00 feet, thence

East 200.00 feet to the

point of beginning; all

in Township 38 North,

Range 2 East of the

Third Principal Meridi-

South Half of the Northwest Quarter and the North-Northwest Quarter of Section 12 in Township 38 North, Range 2 East Meridian, EXCEPTING THEREFROM part of the Northwest Quarter of Section 12, Township 38 North, Range 2 East or the Third Principal Meridian, Lee County, Illinois, described as Commencing follows: at the Northwest corner of said Section 12; thence Easterly along the North line of said Section 12, a distance of 1682.4 feet for the place of beginning; thence Southerly at an angle of 90 degrees 50 minutes measured counterclockwise from the last described course, a distance of 417.5 feet; thence Easterly at an angle of 90 degrees 50 minutes measured clockwise from the last described course, parallel with the North line of said Section 12, a distance of 313.1 feet; thence Northerly at an angle of 89 degrees 10 minutes measured clockwise

from the last described course, a distance of 417.5 feet to the North line of said Section 12: thence Westerly at an angle of 90 degrees 50 minutes measured clockwise from the last described course, along the North line of said Section 12, a distance of 313.1 feet to the place of beginning; EXCEPTING ALSO THEREFROM that part of the Northwest Quarter of Section 12, Township 38 North, Range 2 East of the Third Principal Meridian, described as follows: Commencing at the Northwest corner of said Section: thence Easterly along the North line of said Section, 1995.5 feet for a point of beginning; thence Southerly at an angle of 90 degrees course, 417.5 feet; 50 minutes, measured thence Easterly at an counterclockwise from angle of 90 degrees the last described course, 417.5 feet; 50 minutes, measured thence Easterly at an clockwise from the last described course, angle of 90 degrees 208.73 feet; thence 50 minutes, measured Northerly, at an angle of clockwise from the last 89 degrees 10 minutes, described course.

LEGAL NOTICE

Northerly, at an angle of and a new right of way line for the same which 89 degrees 10 minutes. is easterly of, 40 feet measured clockwise from the last described perpendicularly distant from and parallel to the said North line; thence survey line for said Highway No. 8 begin-Westerly along said North line 208.73 feet to ning at a point in an exthe point of beginning; isting fence line which, ALSO, the South Half of if produced, will interthe Northeast Quarter sect the survey line for said Highway No. 8 at of Section 12, EXCEPT the tract described station 52+99 and exas commencing at the tends southerly to an Northeast corner of the Northeast Quarter of which, if produced, will said Section 12, thence intersect the said survev line at station South along the East 69+00; ALSO EXCEPTline of said Section 12 a distance of 1960.72 feet ING THEREFROM: A to the point of beginparcel of land in the ning, thence continuing South Half of the North-South along said East line 650.15 feet, thence West 335.0 feet, thence North 650.15 feet, thence East 335.0 feet to the point of beginning; ALSO, the North Half of the Southeast Quarter of Section 12, EXCEPT the tract described as commencing at the Southeast corner of the Southeast Quarter of said Section 12, thence North along the East line of said Section 12 a distance of 1518.03 feet to the point of beginning, thence continuing North along said East line 1089.00 thence 200.00 feet. South 1089.00 feet, thence East 200.00 feet to the point of beginning; all in Township 38 North, Range 2 East of the Third Principal Meridian, all in Willow Creek Township, Lee County, Illinois. 0.25 Miles from the corner of County Line Rd and Lee Rd 21-12-05-200-002 MARGA-

FAMILY LP.

PART OF THE NWI/4

NEI/4; PART OF THE

NEI/4 NEI/4; S1/2 NEI/4; NI/2 SEI/4 OF SECTION 5. TOWN-SHIP 38 NORTH, 2 EAST, LEE COUNTY, ILLINOIS 0.15 from the corner of Herrmann Rd and German

21-12-05-400-001 MARGA-**HAMILTON** RETR. FAMILY LP. PART OF THE NWI/4

NEI/4 NEI/4; SI/2 NEI/4; NI/2 SEI/4 OF SEC-TION 5. TOWNSHIP 38 NORTH, 2 EAST, CEPTING COUNTY, Miles 0.5 from the corner of Herrmann Rd and German

NEI/4; PART OF THE

HENDRICKSON

01-06-33-100-002

TRUSTNO101 DOUG-South LASD The Half of the Northwest Quarter of Section 33, and the Southeast Quarter of the Northeast Quarter of Section 32, and the Northeast Quarter of the Southeast Quarter of said

Section 32, and a part of the Southwest Quarter of the Northeast Quarter of said Section 32, and a part of the Northwest Quarter of the Southeast Quarter of said Section 32, de-

scribed as follows, towit Commencing at the Southwest corner of the Northeast Quarter of the Southeast Quarter of said Section 32; and running West 2 chains and 35 links to the center of the public road; thence North 1.75 degrees East 40 chains, along the center of said road, to a stake; thence East 1 chain and 13 links to the Northwest corner of the Southeast Quarter of the Northeast Quarter of said Section 32; and thence South to the place of beginning, all being in Township 39 North. Range 2 East of the Third Principal. Meridian, situated in the County of Lee in the

State of Illinois; EX-

FROM: A strip of land in

the Southwest Quarter

of the Northeast Quar-

ter and in the Northwest Quarter of the South-

east Quarter, all in Sec-

tion 32, Township 39

North, Range 2 East of

the Third Principal. Me-

ridian, Lee County, Illi-

nois, lying between the

survey line of a public

designated

THERE-

CEPTING

highway

west Quarter of section 33, Township 39 North, Range 2 East of the Third Principal Meridian, in Lee County, Illinois, bounded and described as follows, to-wit Commencing at the Southwest corner of said Northwest Quarter; thence Easterly along the South line of said Northwest Quarter a distance of 2497.0 feet for a point of beginning; thence Northerly along a line forming an angle with the last described course of 90 degrees 09 minutes 22 seconds. measured clockwise, a distance of 664.94 feet to a point: thence Northerly along a line forming an angle with the last described course of 180 degrees 20 minutes 56 seconds, measured counterclockwise, a distance of 664.46 feet to a point on the North line of the South Half of said Northwest Quarter; thence Easterly along said North line a distance of 160. 58 feet to a point on corner of the Northeast Quarter of HAMILTON the Southeast Quarter of said Section 32; and running West 2 chains and 35 links to the center of the public road; thence North 1.75 degrees East 40 chains. along the center of said road, to a stake; thence East 1 chain and 13 links to the Northwest corner of the Southeast Quarter of the Northeast Quarter of said Section 32: and thence South to the place of beginning, all being in Township 39 North, Range 2 East of the Third Principal. Meridian, situated in the County of Lee in the State of Illinois; EX-THERE-FROM: A strip of land in the Southwest Quarter of the Northeast Quarter and in the Northwest Quarter of the Southeast Quarter, all in Section 32, Township 39 North, Range 2 East of the Third Principal. Meridian, Lee County, Illinois, lying between the survey line of a public highway designated County Highway No. 8 and a new right of way line for the same which is easterly of, 40 feet perpendicularly distant from and parallel to the survey line for said Highway No. 8 beginning at a point in an existing fence line which, if produced, will intersect the survey line for said Highway No. 8 at station 52+99 and extends southerly to an existing fence line which, if produced, will intersect the said survey line at station 69+00; ALSO EXCEPT-ING THEREFROM: A parcel of land in the South Half of the Northwest Quarter of section 33. Township 39 North, Range 2 East of the Third Principal Meridian, in Lee County, Illinois, bounded and described as follows, to-wit Commencing at the Southwest corner of said Northwest Quarter; thence Easterly along the South line of said Northwest Quarter a distance of 2497.0 feet for a point of beginning; thence Northerly along a line forming an angle with the last described course of 90 degrees 09 minutes 22 seconds, measured clockwise, a distance of 664.94 feet to a point; thence Northerly along a line forming an angle with the last described course of 180 degrees 20 minutes 56 seconds, measured counterclockwise, a distance of 664.46 feet to a point on the North line

Northwest Quarter; ard thence Easterly along said North line a distance of 160. 58 feet to 01-06-32-400-006 a point on the East line of said Northwest Quarter: thence Southerly along the East line of

said Northwest the East Quarter; thence Southerly along the East line of said Northwest Quarter a distance of 1329.32 feet to a point on said South line of said Northwest Quarter; thence Westerly a distance of 163,03 feet to the point of beginning, containing 4.907 acres, more or less, all situated in the County of Lee and the State of Illinois; ALSO Part of the South Half of the Southeast Quarter of Section 32, Township 39 North, Range 2 East of the Third Principal Meridian, bounded and described as follows: Commencing at the Southwest corner of said South Half of the Southeast Quarter of Section 32; thence North 0 degrees 00 minutes 44 seconds East along the West line of said South Half 2.28 feet to a point on the center line of County Highway Number 8, commonly known as Steward Road, said point being the point of beginning of the hereinafter described tract of land thence continuing along said West line North O degrees 00 minutes 44 seconds East 1324.01 feet to the Northwest corner of said South Half; thence North 89 degrees 50 minutes 09 seconds East along the North line of said South Half 1176.92 feet to the center line of County Highway Number 8; thence Southerly along said center line curving to the left, an arc distance of 451.33 feet, said curve having a radius of 34,377.41 feet; the chord having a bearing of South O degrees 14 minutes 34 seconds

chord having

Lee and State of Illinois:

EXCEPTING THERE-

FROM the following:

Part of the South Half of

the Southeast Quarter

of Section 32. Township

39 North, Range 2 East

of the Third Principal

Meridian, bounded and

described as follows:

Commencing at the

Southwest corner of

said South Half of the

Southeast Quarter of

Section 32; thence

North O degrees 00

minutes 44 seconds

East along the West line

of said South Half 2.28

feet to a point on the

center line of County

Highway Number 8,

commonly known as

Steward Road, said

point boing the point of

beginning of the herein-

after described tract of

land thence continuing

along said West line

North O degrees 00

minutes 44 seconds

East 1324.01 feet to the

Northwest corner of

said South Half: thence

Easterly along the North

line of said South Half,

20.69 feet; thence

Southerly to a point on

the center line of Coun-

ty Highway Number 8,

27.35 feet Easterly of

the point of beginning;

thence Westerly along

said center line 27.35

feet to the point of be-

ginning, containing 0.73

acres, more or less, all

situated in the County

of Lee and State of Illi-

0.25

Miles

and McGirr Rd HENDRICKSON LASD The South Half of the Northwest Quarter of Section 33, Quarter of the Northeast Quarter of Section 32. and the Northeast Quarter of the Southeast Quarter of said Section 32, and a part of the Southwest Quarter of the Northeast Quarter of said Section 32, and a part of the Northwest Quarter of the Southeast Quarter of said Section 32, described as follows, the Southwest corner of the Northeast Quarter of the Southeast Quarter of said Section 32; and running West 2 chains and 35 links to the center of the public road; thence North 1.75 degrees East 40 chains, along the center of said road, to a stake: thence East 1 chain and 13 links to the Northwest corner of the Southeast Quarter of the Northeast Quarter of said Section 32; and thence South to the place of beginning, all being in Township 39 North, Range 2 East of the Third Principal. Meridian, situated in the County of Lee in **EXCEPTING THERE-**FROM: A strip of land in the Southwest Quarter of the Northeast Quarwest Quarter of the Southeast Quarter, all in Section 32, Township 39 North, Range 2 East of the Third Principal. Meridian, Lee County, Illinois, lying between the survey line of a public highway designated County Highway No. 8 and a new right of way line for the same which is easterly of, 40 feet perpendicularly distant from and parallel to the survey line for said Highway No. 8 begin-West and a distance of ning at a point in an ex-451.24 feet; thence isting fence line which, if continuing along said produced, will intersect center line South 0 dethe survey line for said grees 08 minutes 00 Highway No. 8 at staseconds East 109.22 tion 52+99 and extends feet; thence continuing southerly to an existalong said centerline ing fence line which, if curving to the right, an produced, will intersect arc distance of 1199.56 the said survey line at station 69+00; ALSO feet, said curve having a radius of 763.94 feet, EXCEPTING THERE-FROM: A parcel of land bearing of South 44 dein the South Half of the grees 51 minutes 00 Northwest Quarter of seconds West and a section 33, Township 39 North, Range 2 East of distance of 1080.07 feet; thence continuing the Third Principal Mealong said center line ridian, in Lee County, South 89 degrees 50 Illinois, bounded and described as follows. minutes 00 seconds West, 413.8 feet to the to-wit Commencing at the Southwest corner of point of beginning, containing 32.87 acres, said Northwest Quarter; more or less, subject to thence Easterly along that land being used for the South line of said public road purposes, Northwest Quarter a distance of 2497.0 feet all situated in the Township of Alto. County of for a point of beginning;

thence Northerly along

a line forming an angle

with the last described

course of 90 degrees

09 minutes 22 seconds,

measured clockwise, a

distance of 664.94 feet

to a point; thence North-

erly along a line forming

an angle with the last

described course of 180

degrees 20 minutes 56

distance of 664.46 feet

to a point on the North

line of the South Half of

said Northwest Quarter;

thence Easterly along

said North line a dis-

tance of 160, 58 feet to

a point on the East line

of said Northwest Quar-

ter; thence Southerly

along the East line of

said Northwest Quarter

a distance of 1329.32

feet to a point on said

South line of said North-

west Quarter; thence

Westerly a distance of

163,03 feet to the point

of beginning, containing

4.907 acres, more or

less, all situated in the

County of Lee and the

State of Illinois; ALSO

Part of the South Half of

the Southeast Quarter

of Section 32, Town-

ship 39 North, Range 2

East of the Third Princi-

pal Meridian, bounded

and described as fol-

lows: Commencing at

the Southwest corner

of said South Half of

the Southeast Quarter

of Section 32; thence

North 0 degrees 00

counterclockwise,

minutes 44 seconds Quarter of the Northeast East along the West Quarter of said Section line of said South Half 2.28 feet to a point on the place of beginning, the center line of County Highway Number 8, commonly known as Steward Road, said point being the point of beginning of the hereinafter described tract of land thence continuing along said West line North O degrees 00 minutes 44 seconds East 1324.01 feet to the Northwest corner of said South Half: thence North 89 degrees 50 minutes 09 seconds East along the North line of said South Half 1176.92 feet to the center line of County Highway Number 8; thence Southerly along said center line curving to the left, an arc distance of 451.33 feet, said curve having a radius of 34,377.41 feet; the chord having a bearing of South O degrees 14 minutes 34 seconds West and a distance of 451.24 feet; thence continuing along said center line South O degrees 08 minutes 00 seconds East 109.22 feet; thence continuing along said centerline curving to the right, an arc distance of 1199.56 feet, said curve having a radius of 763.94 feet, the chord having a bearing of South 44 degrees 51 minutes 00 seconds West and a distance of 1080.07 feet; thence continuing along said center line South 89 degrees 50 minutes 00 seconds West, 413.8 feet to the point of beginning, containing 32.87 acres, more or less, subject to that land being used for public road purposes, all situated in the Township of Alto, County of Lee and State of Illinois; EXCEPTING THERE-FROM the following: Part of the South Half of the Southeast Quarter of Section 32, Township 39 North, Range 2 East of the Third Principal Meridian, bounded and described as follows: Commencing at the Southwest corner of said South Half of the Southeast Quarter of Section 32: thence North 0 degrees 00 minutes 44 seconds East along the West line of said South Half 2.28 feet to a point on the center line of Coun- to a point on the East ty Highway Number 8, line of said Northwest commoniy known as Steward Road, said point being the point of beginning of the hereinafter described tract of land thence continuing along said West line North O degrees 00 minutes 44 seconds East 1324.01 feet to the Northwest corner of said South Half: thence the Easterly along North line of said South Half, 20.69 feet; thence Southerly to a point on the center line of Countv Highway Number 8. 27.35 feet Easterly of the point of beginning; thence Westerly along said center line 27.35 feet to the point of beginning, containing 0.73 acres, more or less, all situated in the County of Lee and State of Illinois. The corner of German Rd and Herrmann Rd 01-06-32-400-002 HENDRICKSON TRUSTNO101 DOUG-LASD The

Half of the Northwest Quarter of Section 33, and the Southeast Quarter of the Northeast Quarter of Section 32, and the Northeast Quarter of the Southeast Quarter of said Section 32, and a part of the Southwest Quarter of the Northeast Quarter of said Section 32, and a part of the Northwest Quarter of the Southeast Quarter of said Section 32, described as follows, towit: Commencing at the Southwest corner of the Northeast Quarter of the Southeast Quarter

of said Section 32; and

running West 2 chains

and 35 links to the cen-

ter of the public road;

thence North 1.75 de-

grees East 40 chains,

along the center of said

road, to a stake; thence

East 1 chain and 13

links to the Northwest

corner of the Southeast

curving to the right, an all being in Township arc distance of 1199.56 39 North, Range 2 East feet, said curve havof the Third Principal. ing a radius of 763.94 feet, the chord having Meridian, situated in the County of Lee in a bearing of South 44 the State of Illinois; degrees 51minutes 00 **EXCEPTING THERE-**FROM: A strip of land in distance of 1080.07 the Southwest Quarter feet: thence continuina alona said center line of the Northeast Quarter and in the North-South 89 degrees 50 minutes 00 seconds West, 413.8 feet to Southeast Quarter, all in Section 32, Township the point of beginning, 39 North, Range 2 East containing 32.87 acres, of the Third Principal. more or less, subject to Meridian, Lee County, that land being used for Illinois, lying between public road purposes, the survey line of a puball situated in the Townlic highway designated ship of Alto, County of County Highway No. 8 Lee and State of Illinois; EXCEPTING THEREand a new right of way line for the same which FROM the following: Part of the South Half is easterly of, 40 feet perpendicularly distant of the Southeast Quarfrom and parallel to ter of Section 32, Township 39 North, Range 2 the survey line for said Highway No. 8 begin-East of the Third Prinning at a point in an excipal Meridian, bounded and described as folisting fence line which, if produced, will intersect lows: Commencing at the survey line for said the Southwest corner Highway No. 8 at staof said South Half of the tion 52+99 and extends Southeast ter of Section 32; southerly to an existing fence line which, if thence produced, will intersect degrees 00 minutes 44 the said survey line at seconds East along the station 69+00; ALSO West line of said South **EXCEPTING THERE-**Half 2.28 feet to a point FROM: A parcel of land on the center line of in the South Half of the County Highway Num-Northwest Quarter of ber 8, commonly known section 33, Township 39 as Steward Road, said North, Range 2 East of point being the point of the Third Principal Mebeginning of the hereridian, in Lee County, inafter described tract Illinois, bounded and of land thence continuing along said West described as follows. to-wit: Commencing at line North 0 degrees the Southwest corner of 00 minutes 44 seconds said Northwest Quarter; East 1324.01 feet to the thence Easterly along Northwest corner of the South line of said said South Half: thence Northwest Quarter a Easterly along the distance of 2497.0 feet North line of said South for a point of begin-Half, 20.69 feet; thence ning; thence Northerly Southerly to a point on along a line forming the center line of Counan angle with the last ty Highway Number 8, described course of 90 27.35 feet Easterly of degrees 09 minutes the point of beginning; 22 seconds, measured thence Westerly along clockwise, a distance said center line 27.35 of 664.94 feet to a feet to the point of bepoint; thence Northerly ginning, containing 0.73 along a line forming an acres, more or less, all angle with the last desituated in the County of Lee and State of IIscribed course of 180 linois. 1550 Stew-ard Rd, Steward, degrees 20 minutes 56 seconds, measured counterclockwise. IL 60553 distance of 664.46 feet 01-06-32-200-004 to a point on the North line of the South Half of said Northwest Quarter; TRUSTNOIOI DOUGthence Easterly along The said North line a distance of 160. 58 feet Quarter of Section 33. east Quarter of Section Quarter; thence South-32, and the Northeast Quarter of the Southeast Quarter of said

32; and thence South to

erly along the East line of said Northwest Quarter a distance of 1329.32 feet to a point Section 32, and a part on said South line of of the Southwest Quarsaid Northwest Quarter; ter of the Northeast thence Westerly a dis-Quarter of said Section tance of 163.03 feet to 32, and a part of the Northwest Quarter of the point of beginning, containing 4.907 acres, the Southeast Quarmore or less, all situatter of said Section 32, ed in the County of Lee described as follows. and the State of Illinois; to-wit Commencing at L S the Southwest corner Part of the South Half of of the Northeast Quarthe Southeast Quarter ter of the Southeast of Section 32. Town-Quarter of said Section ship 39 North, Range 2 32: and running West 2 chains and 35 links to East of the Third Princithe center of the pubpal Meridian, bounded lic road; thence North and described as fol-1.75 degrees East 40 lows: Commencing at the Southwest corner chains, along the cenof said South Half of ter of said road, to a the Southeast Quarter stake; thence East 1 of Section 32; thence chain and 13 links to North 0 degrees 00 the Northwest corner of minutes 44 seconds the Southeast Quarter East along the West of the Northeast Quarline of said South Half ter of said Section 32; 2.28 feet to a point on and thence South to the center line of Counthe place of beginning, ty Highway Number 8, all being in Township 39 North, Range 2 East commonly known as Steward Road, said of the Third Principal. Meridian, situated in point being the point of beginning of the the County of Lee in hereinafter described the State of Illinois; tract of land thence EXCEPTING THEREcontinuing along said FROM: A strip of land in West line North O dethe Southwest Quarter arees 00 minutes 44 of the Northeast Quarseconds East 1324.01 ter and in the Northfeet to the Northwest west Quarter of the corner of said South Southeast Quarter, all Half; thence North 89 in Section 32, Township degrees 50 minutes 39 North, Range 2 East 09 seconds East along of the Third Principal. the North line of said Meridian, Lee County, South Half 1176.92 Illinois, lying between feet to the center line of the survey line of a public highway designated County Highway Number 8; thence Southerly County Highway No. 8 and a new right of way along said center line curving to the left, an line for the same which arc distance of 451.33 is easterly of, 40 feet feet, said curve having perpendicularly distant a radius of 34,377.41 from and parallel to feet; the chord having the survey line for said a bearing of South O Highway No. 8 begin-

degrees 14 minutes 34

seconds West and a

distance of 451.24 feet;

thence continuing along

said center line South 0

degrees 08 minutes 00

ning at a point in an ex-

isting fence line which, if

produced, will intersect

the survey line for said

Highway No. 8 at sta-

tion 52+99 and extends

seconds East 109.22 feet; thence continuing along said centerline Quar-North

feet, the chord having a bearing of South 44 degrees 51minutes 00 seconds West and a distance of 1080.07 feet; thence continuing along said center line South 89 degrees 50 minutes 00 seconds

West, 413.8 feet to the point of beginning,

containing 32.87 acres,

more or less, subject to

that land being used for

public road purposes,

all situated in the Town-

ship of Alto, County of

Lee and State of Illinois:

EXCEPTING THERE-

FROM the following:

Part of the South Half of

the Southeast Quarter

of Section 32, Town-

ship 39 North, Range 2

East of the Third Princi-

pal Meridian, bounded

and described as fol-

lows: Commencing at

the Southwest corner

of said South Half of

the Southeast Quarter

of Section 32; thence

North 0 degrees 00

southerly to an existing fence line which, if produced, will intersect the said survey line at station 69+00; ALSO **EXCEPTING THERE-**FROM: A parcel of land in the South Half of the Northwest Quarter of section 33, Township 39 North, Range 2 East of the Third Principal Meridian, in Lee County, Illinois, bounded and described as follows, to-wit: Commencing at the Southwest corner of said Northwest Quarter: thence Easterly along the South line of said Northwest Quarter a distance of 2497.0 feet for a point of beginning; thence Northerly along a line forming an angle with the last described course of 90 degrees 09 minutes 22 seconds. measured clockwise, a distance of 664.94 feet to a point; thence Northerly along a line forming an angle with the last described course of 180 degrees 20 minutes 56 counterclockwise, distance of 664.46 feet to a point on the North line of the South Half of thence Easterly along said North line a distance of 160. 58 feet to a point on the East line of said Northwest Quarter; thence Southerly along the East line of said Northwest Quarter a distance of 1329.32 feet to a point on said South line of said Northwest Quarter; thence Westerly a distance of 163,03 feet to the point of beginning, containing 4.907 acres, more or less, all situated in the County of Lee and the State of Illinois; ALSO the Southeast Quarter of Section 32, Township 39 North, Range 2 East of the Third Principal Meridian, bounded and described as follows: Commencing at the Southwest corner of said South Half of the Southeast Quarter of Section 32; thence North 0 degrees 00 minutes 44 seconds East along the West line of said South Half 2.28 feet to a point on the center line of Coun-HENDRICKSON ty Highway Number 8, Steward Road, said Half of the Northwest point being the point of beginning of the and the Southeast hereinafter described Quarter of the North- tract of land thence continuina along West line North O degrees 00 minutes 44 seconds East 1324.01 feet to the Northwest corner of said South Half; thence North 89 degrees 50 minutes 09 seconds East along the North line of said South Half 1176.92 feet to the center line of County Highway Number 8; thence Southerly along said center line curving to the left, an arc distance of 451.33 feet, said curve having a radius of 34,377,41 feet; the chord having a bearing of South O degrees 14 minutes 34 seconds West and a distance of 451.24 feet; thence continuing along said center line South O degrees 08 minutes 00 seconds East 109.22 feet; thence continuing along said centerline curving to the right, an arc distance of 1199.56 feet, said curve having a radius of 763.94

Rd and Paw PawRd

01-06-27-200-003

RCE REALTY LLC

The North Half of Sec-

LEGAL NOTICE

ty Highway Number 8, commonly known as Steward Road, said point boing the point of beginning of the hereinafter described tract of land thence continuing along said West line North O degrees 00 minutes 44 seconds East 1324.01 feet to the Northwest corner of said South Half: thence Easterly along North line of said South Half, 20.69 feet; thence Southerly to a point on ty Highway Number 8, 27.35 feet Easterly of the point of beginning; thence Westerly along said center line 27.35 feet to the point of beginning, containing 0.73 acres, more or less, all situated in the County linois. 0.25 from the corner of Stew-

line of said South Half

the center line of Coun-

01-06-32-200-002 HOG HAVEN LLC Part of the North-half

ard Rd and McGirr Rd

of the Northeast Quarter of Section 32, Township 39 North, Range 2 East of the Principal Meridian, Lee County, Illinois, bounded and described as follows, to-wit Beginning at the Northeast corner of the Northeast Quarter of said Section 32; thence South 00 degrees 24 minutes 59 seconds East along the East line of said Northeast Quarter, a

distance of 1330.49

feet to the Southeast

corner of the Northhalf of said Northeast Quarter; thence South 89 degrees 25 minutes 38 seconds West along the South line of said North-half: a distance of 1348.58 feet to the Easterly Right-of- Way line of a public road designated Steward Road; thence North 1 degree 20 minutes 46 seconds East along said Right-

of-Way line, a distance

of 756.85 to the beginning of a curve; thence Northerly along said Right-of-Way line, said line being curved to the right, having a radius of 11,424.04 feet, a central angle of 2 degrees 21 minutes 36 seconds, a

and an arc distance of

470.57 feet to the termination of said curve; thence North 3 degrees 42 minutes 22 seconds East along said Rightof-Way line, a-distance of 47.08 feet; thence North 48 degrees 42 minutes 22 seconds East along said Rightof-Way line, a distance of 70.71 feet; thence North 3 degrees 42 minutes 22 seconds East; a distance of 9.11 feet to the North line of said Northeast

Quarter: thence North 89 degrees 19 minutes 59 seconds East along said North line, a distance of 1243.65 feet to the Point of Beginning, all situated in the County of Lee and State of Illinois. The corner of Steward Rd and McGirr Rd

01-06-12-200-001 Rodney and Diane Johnsen Family Trust

dated November 28, 2022, Todd D. Johnsen, Steven J. Johnsen, and Kurtiss Clyde Johnsen, a/k/a KC.Johnsen The North Half of the Northwest Quarter; The

North Half of the South Half of the Northwest Quarter; and the West Half of the Northeast Quarter, all in Section 12, Township 39 North, Range 2 East of the Third Principal Meridian, Lee County, Illinois. 1 9 7 Woodlawn Steward, IL 60553

01-06-12-100-001 Rodney and Diane Johnsen Family Trust dated Novem-

ber 28, 2022, Todd D. Johnsen, Steven J. Johnsen, and Kurtiss Clyde Johnsen, a/k/a KC. Johnsen The North Half of the Northwest Quarter; The

North Half of the South

East along the West Half of the Northeast Quarter, all in Sec-2.28 feet to a point on tion 12, Township 39 North, Range 2 East of the Third Principal Meridian, Lee County, Illinois. 1 9 7 6 Woodlawn Steward, 01-06-12-100-

> Rodney and Diane Johnsen Family Trust dated November 28, 2022, Todd D. Steven J. Johnsen, and Kurtiss Clyde Johnsen, a/k/a KC. Johnsen The North Half of the Northwest Quarter; The North Half of the South Half of the Northwest Quarter; and the West Half of the Northeast tion 12, Township 39 North, Range 2 East of the Third Principal

Meridian, Lee County,

Illinois. 1 9 7 6

Woodlawn Rd, Stew-

ard, IL 60553

01-06-22-200-002 JOHNSON CLAREJ The Southwest Quarter (SWI/4) of the Northeast Quarter (NEI/4) of Section Twenty-Two {22), Township Thirty-Nine (39) North, Range Two (2) East of the Third Principal, Lee County, Illinois. 0.25 Miles from the corner of Perry Rd and

Paw Paw Rd

21-12-15-400-001 JOHNSON CLAREJ The Southeast Quarter (SEI/4) of Section Fifteen (15), in Township Thirty-Eight (38) North, Range Two (2) East of the Third Principal, in Lee County, Illinois. The NW US Route 30 and Locust

21-12-22-200-001 JOHNSON CLAREJ The Northeast Quartion Twenty-Two (22), Township Thirty-Eight (38) North, Range Two (2) East of the Third Principal, in Lee County, Illinois. 3375 US Route

01-06-22-100-002 JOHNSON CLAREJ The South Half (SI/2) of the Northwest Quardegrees 31 minutes 34 ter (NWI/4) of Section the Southwest Quarter in the Township of Alto, seconds East, a chord Twenty-Two (22), Town-North, Range Two (2) East of the Third Principal, Lee County, Illinois; **EXCEPTING HOWEV-**ER, the Right-of-Way of the Chicago and Iowa Railroad the same crosses said premises. 0.25 Miles from the corner of Perry Rd and

> 01-06-22-300-001 JOHNSON CLAREJ The Southwest Quar-(SWI/4) of Section Twenty-Two (22), Township Thirty-Nine (39) North, Range Two (2) East of the Third Principal, Lee County, Illinois; EXCEPTING HOWEVER, the Rightof- Way of the Chicago and Iowa Railroad as the same crosssaid premis-1744Pawes. Paw Rd, Steward, IL 60553

> 01-06-22-400-001 JOHNSON CLAREJ The West Half (WI/2) of the Southeast Quarter (SEI/4) of Section Twenty-Two (22); AND All of the East Half (El/2) of the Southeast Quarter (SEI/4) of Section Twenty-Two {22) lying south of the Right-of-Way of the Chicago and Iowa Railroad; all in Township Thirty-Nine (39) North, Range Two (2) East of the Third Principal, Lee County, Illinois, EXCEPT-ING HOWEVER, the Right-of-Way of the Chicago and Iowa Railroad as the same crosses said premises. TheNW corner of Reynolds Rd and Locust Rd

21-12-16-100-005 MICHAELJ SAUBER DECLARA-TION OF TRUST NO. Part 101 of the North-half of the Northwest Quarter of Half of the Northwest Section 16, Township

38 North, Range 2 East of the Third Principal Meridian, bounded and described as follows: Commencing at the Southwest corner of the North-half of said Northwest Quarter; thence North 00 degree 24 minutes 07 seconds West along the West situated in the Township Line of said North-half, a distance of 400.00 feet to the point of beginning of the hereinafter described tract of

land: thence North 88 degrees 47 minutes 05 seconds East, parallel with the South Line of said North-half, a distance of 327.00 feet; thence South 00 degrees 24 minutes 07 seconds East, parallel with the West Line of said North-half, a distance of 400.00 feet to the South Line of said North-half; thence North 88 degrees 47 minutes 05 seconds East along said South Line, a distance of 2291.56 feet to the Westerly Right-of-Way

Line of a public road

Route 39; thence North

1 degree 00 minutes 42

seconds West along

said Westerly Right-of-

Way Line, a distance of

74.30 feet; thence North 00 degree 05 minutes 36 seconds East along said Westerly Right-of-Way Line, a distance of 1237.57 feet; thence North 00 degrees 19 Minutes 30 seconds West, a distance of 25.00 feet to the North Line of the Northwest Quarter of said Section 16: thence South 88 degrees 39 minutes 53 seconds West along said North Line, a distance of 2628.59 feet to the Northwest corner of said Northwest Quarter; thence South 00 degrees 24 minutes 07 seconds East along

the West Line of said

Northwest Quarter, a

distance of 931.18 feet

to the point of begin-

ning, containing 77.311

acres, more or less, all

situated in the Township

County of Lee and the

State of Illinois. The SE corner of Willow Creek Rd and German

01-06-28-300-004

Part of the East-half of

SAUBER

#102DONNAL

TRUST

of Section 28, Township the County of Lee and of the Third Principal Meridian, bounded and described as follows: Commencing at the Southwest Corner of said Section 28; thence North 89 degrees 50 minutes 42 seconds East along the South Line of the West-half of the Southwest Quarter of Section 28, a distance of 1551.23 feet to the Right-of-Way of

a public highway designated Interstate 39 (U.S. Route 51); thence North O degrees 00 minutes 17 seconds West along said Rightof-Way, a distance of 27.50 feet; thence North 86 degrees 00 minutes 40 seconds East along said Rightof-Way, a distance of

203.61 feet to the Point of Beginning of the hereinafter described parcel of land; thence continuing North 86 degrees 00 minutes 40 seconds East along said Right-of-Way, a distance of 748.03 feet; thence North 3 degrees 09 minutes 35 seconds West along said Right-of-Way, a distance of 415.48 feet; thence North O degrees 21 minutes 49 seconds East along said Right-of- Way, a distance of 1500.13 feet; thence North 3 degrees 15 minutes 47 seconds West along said Right-of-Way, a distance of 654.41 feet to the North Line of the East-half of said Southwest Quarter; thence South 89 degrees 55 minutes 13 seconds West along said North Line, a distance of 1138.45 feet to the

01-06-35-300-006 Northwest Corner of the STANGELAND East-half of said South-ACRESLLC west Quarter; thence The West Half of the South O degrees 26 Southwest Quarter of minutes 07 seconds Section 35, in Town-East along the West ship 39 North, Range Line of the East-half-of 2 East of the

said Southwest Quarter, P.M., in Lee Coun-

at a point at the Southty, Illinois, bounded and described as follows, the corner of corner of Section 35: thence North (assumed bearof the Southwest Fractional Quarter of Section 35, a distance of 335.60 feet; thence South 89 degrees 40 minutes 50 seconds East, parallel with the South line of Section 35. a distance of 559.71 feet; thence South parallel with a West line of the Southwest Fractional Quarter, a distance of 335.60 feet to line; thence North 89 degrees 40 minutes 50 seconds West. along said South line, a distance of 559.71 feet to the point of beginning. Herrmann Rd and Lo-

ty, Illinois, Excepting

Therefrom: Beginning

a distance of 2311.09

feet; thence South 87

degrees 26 minutes 37

seconds East, a dis-

tance of 422.81 feet;

thence South 0 degrees

34 minutes 49 sec-

Point of Beginning, all

of Alto, the County of

0.6 Miles from the

corner of Steward Rd

STANGELAND

The East Half of the

39 North, Range 2 East

of the 3rd P.M., in Lee

County, Illinois. (Except

ty described as follows:

OF PROPERTY DE-

SCRIBED AS: Part of

the Southwest Quarter

hereinafter described

parcel of land; thence

continuing South 88

degrees 32 minutes 21

said South Line, a dis-

tance of 537.78 feet:

thence North 01 degree

to the last described

course, a distance of

405.00 feet; thence

North 88 degrees 32

minutes 21 seconds

East, parallel with the

South Line of said

a distance of 537.78

degree 27 minutes 39

seconds East, perpen-

dicular to the last de-

scribed course, a dis-

tance of 405.00 feet to

the Point of Beginning,

containing 5.000 acres,

more or less, subject

to that land being used

for public road purpos-

es and also subject to

all easements, agree-

ments, county codes

the State of Illinois

and Locust Rd

ACRESLLC

01-06-35-100-001

and/or ordinances of re-

corner of Herrmann Rd

STANGELAND

The West Half of

the Northwest Quar-

ter of Section 35, in

Township 39 North,

Range 2 East of

the 3rd P.M., in Lee

The SE corner ofMcGir-

STANGELAND

The West Half of the

Southwest Quarter of

Section 35. in Town-

ship 39 North, Range

2 East of the 3rd P.M.,

in Lee County, Illinois,

Excepting Therefrom:

Beginning at a point at

the Southwest corner

of Section 35; thence

North (assumed bear-

ing) along the West line

of the Southwest Frac-

tional Quarter of Sec-

tion 35, a distance of

335.60 feet; thence

South 89 degrees 40

minutes 50 seconds

East, parallel with the

South line of Section

35, a distance of 559.71

feet; thence South par-

allel with a West line of

the Southwest Fraction-

al Quarter, a distance of

335.60 feet to a point on

said South line; thence

North 89 degrees 40

minutes 50 seconds

West, along said South

559.71 feet to the point

corner of Herrmann Rd

3rd

of beginning.

rRd and Locust Rd

01-06-35-300-005

ACRESLLC

County, Illinois.

Quarter.

Southwest

and McGirr Rd

ACRESLLC

01-06-35-300-008

cust Rd 39 North, Range 2 East 21-12-01-300-001 STANGELAND of the Third Principal Meridian, bounded and ACRESLLC The West Half of the described as follows: Southwest Quarter of Southeast corner of the Section 1 in Township 38 Southwest Quarter of North, Range 2 East of 3rd P.M., in said Section 35; thence South 88 degrees 32 County, Woodlawn Rd, Lee, IL West along the South Line of said Southwest Quarter, a distance of 324.65 feet to the Point 21-12-02-100-001 STANGELAND of Beginning of the

The West Half of the Northwest Quarter of Section 2 in Township 38 North, Range 2 East of the 3rd P.M., in Lee County, Illinois, Excepting Therefrom a Parcel described as follows: Commencing at the Northeast corner thereof; thence South. along the East line, 1254 feet; thence West 347.82 feet; thence North 1254 feet to the North line; and thence East 347.82 feet to the place of beginning. The South side of the intersection of Herrmann Rd and Locust

21-12-02-400-001 STANGELAND **ACRESLLC** The West Half of the Southeast Quarter ship 38 North, Range 2 East of the 3rd P.M.. in Lee County, Illinois. 0.25 Miles from the corner of Lee Rd and Woodlawn Rd

0.25 Miles from the STANGELAND **ACRESLLC** The West Half of the Northeast Quarter of Section 11, in Township 38 North, Range 2 East of the 3rd P.M., in Lee County, Illinois, Excepting Therefrom a parcel described as follows: The North 510.82 feet of the East 284.46 feet of the said West Half of the Northeast Quarter; And Also Excepting Therefrom a Parcel described as follows: Commencing at the Northeast corner of the Northeast Quarter of said Section 11, thence West along the North line of the said Northeast Quarter, 1642.12 feet to the point of beginning, of the hereinafter described tract; thence South 00 degrees 35 minutes 30 seconds West, 354.36 feet; thence South degrees 59 minutes 56 seconds West 511.11 feet; thence North 00 degrees 25 minutes 05 seconds East 354.36 feet, to the North line of the said Northeast Quarter, thence East on the said North line 512.18 feet, to the point of 0.4 beoinning. Miles from the corner of

Lee Rd and Woodlawn 01-06-33-100-007 XYZFARM LIMITED PARTNERSHIP North Half (NI/2) of the Northwest Quar-0.35 Miles from the ter (NW 1/4) of Section Thirty-three (33) in Township Thirty- nine (39) North, Range Two (2), East of the Third Principal Meridian, in Lee County, Illinois; EXCEPTING THERE-FROM: a parcel of land in the North Half of the Northwest Quarter of Section 33, Township

39 North; Range 2 East

to-wit Beginning at the Northeast Corner of said Northwest Quarter; thence Southerly along the East Line of said Northwest Quarter, a distance of 1329.32 feet to a point on the South Line of the North Half of said Northwest Quarter: thence Westerly along said South Line a distance of 160.58 feet to a point; thence Northerly along a line forming an angle with the last described course of 90 degrees measured counterclockwise, a distance of 1235.54 feet to a point; thence Northwesterly along a line forming an angle with the last described course of 265 degrees 45 minutes 36 seconds measured counterclockwise, a distance of 952.76 feet to a point; thence Northerly along a line forming an angle with the last degrees 50 minutes 38 seconds measured counterclockwise, a distance of 27.50 feet to a

of the Third Principal

Meridian, in Lee Coun-

feet to the Point of Beginning. 0.25 Miles from the corner of Steward Rd and McGirr Rd 01-06-27-100-002

RCE REALTY LLC

distance of 1112.15

The North Half of Section 27, Township 39 North, Range 2 East of the Third Principal Meridian, Lee County, Illinois, excepting that portion thereof lying Westerly and Southerly of the centerline of the public highway running Northerly and Southerly along the West line of cepting that part of the North Half of said Section 27, described as follows: Commencing at the Southeast corner of the Northeast Quarter; thence North O degrees 00 minutes 00 seconds

East (assumed bear-

ing) on the East line of

said Northeast Quarter,

a distance of 698.36

feet to the point of be-

ginning; thence South 90 degrees 00 minutes 00 seconds West, a distance of 480.00 feet: thence North C degrees 00 minutes 00

seconds East, a distance of 518.00 feet; thence North 90 degrees 00 minutes 00 seconds East, a distance of 480.00 feet to the East line of said Quar-Northeast ter; thence South O degrees 00 The SE corner Reynolds Rd and Paw PawRd minutes 00 seconds West, a distance of 518 feet to the point of begin-01-06-27-200-001 RCE REALTY LLC

tion 27, Township 39

North, Range 2 East

of the Third Principal

Meridian, Lee County,

Illinois, excepting that

portion thereof lying

Westerly and Southerly of the centerline of the public highway running Northerly and Southerly along the West line of said Section 27; also excepting that part of the North Half of said Section 27, described as follows: Commencing at the Southeast corner of the Northeast Quarter; thence North 0 degrees 00 minutes 00 seconds East (assumed bearing) on the East line of said Northeast Quarter, a distance of 698.36 feet to the point of beginning; thence South 90 degrees 00 minutes 00 seconds West, a distance of 480.00 feet; thence North 0 degrees 00 minutes 00 seconds East, a distance of 518.00 feet; thence North 90 degrees 00 minutes 00 seconds East, a distance of 480.00 feet to the East line of said Northeast Quarter; thence

South 0 degrees 00

minutes 00 seconds

West, a distance of 518

feet to the point of be-

ginning. The

tion 27, Township 39 North, Range 2 East of the Third Principal Meridian, Lee County, Illinois, excepting that portion thereof lying Westerly and Southerly of the centerline of the public highway running Northerly and Southerly along the West line of said Section 27; also excepting that part of the North Half of said Section 27, described as follows: Commencing at the Northeast Quarter; thence North 0 degrees 00 minutes 00 seconds East (assumed bearing) on the East line of said Northeast Quarter, a distance of 698.36 feet to the point of beginning; thence South 90 degrees 00 minutes 00 seconds West, a distance of 480.00 feet; thence North 0 degrees 00 minutes 00 seconds East, a distance of 518.00 feet; thence North 90 degrees 00 minutes 00 seconds East, a distance of point on the North Line 480.00 feet to the East of the Northwest Quarline of said Northeast ter: thence Easterly Quarter: thence South along said North Line a 0 degrees 00 minutes

ning.

Paw PawRd

HENDRICK-005 SON TRUSTNOIOI DOUGLASD THE SWI/4 SEI/4 OF SECTION TOWNSHIP 39 NORTH, 2 EAST, LEE COUNTY, ILLINOIS 0.18 Miles from the intersection of Herman Rd and Steward Rd 21-12-15-200-048 Catherine H. Muetze, as Trustee of the Cather-

ine H. Muetze Revocable Living Trust pursuant to agreement dated August 4, 1997 PART OF THE NWI/4 NEI/4; PART OF THE SWI/4 NEI/4 OF SEC-TION 15, TOWNSHIP 38 NORTH, 2 EAST, LEE COUNTY, ILLI-NOIS 0.35 from the corner of Willow Creek Rd and Locust 21-12-15-200-033 William R. Muetze, as

Trustee of Muetze Land Trust No. 504 Part of the Northeast Quarter (NEI/4) of Section Fifteen (15), Township Thirty-eight {38} North, Range Two (2) East of the Third (3rd) Principal Meridian, Lee County, Illinois, bounded and described as follows, to wit Commencing at a point on the North line of said Northeast (NEI/4), said point being 903.98 feet East of the Northwest corner of said Northeast Quarter (NEI/4); thence Southerly at an angle of 90

degrees 54 minutes 53 seconds as measured counterclockwise from said North line, a distance of 589.25 feet to the Point of Beginning of the following described tract of land; thence Easterly, at an angle of 90 degrees 53 minutes 22 seconds as measured clockwise minutes 24 seconds from the last described as measured countercourse, a distance of clockwise from the last 759.67 feet; thence described course, a distance of 260.01 feet; Southerly, at an angle of 90 degrees 51 minutes thence Westerly at an 46 seconds as meaangle of 89 degrees sured counterclockwise 30 minutes 36 seconds from the last described as measured countercourse, a distance of clockwise from the last 51.32 feet; thence Eastdescribed course, a diserly, at an angle of 90 tance of 843.48 feet; degrees 53 minutes 17 0.35 Miles from the corseconds as measured ner of Willow Creek Rd clockwise from the last and Locust Rd thence described course, a Northerly at an andistance of 92.54 feet; gle of 90 degrees 53 thence Southerly, at an minutes 22 seconds angle of 90 degrees 30 as measured counminutes 58 seconds terclockwise from the as measured counlast described course, terclockwise from the a distance of 260.03 last described course, feet to the Point of a distance of 209.15 feet; thence Westerly at an angle of 89 degrees 30 minutes 36 seconds as measured counterclockwise from the last described course, a distance of

WilliamR. Muetze, as Trustee of Muetze Land

Creek Rd and Locust 21-12-15-200-037 WilliamR. Muetze, as Part of the Northeast Quarter (NEI/4) of Section Fifteen (15), Township Thirty-eight (38) North, 0.35 Miles from the Trustee of Range Two (2) East of the Third (3rd) Principal Meridian, Lee County, Illinois, as follows, to wit: Commencing at a point on the North line of said Northeast Quarter (NEI/4), said point being 903.98 feet East of the Northwest corner of said Northeast Quarter (NEI/4); thence Southdegrees 54 minutes 53 seconds as measured counterclockwise from said North line, a distance of 1110.81 feet to the Point of Beginning of the following 00 seconds West, a to the point of begin-The SE cormeasured ner of Reynolds Rd and

corner of Reynolds Northerly at an angle of

90 degrees 53 minutes

22 seconds as mea-

sured counterclockwise

from the last described

course, a distance of

261.53 feet to the Point

ing 5.001 acres, more

from the corner of Willow

Miles

or less. 0.35

described tract of land; thence Easterly, at an clockwise from the last described course, a distance of Southerly, at an anale of 90 degrees 29 minutes 24 seconds as measured counterdescribed course, a distance of 260.01 feet: thence Westerly at an angle of 89 degrees as measured counterclockwise from the last described course, a distance of 847.11 feet; angle of 90 degrees 53 minutes 22 seconds as measured counterclockwise from the last distance of 260.03 feet to the Point of Beginning, containing 5.062 acres, more or less. corner of Willow Creek Rd and Locust Rd

21-12-15-200-041 WilliamR. Muetze, as Trustee of MuetzeLand Trust No. 504 Part of the Northeast Quarter (NEI/4) of Sec tion Fifteen (15), Township Thirty-eight (38) North, Range Two (2) East of the Third (3rd) Principal Meridian, Lee County, Illinois, bounded and described as follows, to wit: Commencing at a point on the North line of said Quarter (NEI/4), said point being 903.98 feet East of the Northwest corner of said Northeast Quarter (NEI/4); thence Southerly at an angle of 90 degrees 54 minutes 53 seconds as measured counterclockwise from said North line, a distance of 1630.87 feet to the Point of Beginning of the following described tract of land; thence Easterly, at an angle of 90 degrees 53 minutes 22 seconds as measured clockwise from the last described course, a distance of 845.29 feet; thence Southerly, at an angle of 90 degrees 29

Beginning, containing 5.040 acres, more or 21-12-15-200-044 Trust No. 504

tract of land; thence

Northwest corner of

said Northeast Quarter

(NEI/4); thence South-

LEGAL NOTICE

tion Fifteen {15), Townseconds as measured ship Thirty-eight (38) counterclockwise from North, Range Two (2) said North line, a dis-East of the Third (3rd) tance of 1110.84 feet Principal Meridian, Lee to the Point of Beginning of the following County, Illinois, bounded and described as described tract of land: follows, to wit: Comthence Westerly, at an mencing at a point on the North line of said 06 minutes 38 seconds Northeast as measured coun-Quarter (NEI/4), said point beterclockwise from the ing 837.97 feet East of last described course, the Northwest corner of a distance of 837.97 said Northeast Quarter feet; thence Southerly, (NEI/4); thence Southat an angle of 89 degrees 06 minutes 38 erly at an angle of 90 degrees 54 minutes 53 seconds as measured counterclockwise from last described course, said North line, a disa distance of 260.03 feet; thence Easterly tance of 2150.96 feet to the Point of Beginat an angle of 90 dening of the following grees 53 minutes 22 described tract of land; seconds as measured thence Westerly, at an clockwise from the angle of 89 degrees 06 last described course, minutes 3 8 seconds a distance of 837.97 feet; thence Northerly at an angle of 89 declockwise from the last described course, a grees 06 minutes 38 distance of 837.97 feet; seconds as measured thence Southerly, at an clockwise from the last angle of 89 degrees 06 minutes 38 seconds as distance of 260.03 feet to the Point of Beginmeasured clockwise ning, containing 5,002 from the last described course, a distance of acres, more or less. 260.03 feet; thence corner of Willow Creek Easterly at an angle of 90 degrees 53 min-Rd and Locust Rd utes 22 seconds as measured from the last described

21-12-15-200-040 William R. course, a distance of Muetze,as Trustee of Muetze Land Trust No. 837.97 feet; thence Northerly at an an-503 Part of the gle of 89 degrees 06 Northeast Quarter (NEI/4) of Section Fifminutes 38 as measured clockteen (15), Township Thirty-eight (38) North, wise from the last described course, Range Two (2) East of distance of 260.03 the Third (3rd) Principal feet to the Point of Meridian, Lee County, Illinois, bounded and Beginning, containing 5.002 described as follows, more or less. to wit Commencing at a 0.35 Miles from the point on the North line of corner of Willow Creek said Northeast Quarter Rd and Locust Rd (NEI/4), said point being 837.97 feet East of 21-12-15-200-032 the Northwest corner of WilliamR. Muetze, as said Northeast Quarter Trustee of Muetze Land (NEI/4); thence South-Trust No. 503 erly at an angle of 90 Part of the Northeast degrees 54 minutes 53 Quarter (NEI/4) of Secseconds as measured tion Fifteen (15), Town-0.35 Miles from the ship Thirty-eight (38) corner of Willow Creek North, Range Two (2) Rd and Locust Rd East of the Third (3rd) counterclockwise from Principal Meridian, Lee said North line, a distance of 1630.90 feet County, Illinois, boundto the Point of Begined and described as ning of the following follows, to wit: Commencing at a point on described tract of land: the North line of said thence Westerly, at an Quarter Northeast angle of 89 degrees (NEI/4), said point be-06 minutes 38 seconds ing 837.97 feet East of as measured counthe Northwest corner of terclockwise from the said Northeast Quarter last described course, (NEI/4); thence South- a distance of 837.97 erly at an angle of 90 feet; thence Southerly, degrees 54 minutes 53 at an angle of 89 degrees 06 minutes 38 seconds as measured seconds as measured counterclockwise from said North line, a disclockwise from the tance of 590.78 feet to last described course, the Point of Beginning of a distance of 260.03 feet: thence Easterly the following described tract of land; thence at an angle of 90 de-Westerly, at an angrees 53 minutes 22 gle of 89 degrees seconds as measured clockwise from the last 06 minutes seconds as measured described course, a distance of 837.97 feet: counterclockwise from thence Northerly at an the last described course, a distance of angle of 89 degrees 06 837.97 feet; minutes 38 seconds as 0.35 Miles from the measured clockwise corner of Willow Creek from the last described

last described course, 21-12-15-200-045 William R. Muetze, as a distance of 260.03 Trustee of Muetze Land feet; thence Easterly at an angle of 90 de-Trust No. 503 grees 53 minutes 22 seconds as measured

course, a distance of

260.03 feet to the Point

of Beginning, containing

5.002 acres, more or

Rd and

Locust Rd

thence Southerly, at

an angle of 89 de-

grees 06 minutes 38

seconds as measured

clockwise from the

clockwise from the

last described course.

a distance of 837.97

feet; thence Northerly

at an angle of 89 de-

grees 06 minutes 38

seconds as measured

clockwise from the last

described course, a

distance of 260.03 feet

to the Point of Begin-

ning, containing 5.002

WilliamR. Muetze, as

Trustee of Muetze Land

Part of the Northeast

Quarter (NEI/4) of Sec-

tion Fifteen (15), Town-

ship Thirty-eight (38)

North, Range Two{2)

East of the Third (3rd)

Principal Meridian, Lee

County, Illinois, bound-

ed and described as

follows, to wit Com-

mencing at a point on

the North line of said

(NEI/4), said point be-

ing 837.97 feet East of

the Northwest corner of

said Northeast Quarter

(NEI/4); thence South-

erly at an angle of 90

Quarter

Northeast

acres, more or less.

21-12-15-200-036

Trust No. 503

Part of the Northeast Quarter (NEI/4) of Section Fifteen (15), Township Thirty-eight (38) North, Range Two (2) East of the Third (3rd) Principal Meridian, Lee County, Illinois, bounded and described as follows, to wit: Commencing at a point on the North line of said Northeast Quarter (NEI/4), said point being 903.98 feet East of the Northwest corner of said Northeast Quarter (NEI/4); thence Southerly at an angle of 90 degrees 54 minutes 53 seconds as measured counterclockwise from said North line, a distance of 2150.93 feet to the Point of Beginning of the following described tract of land; thence Easterly, at an angle of 90 degrees 53 minutes 22 seconds as from the last described course, a distance of 841.67 feet; thence

Southerly, at an an-

gle of 90 degrees 29

minutes 24 seconds

as measured counter-

clockwise from the last

distance of 260.01 feet; thence Westerly at an angle of 89 degrees 30 minutes 36 seconds as measured counterclockwise from the last described course. a distance of 839.85 feet; thence Northerly at an angle of 90 degrees 53 minutes 22 seconds as measured counterclockwise from the last tance of 260.03 feet to the Point of Beginning, containing 5.018 acres, more or less. 0.35 Miles from the corner of Willow Creek Rd and Locust Rd 21-12-15-200-William Muetze, as Trustee Part of the Northeast Quarter (NEI/4) of Section Fifteen (15), Township Thirty-eight (38) North, Range Two (2) East of the Third (3rd) Princi-0.35 Miles from the corner of Muetze Land Trust No. 502 Meridian, Lee County, Illinois, bounded and

described as follows,

to wit: Beginning at a

point on the North line of said Northeast Quarter (NEI/4), said point being 418.92 feet East of the Northwest corner of said Northeast Quarter (NEI/4); thence Easterly, along said North line, a distance of 419.05 feet; thence Southerly at an angle of 90 degrees 54 minutes 53 seconds as measured counterclockwise from said North line, a distance of 590.78 feet; thence Westerly, at an angle of 89 degrees 06 minutes 38 seconds as measured counterclockwise from the last described course. a distance of 419.05 feet; thence Northerly, at an angle of 90 degrees 53 minutes 22 seconds as measured counterclockwise from the last dea distance of 590.96 feet to the Point of Becontaining qinninq, 5.684 acres, more or Willow Creek Rd and Locust Rd 21-12-15-200-031 William R. Muetze, as Trustee of Muetze Land Trust No. 502 Part of the Northeast

Quarter (NEI/4) of Section Fifteen (15), Township Thirty-eight (38) North, Range Two (2) East of the Third (3rd) Principal Meridian, Lee County, Illinois, bounded and described as follows, to wit Beginning at a point on the North line of said Northeast Quarter (NEI/4), said point being 1274.03 feet East of the Northwest corner of said Northeast Quarter (NEI/4); thence Easterly along said North line, a distance of 389.89 feet; thence Southerly, at an angle of 90 degrees 53 minutes 17 seconds as measured counterclockwise from the last described course, a distance of 588.91 feet; thence Westerly at an angle of

89 degrees 08 minutes 14 seconds as measured counterclockwise from the last described course, a distance of 389.63 feet; thence Northerly at an angle of 90 degrees 53 minutes 22 seconds as measured counterclockwise from the last described course, a distance of 589.09 feet to the Point of Beginning, containing 5.269 acres, more or less.

0.35 Miles from the Willow corner of Creek Rd and Locust 21-12-15-200-035

William R. Muetze, as Trustee of Muetze Land Trust No. 502

Part of the Northeast Quarter (NEI/4) of Section Fifteen (15), Township Thirty-eight (38) North, Range Two (2) East of the Third (3rd) Principal Meridian, Lee County, Illinois, bounded and described as follows, to wit Commencing at a point on the North line of said Northeast Quarter (NEI/4), said point being 903.98 feet East of the Northwest corner of said Northeast Quarter

0.35 Miles from the cor-

and Locust Rd (NEI/4); thence Southerly at an angle of 90 degrees 54 minutes 53 seconds as measured counterclockwise from said North line, a distance of 850.78 feet to the Point lowing described tract of land; thence Easterly, at an angle of 90 degrees 53 minutes 22 clockwise from the last described course, a distance of 850.73 feet: thence Southerly, at an minutes 24 seconds as measured counterclockwise from the last described course, a thence Westerly at an angle of 89 degrees 30 minutes 36 seconds as measured counterdistance of 848.92 feet: thence Northerly at an angle of 90 degrees as measured counterclockwise from the last described course. a distance of 260.03 ginning, containing 5.072 acres, more or

William R. Muetze, as Trustee of MuetzeLand Trust No. 502 Part of the Northeast Quarter (NEI/4) of Section Fifteen (15), Township Thirty-eight {38} North, Range Two{2) East of the Third (3rd) Principal Meridian, Lee County, Illinois, bounded and described as follows, to wit: Commencing at a point on the North line of said Quarter Northeast (NEI/4), said point being 903.98 feet East of the Northwest corner of said Northeast Quarter {NEI/4); thence Southerly at an angle of 90 degrees 54 minutes 53 counterclockwise from said North line, a distance of 1370.84 feet to the Point of Beginning of the following described tract of land; thence Easterly, at an angle of 90 degrees 53 minutes 22 seconds as clockwise from the last described course, a distance of 847.ll feet; thence Southerly, at an angle of 90 degrees 29 minutes 24 seconds as measured counterclockwise from the last described course, a distance of 260.01 feet; thence Westerly at an angle of 89 degrees 30 minutes

36 seconds as measured counterclockwise from the last described course, a distance of 845.29 feet; thence Northerly at an angle of 90 degrees 53 minutes 22 seconds as measured counterclockwise from the last described course, a distance of 260.03 feet to the Point of Beginning, containing 5.051 acres,

more or less. 0.35 Miles from the corner of Willow Creek Rd and Locust Rd

21-12-15-200-043 William R. Muetze, as Trustee of Muetze Land Trust No. 502 Part of the Northeast

Quarter (NEI/4) of Sec-

Northeast

from the last described

course, a distance of

843.48 feet; thence

Southerly, at an an-

gle of 90 degrees 29

minutes 24 seconds

as measured counter-

tion Fifteen (15), Township Thirty-eight {38} North, Range Two (2) Trust No. 501 East of the Third (3rd) Principal Meridian, Lee County, Illinois. bounded and described as follows, to wit: Commencing at a point on the North line of said Quarter (NEI/4), said point being 903.98 feet East of the Northwest corner of said Northeast Quarter (NEI/4); thence Southerly at an angle of 90 degrees 54 minutes 53 seconds as measured counterclockwise from said North line, a distance of 1890.90 feet to the Point of Beginning of the following described tract of land; thence Easterly, at an angle of 90 degrees 53 minutes 22 seconds as measured clockwise

distance of 260.01 feet; gle of 90 degrees 53 thence Westerly at an 30 minutes 36 seconds clockwise from the last as measured counterclockwise from the last tance of 591.15 feet to described course, a thence Northerly at an more or less. angle of 90 degrees 53 minutes 22 seconds as measured counlast described course. a distance of 260.03 feet to the Point of Beginning, containing from the corner of Willow Creek Rd and Locust William R. Muetze, as Trustee of

clockwise from the last

described course, a

MuetzeLand Trust No. Part of the Quarter (NEI/4) of Section Fifteen {15), Township Thirty-eight (38) North, Range Two (2) East of the Third (3rd) Principal Meridian, Lee County, Illinois, bounded and described as follows, to wit: Commencing at a point on the North line of said Northeast Quarter (NEI/4), said point being 903.98 feet East of the Northwest corner of said Northeast terclockwise from the last described course. Quarter (NEI/4); thence Southerly at an angle of a distance of 589.09 90 degrees 54 minutes feet; thence Westerly 53 seconds as meaat an angle of 89 desured counterclockwise grees 06 minutes 38 seconds as measured from said North line. a distance of 2410.96 counterclockwise from feet; thence Easterly, at the last described an angle of 90 degrees course, a distance of 370.04 feet; thence 53 minutes 22 seconds Northerly at an angle of as measured clockwise from the last described 90 degrees 53 minutes course, a distance of 22 seconds as mea-50.01 feet to the Point of Beginning of the folfrom the last described lowing described tract course, a distance of of land; thence con-589.25 feet to the Point tinuing Easterly on an of Beginning, containextension of the last ing 5.004 acres, more described course, a or less. distance of 789.85 feet: 21-12-15-200-034 thence Southerly, at an WilliamR. Muetze, as angle of 90 degrees Trustee of Muetze Land 29 minutes 24 seconds as measured counter-Part of the Northeast Quarter (NEI/4) of Secclockwise from the last described course, tion Fifteen (15), Town-0.35 Miles from the ship Thirty-eight (38) North, Range Two (2) Creek Rd and Locust East of the Third (3rd) Principal Meridian, Lee

distance of 270.01 feet to a point on the South line of said Northeast mencing at a point on Quarter (NEI/4); thence Westerly along said Northeast South line, at an angle of 89 degrees 30 minutes 36 seconds as measured counterclockwise from the last described course, a distance of 870.98 feet; thence Northerly at an angle of 90 degrees 53 minutes 22 seconds as measured counterclockwise from the last described course, a distance of 204.02 feet; thence Easterly at an angle of 89 degrees 06 minutes 38 seconds as measured clockwise from the last described course, a distance of 83.01 feet; thence Northerly at an angle of 89 dearees 06 minutes 38 seconds as measured clockwise from the last described course, a distance of 66.01 feet to the Point of Beginning, containing 5.279

21-12-15-200-028 WilliamR. Muetze. as Trustee of Muetze Land

acres, more or less.

Part of the Northeast Quarter (NEI/4) of Section Fifteen (15), Township Thirty-eight (38) North, Range Two (2) East of the Third (3rd) Principal Meridian, Lee County, Illinois. bounded and described as follows, to wit Beginning at the Northwest corner of said Northeast Quarter (NEI/4); thence Easterly along the North line thereof, a distance of 418.92 feet; thence Southerly at an angle of 90 degrees 54 minutes 53 seconds as measured counterclockwise from the last described course, a distance of 590.96 feet: thence Westerly, at an angle of 89 degrees 06 minutes 38 seconds as measured counterclockwise from the last

described course, a

distance of 418.92 feet

to a point on the West

line of said Northeast

Quarter {NEI/4); thence

minutes 22 seconds erly at an angle of 90 0.35 Miles from the corner of Willow Creek Rd and Locust Rd dedescribed course, a disarees 54 minutes 53 the Point of Beginning, seconds as measured containing 5.684 acres, counterclockwise from said North line, a dis-0.35 Miles from the tance of 1370.87 feet corner of Willow Creek to the Point of Begin-Rd and Locust Rd ning of the following 21-12-15-200-030 described tract of land; William R. Muetze, as thence Westerly, at an Trustee of MuetzeLand angle of 89 degrees Trust No. 501 06 minutes 38 seconds Part of the Northeast as measured coun-Quarter (NEI/4) of Secterclockwise from the tion Fifteen (15), Townlast described course, ship Thirty-eight (38) a distance of 837.97 North, Range Two (2) feet; thence Southerly, East of the Third (3rd) at an angle of 89 de-Principal Meridian, Lee grees 06 minutes 38 County, Illinois, boundseconds as measured ed and described as clockwise from the follows, to wit: Belast described course, ginning at a point on a distance of 260.03 the North line of said feet; thence Easterly at an angle of 90 de-Northeast Quarter (NEI/4), said point begrees 53 minutes 22 ing 903.98 feet East of seconds as measured the Northwest corner of clockwise from the said Northeast Quarter last described course, {NEI/4); thence Easterly a distance of 837.97 along said North line, a feet: thence Northerly distance of 370.05 feet; at an angle of 89 dethence Southerly, at an grees 06 minutes 38 seconds as measured corner of Willow Creek clockwise from the last described course, a Rd and Locust Rd angle of 90 degrees 54 distance of 260.03 feet minutes 53 seconds to the Point of Beginas measured counning, containino 5.002

acres, more or less.

042 William R.

Muetze, as Trustee of

501 Part of the Northeast Quarter

Northerly along said

West line, at an an-

Range Two (2) East of the Third (3rd) Principal Meridian, Lee County, Illinois, bounded and described as follows, to wit: Commencing at a point on the North line of said Northeast Quarter (NEI/4), said point being 837.97 feet East of the Northwest corner of said Northeast Quarter (NEI/4); thence Southerly at an angle of 90 degrees 54 minutes 53 seconds as measured counterclockwise from said North line, a distance of 1890.93 feet to the Point of Beginning of the following described tract of land; thence Westerly, at an angle of 89 degrees 06 minutes 38 seconds #13 Gianna Sebright the North line of said as measured counterclockwise from the (NEI/4), said point belast described course, ing 837.97 feet East of a distance of 837.97 feet: thence Southerly. at an angle of 89 degrees 06 minutes 38 seconds as measured clockwise from the last described course, a distance of 260.03 feet; thence Easterly at an angle of 90 degrees 53 minutes 22 seconds as measured clockwise from the last described course, a distance of 837.97 feet; thence Northerly at an angle of 89 degrees 06 minutes 38 seconds as measured clockwise from the last described course, a distance of 260.03 feet to the Point of Beginning, containino 5.002 acres, more or less. 0.35 Miles from the Willow corner of

County, Illinois, bound-

ed and described as

follows, to wit: Com-

the Northwest corner of

said Northeast Quarter

(NEV4); thence South-

erly at an angle of 90

degrees 54 minutes 53

seconds as measured

counterclockwise from

said North line, a dis-

tance of 850.81 feet

to the Point of Begin-

ning of the following

described tract of land:

thence Westerly, at an

angle of 89 degrees

06 minutes 38 seconds

as measured coun-

terclockwise from the

last described course,

a distance of 837.97

feet; thence Southerly,

at an angle of 89 de-

grees 06 minutes 38

seconds as measured

clockwise from the

last described course,

a distance of 260.03

feet: thence Easterly

at an angle of 90 de-

grees 53 minutes 22

last described course.

a distance of 837.97

feet; thence Northerly

at an angle of 89 de-

grees 06 minutes 38

last described course,

a distance of 260.03

feet to the Point of Be-

5.002 acres, more or

from the corner of Willow

Creek Rd and Locust

21-12-15-200-

Muetze, as Trustee of

MuetzeLand Trust No.

(NEI/4) of Section Fif-

teen (15), Township

Thirty-eight (38) North,

Range Two (2) East of

the Third (3rd) Principal

Meridian, Lee County,

Illinois, bounded and

wit: Commencing at a

point on the North line of

said Northeast Quarter

(NEI/4), said point being

837.97 feet East of the

William R.

Part of the

Quarter

0.35

containing

ginning,

Quarter

seconds as measured 21-12-15-200-046 William R. Muetze, as clockwise from the Trustee of Part of the Northeast Quarter (NEI/4) of Section Fifteen (15), Township Thirty-eight (38) North, seconds as measured Ranae Two (2) East of clockwise from the the Third (3rd) Princi-0.35 Miles from the corner of Mue-Miles

tze Land Trust No. 501 Meridian, Lee County, Illinois, bounded and described as follows, to wit Commencing at a point on the North line of said Northeast Quarter (NEI/4), said point being 903.98 feet East of the Northwest corner of said Northeast Quarter (NEI/4); thence Southerly at an angle of 90 degrees 54 minutes 53 seconds as measured counterclockwise from said North line, a distance of 2410.99 feet; thence Westerly, at an angle of 89 degrees 06 minutes 38 seconds described as follows, to as measured counterclockwise from the last described course, a distance of 50.01 feet to

the Point of Beginning of

the following described

Westerly continuing on an extension of the last described course, feet; thence Southerly, at an angle of 89 dearees 06 minutes 38 seconds as measured described course, a distance of 270.03 feet to the Southwest corner of said Northeast Quarter (NEI/4); thence Easterly along the South line of said Northeast Quarter (NEI/4), at an angle of 90 degrees 53 onds as measured clockwise from the last described course, a distance of 870.97 feet; thence Northerly at an angle of 89 degrees 06 minutes 38 seconds as measured course, a distance of 204.02 feet; thence Westerly at an angle of 90 degrees 53 minutes sured counterclockwise from the last described course a of 83.01 feet: thence Northerly at an angle of 90 degrees 53 minutes 22 seconds as measured counterclockwise from the last described course, a distance of 66.01 feet to the Point of Beginning, containing 5.273 acres, more or less. Willow Creek Rd and Locust Rd MuetzeLand Trust No.

(December 18, 2023)

PUBLIC NOTICE

(NEI/4) of Section Fifteen (15), Township Thirty-eight (38) North, STORAGE a storage facility located at 225 E LINCOLN HIGHWAY FRANKLIN IL hereby es that the possesof the followsions lessees will be disposed of by means of auction on DECEMBER 28, 2023. Disposal of personal property shall conform certified notice previously mailed to the lessee. The contents of the units immediately prior to the sale. The preview and sale will take place at each individual unit listed below; in the order they appear.

> Mortenson LINCOLN WAY STOR-815.201.2630

#24

Shawn

AND

No. 1222

(Dec. 18 and 25, 2023)

PUBLIC NOTICE A HAWK AUTO WASH & STORAGE LLC a storage facility located 1009 W PINES

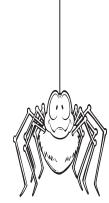
OREGON IL hereby announces that the possessions of the following lessees will be disposed of by means of auction on December 28. 2023 at 3 pm Disposal of personal property shall conform to the terms of the certified notice premailed viously to the lessee. The contents of the units can be previewed immediately prior to Creek Rd and Locust the sale. The preview

and sale will take place at each individual unit listed below; in the order they appear. #AA JEFFREY & DON-NA SCHMITTO. #E DANNY NOLASCO Hawk Auto Wash and Storage 815.201.2630

No. 1223

(Dec. 18 and 25, 2023)





Classified

BUY OR SELL Place A Classified Ad

Marketplace



OGLE

COUNTY OGLE

101 LEGAL NOTICE

publication does not knowingly fraudulent accept deceptive advertising. Readers cautioned to are thoroughly investigate ads, especially asking money in advance.

105 BUSINESS **OPPORTUNITIES**

publication "This does not knowingly fraudulent accept deceptive advertising. Readers cautioned thoroughly investigate all ads, especially asking those for money in advance."

113 FINANCIAL

NOTICE Advance Fee Loans or Credit Companies that do business by phone can't ask you to pay for credit before you get it. For more information, call toll-free 1-877-FTC-HELP. A public service message from your hometown newspaper and the Federal Trade Commission.

119 **ANNOUNCEMENTS**

"This publication does not knowingly accept fraudulent or deceptive advertising. Readers cautioned thoroughly investigate all ads, especially those asking for money in advance."

127 SERVICES AND REPAIRS

FURMAN'S Lawn Mowing, bushes, spring up, weeding and much more. Call Jeremy Furman 815-761-9619. Please leave a message will return call ASAP. Fully insured, in business since 1999. Servicing Rochelle and surrounding areas.

201 DOMESTIC/CHILD CARE

NO INDIVIDUAL, licensed or unless holding a permit as a childcare facility, may cause to be published advertisement soliciting a child care

facility that is licensed or operating under a permit issued by the Illinois Department of Children and Family Services may publish advertisements of the services for which it is specifically licensed or issued a permit. Your Hometown Newspaper strongly urges any parent or guardian to verify the validity of the license of any facility before placing a child in its care.

301 **ANTIQUES**

WANTED TO BUY: Vintage Metal and Signs, Milk Wood Bottles Local Advertising, Oak Icebox, Iron Door Stop and Antique Lighting... Call Dick Harms at 815-562-2928 or email dickharms@hotmail.

ANTIQUES WANTED: I pay cash for antiques; furniture. glassware. pottery & crocks, tin & iron toys, sterling silver, decoys. If it's antique, I'm interested in looking! Call 815-562-2928 or email dickharms@hotmail.

307 **MISCELLANEOUS FOR SALE**

BUNDLED Newspaper -\$3 per Bundle. End Cost Depends on Weight of Roll. Available Monday-Friday 815-562-4171 (8AM-NOON ONLY) Rochelle News Leader.

SPLIT Firewood For Sale. Contact 779-251-0254 (120623MR)

405 **HOUSES FOR SALE**

ALL REAL ESTATE advertised herein subject to the Federal Fair Housing Act, which makes it illegal advertise any preference, limitation or discrimination based on race, color, religion, sex, handicap, familial national status, or intention origin, or to make any such preferences, limitation or discrimination. We not knowingly accept any advertising for real estate which is in violation of the law. All persons are hereby informed that dwellings advertised are available

203

HELP WANTED

Byron School Transportation Open Positions

Bus Drivers

Call Barb at x 4400 815-234-5491 or apply online: www.byron226.org Click the 'About Us' tab, then **Employment Opportunities tab**



Seeking Village Clerk and Utility Billing/Assistant Clerk

The Village of Forreston is seeking a professional to fulfill the requirements of Village Clerk and Utility Billing/Assistant Clerk.

Applicants would be preferred to be residents of the Village of Forreston and seeking an active role in the daily operations of village hall.

333333333333 For position duties, requirements and how to apply, see: https://www.forreston. municipalimpact.com for more details

12182023 Byron CUSD #226 **Job Posting**

Additional information and

IT SPECIALIST (Anticipated)

application process Found at www.byron226.org "About Us" Tab **Employment Opportunities -Technology Category**

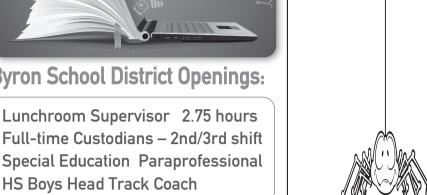




Lunchroom Supervisor 2.75 hours

Special Education Paraprofessional **HS Boys Head Track Coach**

Please apply online at www.byron226.org Under the About Us tab **Employment Opportunities Section**



Adopt US Kids

His first football season, Isaiah told us, 'Wear a jersey with my name on it. I want everyone to know you're here for me.'

Darnell and Denna, adopted 16-year-old Isaiah

YOU CAN'T IMAGINE THE REWARD



Class-A CDL

Drivers Wanted

\$500 Sign on bonus

Earn up to

\$33/per hour

Local Trucking

Company seeking

full time.

ear- round driver to

haul grain.

815-938-3644

Please


leave message.

501 APARTMENTS FOR RENT

OREGON/MT. MORRIS Newer 1, 2 & 3 BR APTS. Water, sewer, garbage inc. w/most units. HOUSES some w/garages, all in like new condition. Starting at \$425/mo. 815-734-4348

511 **STORAGE UNITS**





307 MISCELLANEOUS FOR SALE



NEW, USED

SCRATCH & DENT Refrigerators
 Freezers Washers/DryersStoves

We also carry a large selection of refurbished appliances with a warranty.

6331 11th Street, Rockford **815-262-3900**₀

An Advertising **Proverb**

When Mark Twain was editing a newspaper in Missouri, one of his subscribers wrote in, saying that he had found a spider in his newspaper and wondered whether it was a sign of good or bad luck. Twain's response: "Finding a spider is neither good luck nor bad. The spider was merely looking over our newspaper to see which merchant was not advertising, so that he could go to that store, spin his web across the door, and

ead a life of undisturbed

peace ever afterward."

A&T Auction Services, LLC

Travis Cunningham (815) 297-4595 Located in Forreston, IL

> **Lenny Bryson** Sales Of All Kinds 815-946-4120

Hack's Auction & Realty Service, Inc.

Auctions – Real Estate Appraisals Online Auctions Now Available Pecatonica, IL

815-239-1436 Hacksauction.com **Remmer Schuetz Auction Service**

Case Tractor Collector 5936 S. Watertown Rd. Ashton, IL

847-878-1491



Eat Drink Shop Live





Winter Hours:

Friday 7-10PM Saturday 1-4PM and 7-11PM Sunday 1-4PM

Special Holiday Hours:

December 23rd 7-10PM

December 24th and 25th CLOSED

December 26th 1-4PM

December 27th 6-9PM

December 28th 6-9PM

December 29th 1-4PM and 7-10PM

December 30th 1-4PM





Delicious, Quality Raw Milk Fresh at the farm!

Monday - Saturday 6:30 - 8:00 am & 4:30 - 6 pm

Sunday 6:30 -8:00 am & 5 - 6:30 pm

(Please bring your own containers. 24 hours Notice Required.)

387 S. Malta Rd., Rochelle, IL 61068 815-762-6867 • PreciousPastures.com **■ ○**







Thank you to all of the hardworking nurses that keep our communities safe each & every day throughout the year.











helle, IL • 815-561-8500 Mendota, IL • 815-538-1800

imary Care, Physicals, Weight Loss, Dermal Fillers, Botox Injections, Suboxone Program

Veteran Owned and Operated • Most insurances accepted