**Amboy, Illinois** 

Volume 166 - Number 16

### www.AmboyNews.com



### HOMECOMING KING AND QUEEN

Brady Jones and Breanna Blaine were named Amboy High School Homecoming King and Queen on April 9, at the football game against West Carroll.

### Sublette board denies zoning request for self-storage facility

BY TONJA GREENFIELD

General Manager

SUBLETTE Following the recommendation from the Sublette Planning Commission, the Sublette Village Board denied a zoning request for a special use permit to build a self-storage facility north of the village.

The Sublette Village Board met on April 12 in the Ellice Dinges Center. All members were present except Jeff Myers.

Tim Hayden, a real estate broker from Rochelle, and owner of five self-storage facilities in northern Illinois, approached the board about the requesting a special use permit to rezone from AG1, for the northeast corner of Il Route 52 and Green Wing Road.

The area of the special use permit is not in the village limits, but within the one-mile radius of the village.

Hayden told the board the self-storage facilities are low traffic use. He added that the facility would be gated and each tenant would have its own code to access the facility. This facility, he continued, would not be a 24 hour facility. Tenants would only have access to the facility during business hours. He said this facility would have a full-time maintenance person who goes around and makes sure everything is clean, adding there would be no outside storage and no inoperable vehicles allowed. He added that there also would not be garage on site, and no garage sales, no flea markets.

Hayden said the plan is to start with 100 units, building more through three phases, ending with 300 units.

Acting Sublette Village President John Stenzel said that the village's planning commission reviewed the village's long range plan and have prepared a recommendation to give to the village board. Stenzel said the planning commission voted 3-0 to recommended denying the special use permit. He added that the reasons given by the planning commission included: request does not fit the long range plan, good fertile land for crops, will overwhelm the drainage ditch, and the facility would add more traffic to Green Wing and IL Route 52 then there already is.

Sublette Village Trustee Julie Kessel made a motion to deny the zoning request change. Sublette Village Trustee Robert Bulfer seconded the motion. The motion to deny the request was approved 5-0.

Stenzel said the Lee County Board still has the final say in the matter.

### In other board news

• The annual village clean-up will be held beginning at 8 a.m. sharp on Saturday, May 15. Stenzel said sign-up sheets are available at the Sublette Post Office, Bonnell's General Store and Sublette BP. He added that this clean-up is for residents of Sublette only.

· Don Dinges reported that planning has begun on outside events in Sublette, and that they are cautiously optimistic about being able to have the events. Events being planned include: a car cruise in May, Memorial Day ceremony, tractor ride in August and car show

 The board decided to continue the stay on booking rentals inside of the Ellice Dinges Center. They decided to look at this again next month during the monthly meeting.

• The board will hold its year end meeting at 7 p.m., on Thursday, April 29. During this meeting, the newly elected officials will also

• The board took a moment of silence in honor of Gerald Leffelman, who was a longtime Village of Sublette Trustee, and who passed away on March 12, 2021.

The next regularly scheduled Sublette Village Board meeting will be held at 7 p.m., on Monday, May 10, in the Ellice Dinges Center.



### **Amboy High School announces** its end of year tentative schedule

AMBOY — Amboy High School announces its tentative end of year schedule for Prom, Baccalaureate and Graduation.

#### Prom

In following IDPH, ISBE, and LCHD guidelines, prom has been tentatively scheduled for May 8 from 7 - 10 p.m.

The school has made this change to attempt to plan for any students that could be quarantined due to contact tracing at prom. They do not want students to miss final exams/projects or graduation due to quarantine from prom.

Students will be asked to choose between Group A and Group B when they purchase tickets. Groups will not be able to mingle.

In case of bad weather, group A will be split into two groups with one group in the mall and the other in the cafeteria.

Group A - Outside under the tent - Limited to 80 tickets Group B - in the gym - Limited to 40 tickets

Who is allowed to attend Juniors and Seniors will be invited to prom. Guests can be AHS underclassmen, students from other high schools, anyone under age

21 that has been promoted from eighth grade

Must have all fees paid prior to being able to purchase tickets. This includes the student and the guest. Students can see their fees in TeacherEase. Only 120 tickets will be sold.

Seniors will be able to purchase tickets for themselves and their dates starting on April 26 during lunch in room 102 or after school.

Juniors will be able to purchase tickets for themselves and their dates starting on April 27 during lunch in room 102 or after school.

#### Grand March

Students and their dates only will be allowed to attend the Grand March. No parents will be allowed. The event will be displayed virtually. Court will be announced at the end of grand march outside, if possible, for all attendees to view the crowning

#### Dance

A DJ will be positioned in the doorway with speakers positioned in both directions. Games will be available to play in both places. Snacks, pop, water, chips, cookies, etc., will be provided.

See DATES page A4

### Lee County COVID-19 Update: April 21, 2021

Lee County Health Department announced the death two Lee County resident – a male in his 70s and a female in her 80s. This brings the total number of deaths to 69.

Between April 13-19, the Lee County Health Department has reported a total of 91 new cases have been reported, including one from the Dixon Correctional Center. Here are the ages that were reported: 11 under the age of 12, 5 in his or her teens, 16 in his or her 20s, 19 in his or her 30s, 9 in his or her 40s, 11 in his or her 50s, 9 in his or her 60s, 6 in his or her 70s,

and 4 in his or her 80s. This brings the total number of cases to 3,716 as of April 19. They also reported as of April 19, 14 residents have been hospitalized and 69 residents have died.

The Lee County Health Department's website has a the vaccine, go to www.

LEE COUNTY — The COVID-19 section, includ- LCHD.com and click on the ing information for people who have tested positive. This provides guidance as you wait to hear from one of the health department's contact tracers. There is sometimes a delay between residents receiving their positive results and the report getting to the health department; additionally, they are experiencing a surge in cases and likely have a good number of people already on their list to be contacted in the order received. See www.LCHD. com/Covid19 for more.


### Vaccine

As of April 16, according to IDPH 18,598 does of COVID-19 vaccine have been administered in Lee County, and a total of 8,260 people in Lee County have received both does of the vaccine.

To get scheduled for

COVID-19 vaccination to self-schedule.

**AMBOY** 



### **CLIPPER HIGHLIGHTS**


This week's column features #86 Cody Erbes PAGE A11

### **Index**

Community Calendar	A:
Church Directory	A
Obituaries	A
Social News	A
Opinion	
Sports	A8-9
Sports	.B1-5
	_

### <u>Inserts</u>

**Snyders** 



### **Lee County Farm Bureau Foundation Scholarships awarded**

**AMBOY** — The Lee County Farm Bureau Foundation has awarded scholarships to four area students pursuing degrees in an agriculture related field of

Jacob Kolb, Harmon was named the recipient of the Gentry Family Agricultural Scholarship in the amount of \$1,000 and the Lee County Farm Bureau Foundation Scholarship in the amount

The Lee County Farm Bureau Foundation \$1,500 Undergraduate Scholarships have been awarded to Mitchell McLaughlin, Amboy, and Austin Suddeth, Steward.

Justin Hohlen, Dixon, has been selected as the recipient of the Lee County Farm Bu-



reau Foundation Veterinary

Scholarship in the amount

Bureau Foundation began

awarding scholarships in

1992 and has since provided

scholarships to 89 students

The Lee County Farm

of \$2,500.

Mitchell McLaughlin

pursuing degrees in an agricultural-related field of study.

The Lee County Farm Bureau Foundation would like to congratulate the scholarship recipients and wish them success with their education and future careers.



scholarships, Books by the

The mission of the Lee Bushel, and Ag in the Class-County Farm Bureau Foundation is to fund and encourage ag related educational opportunities to the youth of Lee County through programs including college

Justin Hohlen


For more information about the Lee County Farm Bureau Foundation, visit their website, www.lcfbfoundation.org or call, (815) 857-3531.

Visit us online at www.AmboyNews.com

### **COVID-19 vaccine appointments** available at CGH Medical Center

Medical Center reminds residents that people are ready to get our lives back to normal due to COVID-19,

but it is important to build defenses against the virus in the community. It will take all of us working together and getting vaccinated to make



\$370,000 you always wanted a

cabin in the woods to remind you of the Northwoods? The owner hand picked and built this log home using trees from Wi for his dream home. Pride of ownership shines throughout

Features include 4 bedrooms, 2 1/2 bath, double sided stone fireplace, spiral staircase to loft room with pool table for enjoying family time. The 2 car garage is insulated and heated with workshop area, 3 LP Tanks, open metal building for storing your your vehicles or a camper!



LORI ERBES, GRI

815-535-6295

www.Erbes-Realty.com

### Collision? Hail? Critters? **WE ARE THE BEST PART** OF A BAD SITUATION

Professional auto body services at affordable prices **Quality. Convenience. Reliability.** 



815-849-9090 Email: sublettecollisioncenter@yahoo.com

Our goal is your satisfaction.

**HOME IMPROVEMENT DAYS!** 

We'll give you \$500 for your old

gutters! We'll even take them down

a complete LeafGuard system!

CALL DURING THIS

FREE \$50 VISA **GIFT CARD** WITH IN-HOME

**ESTIMATE** 

**PROGRAM & RECEIVE A** 

\*Guaranteed not to clog for as long as you own your home, or we will clea<mark>n your gutte</mark>rs for free

gutters! We'll even take them down & haul them away with purchase of

that happen.

CGH will be offering a Moderna Vaccine Clinic on Thursday, April 22 from 8 a.m. to 2 p.m., for individuals 18 or older. To sign up, visit www.cghmc.com/vaccine and click on "Click Here to Schedule." Once you have scheduled your first dose appointment, CGH Medical Center will contact you via text message or phone call to set up your second dose. Vaccine clinics at CGH Medical Center are now open to anyone who resides or works in the State of Illinois and meets the age requirements. You do not need to be a CGH patient. Please continue to watch www.cghmc.com/ vaccine for future vaccine

As COVID cases increase in the Sauk Valley, remember to follow these simple guidelines for the best chance of beating this virus sooner: Wear a mask. Wash your hands often, stay 6 feet from others and avoid crowds and get vaccinated... to protect yourself, your family, your coworkers and your community.

### **OSF HealthCare unveils new** vaccination scheduling tool

MENDOTA — At OSF HealthCare, they believe vaccinations against COVID-19 are our best shot to help end the pandemic. Because easy access to vaccines is imperative, they are proud to announce that anyone age 16 and older can now self-schedule a COVID-19 vaccination on the healthcare website.

Those eligible can go to osfhealthcare.org/ vaccine to schedule an appointment. After signing up, a confirmation code is generated, and an email or text with a unique link to schedule an appointment soon follows.

The day of vaccination, minors (age 16 and 17) must be accompanied by an adult (18 years or older).

Written or verbal consent from a parent or guardian is necessary if they're unable to accompany the minor to the vaccine visit. Any consent forms needed prior to the appointment are available for download at osfhealthcare.org/vaccine.

Additional information:

- 16 and 17 years olds can only schedule the Pfizer vaccine because it's the only vaccine the U.S. Food & Drug Administration has approved for people in that age group.
- Schedule your vaccination at least 14 days after receiving any other vaccination.
- Schedule your vaccination at least 90 days after receiving any monoclonal antibodies (BAM IV infusion) or convalescent plasma as part of treatment for COVID-19.
- For the Pfizer and Moderna vaccines, you will need to be available to receive a

second dose in 21 and 28 days, respectively, following your first dose.

· OSF embraces the opportunity to vaccinate our patients and communities. Still, we must rely on the vaccine rollout plan from local health departments, which determine how many vaccine doses OSF receives. Delays in vaccine shipments to local health departments may require OSF to reschedule vaccine clinic appointments due to a lack of inventory.

While the COVID-19 vaccine is free, health care providers are allowed to charge an administrative fee which helps cover costs associated with things such as wages for the health care workers who are giving the shots and documenting patient information, and for storing and transporting the vaccine for use at vaccination clinics. Insurance plans and governmental payers

fees with no out-of-pocket expense to patients. OSF HealthCare also believes no individual should have to pay for this administrative fee and will not pass the costs on to anyone without insurance. If you receive a bill for the administrative

are required to pay for the administration

fee or a notice from your insurance company that the administrative fee is being applied toward your deductible, please contact OSF HealthCare at (800) 421-5700.

For the latest information about the COVID-19 vaccine, visit the OSF Health-

#### Review safety requirements for early-season boating and arrested more than whistle;

SPRINGFIELD

Boaters are heading out on the water on pleasant spring days, and Illinois Department of Natural Resources (IDNR) Conservation Police are reminding boat owners and operators to check their watercraft and their safety checklist to avoid encountering problems on Illinois lakes and rivers this boating season.

"No matter when you are on the water this season, make the safety of you, your passengers, and other boaters your most important consideration," said IDNR Office of Law Enforcement Director

· GOOD · HOUSEKEEPING

Leaf Guard=

16

Timothy Tyler. "Review a boating safety checklist, and make sure your boat is tuned up and ready for the season before you back down the boat ramp or push off from the dock.

Some items on the Illinois boater safety checklist:

- · Coast Guard-approved life jackets/personal floatation devices (PFDs) for everyone onboard - and all persons under age 13 must wear a PFD while a vessel is underway;
- If the boat is 16 ft. or longer, it must have a throwable floatation device (ring, cushion with straps) available;
- · Working fire extinguisher properly charged;
- · Working horn and a

• Navigation lights must

- function properly; · Fresh flares (whether
- required or not); and
- Current proof of registration/copy of registration application (if required).

IDNR Conservation Police strictly enforce boating safety laws and regulations, patrolling Illinois lakes, rivers, and other waterways throughout the year to encourage safe boating and prevent boating accidents, injuries, and fatalities. Last year, IDNR Conser-

vation Police investigated 81 boating accidents involving 36 injuries and 21 fatalities. Conservation Police issued 863 citations and more than 3,200 warnings to boaters 100 boaters on charges of operating under the influence

'Wearing life jackets and staying sober while operating a boat are two of the most important things boaters in Illinois must do - for their safety and the safety of others," Director Tyler said. "Our officers aggressively enforce the law against operating a boat under the influence. Our message to boat operators is simple: You booze, you lose."

For more details on boating in Illinois, check out the Handbook of Illinois Boating Laws and Responsibilities at https://www2.illinois. gov/dnr/boating/Documents/ BoatDigest.pdf.

Email news items to tgreenfield@amboynews.com

The City Of Amboy Water Dept. Will Be

### FLUSHING & TESTING

### FIRE HYDRANTS

The City of Amboy will be flushing hydrants during the week of April 19-23. Residents may experience their water being rusty during this flushing. This will clear up a few minutes after flushing. If you have questions, call the Amboy Water Dept. 815-857-3811

### 815-673-7555

### **CALL TODAY FOR YOUR FREE ESTIMATE!**

- THE ONLY ONE-PIECE SEAMLESS **DEBRIS SHEDDING GUTTER SYSTEM** MADE ONSITE SPECIFICALLY FOR
- YOUR HOME SCRATCHGUARD® PAINT FINISH
- LIFETIME NO-CLOG WARRANTY



†All participants who attend an estimated 60-90-minute in-home product consultation will receive a \$50 Visa gift card. Retail value is \$50 Offer sponsored by LeafGuard Holdings Inc. Limit one per household. Company procures, sells, and installs seamless gutter protection. This offer is valid for homeowners over 18 years of age. If married or involved with a life partner, both cohabitating persons must attend and complete presentation together. Participants must have a photo ID, be able to understand English, and be legally able to enter into a contract. The following persons are not eligible for this offer: employees of Company or affiliated companies or entities, their immediate family members, previous participants in a Company in-home consultation within the past 12 months and all current and forme Company customers. Gift may not be extended, transferred, or substituted except that Company may substitute a gift of equal or greate value if it deems it necessary. Gift card will be mailed to the participant via first class United States Mail within 10 days of receipt of the promotion form. Not valid in conjunction with any other promotion or discount of any kind. Offer not sponsored by Visa and is subject to change without notice prior to reservation. Expires 04/30/2021. \*\*New orders only. Offer sponsored by LeafGuard Holdings, Inc. Limit one per household. Company procures, sells, and installs seamless gutter protection. This offer is valid for homeowners over 18 years of age. The following persons are not eligible for this offer: employees of Company or affiliated companies or entities, their immediate family members, and all current and former LeafGuard customers. Discount may not be extended, transferred, or substituted except that Company may substitute an item of equal or greater value if it deems it necessary. Discount will be received after completion of the installation and payment in full. Not valid in conjunction with any other promotion or discount of any kind. Offer is subject to change without notice prio to reservation. Expires 04/30/2021.

### CELEBRATING OVER 100 YEARS OF SERVICE

TO AMBOY & THE SURROUNDING AREA

**Landscaping Supplies Topsoil - Mulch - Peat** - Stone - Potting Soils

Topsoil - 40# **Potting Soil - 40#** Red Mulch -2 cu. ft.

\$1.89 \$2.49

Cypress Mulch -2 cu.ft. **Pond Rock** 

**S4.09 Pea Pebbles** 

**S4.25** \$4.95 **S3.99** 



**HARDWARE & BUILDING MATERIAL** 1 South Commercial Serving The Amboy Area For Over 100 Years Save Time, Save Money..

### **U.** *OF I*. EXTENSION NEWS

#### 4-H Teens to teach Digital Skills in Whiteside County

In Whiteside County, local teen leaders are working with Whiteside County 4-H, community members, and Microsoft to develop targeted digital skills trainings. The training sessions will cover key topics from computer basics to social media and more.

The 4-H Digital Ambassadors are excited to bring a series of trainings to adults of all ages on the following dates: April 24, May 15 and 22, June 5 and 12, and July 17. Trainings will take place at the Whiteside County Extension Office, 12923 Lawrence Road, from 8 - 9:30 a.m. each day. Each training will cover a different topic and will have a short question and answer time built in. Participants are encouraged to register to reserve a seat, as there is limited space and equipment. You may register by calling the Whiteside County Extension Office, 815-632-3611 or by going online at go.illinois.edu/ Whiteside4HDigital

Topics covered include:

Keyboarding and computer basics

Browsing the web Email Basics'

Understanding computer files

Social media and video chat

Online banking and more

These training will help the community take advantage of the new opportunities available to them as broadband access reaches their communities. Broadband internet access was made possible by Microsoft's Airband initiative, which aims to extend broadband to three million Americans living in rural areas by June 2022.

#### Celebrate 4-H Volunteers April 18-24

Volunteers play a vital role in supporting 4-H youth clubs and programming. University of Illinois Extension's 4-H vouth development program honors its 6,000 volunteers during National Volunteer Week, April 18-24.

4-H volunteers are the caring adults who are empowering and preparing youth for success as 4-H members provide service to others and in their communities. Today's 4-H youth are engaged in diverse learning experiences where they practice skills employers want; grow and distribute food to communities in need; steward our natural resources; identify local issues and initiate positive change in local, state, national, and global issues; and they make and influence positive choices for healthy living. All of these things happen because of engaged volunteers in local communities.

National Volunteer Week is an opportunity to celebrate the impact of volunteer service and the power of volunteers to tackle society's greatest challenges, to build stronger communities and be a force that transforms the world. Each year, we shine a light on the people and causes that inspire us to serve, recognizing and thanking volunteers who lend their time, talent and voice to make a difference in their

National Volunteer Week was established in 1974. Today, as people strive to lead lives that reflect their values, the expression of civic life has evolved. Whether online, at the office, or the local food bank; whether with a vote, a voice, or a wallet – doing good comes in many forms, and we recognize and celebrate them all.

In Carroll, Lee and Whiteside County, there are over 175 volunteers who inspire youth involved in local 4-H programs.

### Whiteside County Master Gardeners Host Demonstration Shade Garden Tour

While Hosta plants come in varied colors, sizes, textures and bloom times, there are many more shade loving beauties from which to choose, which will often give the gardener a similar effect. Whiteside County Master Gardeners have prepared a Demonstration Shade Garden at University of Illinois Extension office situated on Lawrence Road, in Sterling.

The Demonstration Garden is a communal project of active Master Gardeners, as members brought plants from their personal gardens to share for the project. One Master Gardener is, and continues to be, the coordinator; designing the layout for the plants in order to maximize each plant's unique qualities and display each properly. The plants are labeled with a corresponding booklet describing the color, size, bloom time and distinguishing features of each individual plant.

Join the Whiteside County Master Gardeners on May 1

from 1-3 p.m. for a presentation explaining the varieties of shade plants contained in the Demonstration Garden, as well as a tour of the Demonstration Shade Garden. Each participant will receive a Shade Garden Booklet. Registration is limited to 25 participants and can be done at: go.illinois. edu/WhitesideShadeTour or by calling the Whiteside County Extension office; 815-632-3611.

Email news items to tgreenfield@amboynews.com

### The Amboy News

Serving the Heart of Lee County Since 1854 Kip Cheek, Publisher Tonja Greenfield, General Manager Bonnie Morris, Editor Published weekly on Wednesday by The Amboy News

245 E. Main St., Amboy, IL 61310 Fax: 815-857-2517 Phone: 815-857-2311 Periodicals postage paid at Amboy, IL Publication Number USPS 016820

POSTMASTER: Send address change to: The Amboy News, PO Box 162, Amboy IL 61310 Subscriptions: \$39.50 yearly in Lee, LaSalle and Bureau counties. \$45.00 yearly elsewhere in the United States. Display Advertising Deadline: 10 a.m. Monday

Classified Advertising Deadline: 10 a.m. Monday All Editorial Deadline: 4 p.m. Friday Letters Policy: The Amboy News encourages letters from readers on current issues. Letters should be brief and must be signed, with a street address and daytime telephone number for verification purposes. The newspaper reserves the right to publish, edit, condense, revise or reject any submissions.

### COMMUNITY CALENDAR

DIXON-The Lee County Health Department will have Immunization Clinics for Children and Adults by appointment only. Call 815-284-3371 to make an appointment or for information on other services available. You may also visit the website at www.lchd.com for a list of services available.

STERLING-The Whiteside County Extension office will host "Digital 4-H Technology Series" from 8 to 9:30 a.m. on Saturday, April 24. 4-H Ambassadors will assist adults participants with effectively using their digital device. Please bring your own tablet and/or phone if you have one. Call 815-632-3611 or register online at go.illinois.edu/Whiteside-4HDigital.

#### FRANKLIN GROVE-

Lee County Master Gardeners will hold a Seed Starting Workshop from 10:30 to 11:30 a.m. on Saturday, April 24, at Winifred Knox Memorial Library. Registration is required and space is limited. Call the library at 815-456-2823 to sign up.

AMBOY-The Amboy Lions Club will meet at 6 p.m. on Monday, April 26, at the Community Center. Anyone wishing to join is invited to attend.

AMBOY-The U of I Extension Webinar Series "Growing Horticulture in Northwest Illinois" will be held from 5:30 to 6:30 p.m.

online each Wednesday beginning April 28 and running through May 19. No cost to participate but you must register two days prior at go.illinois.edu/growinghortwebinar.

PAW PAW-The American Red Cross will hold a Blood Drive from 1 to 6 p.m. on Thursday, April 29, at Paw Paw Elementary School, 511 Chapman. Call the Red Cross at 800-733-2767 or visit RedCrossBlood.org to make an appointment to donate. Download the Blood Donor App.

OREGON-The Lee County 4-H Federation All Skate for Lee County 4-H'ers and their families will be held at Pine Creek Skating Rink from 10 a.m. to noon on Saturday, May 1, and at 4:30 to 6:30 p.m. on Saturday, May 15. There is a 40-person max each date. All attendees must register online at go.illinois. edu/4HLeeSkate.

ASHTON-The American Red Cross will hold a Blood Drive from 1:30 to 6 p.m. on Monday, May 3, at Ashton-Franklin Center High School, 611 Western. Call the Red Cross at 800-733-2767 or visit RedCrossBlood.org to make an appointment to donate. Download the Blood Donor App.

AMBOY-The City of Amboy committee meetings will be held at 6 p.m. on Monday, May 3, at the Community center.

### TEEN TURF

#### **Summer Program**

We are currently working on a program that is within Illinois safety guidance and Covid procedures. Details and times are T.B.A.

### Thank You's

We are always blessed to receive the following: Patrick and Jenny Apple for the food; Pam Love for the items; Eisenberg Family for the items; Carolyn Floto for the arts and crafts items; Sandra Morrisey and Dennis Donna for the money for a future pizza party; Leffelman Insurance for the monetary donation; Laura Miller Hudson for the items; Brooklyn, Scott, and Tammy Strub for the juice boxes and toaster; Donna Wellman for her wonderful treats, Art and Deb Albee for the Christmas items; and our wonderful volunteers Kathy, Fran, Donna, Shannon, and Will. We are very happy for our kids and how hard they work.

Needs

Individual Chip bags or Pretzels Final Word

Lord of unfailing love, our lives are a living testimony to Your kindness and forgiveness. You redeemed us from an eternity separated from You when we did not deserve it. How then can we reflect unkindness toward anyone? Lord, do not let it be so in our lives. Kindness is the instrument of our Holy God, and we want to become a skilled user. Grant us knowledge, discernment, and precision to use kindness to cut out hatred, racism, indifference, inequality, and all the other afflictions that run rampant in the human race. Use us, Lord, to lead out in Your kindness and to be Your catalyst for change. Amen.

### Amboy Police

### **Driving Under the Influence**

On April 12, at 10:51 p.m., Cynthia B. Burke, 52, of Rock Falls, was arrested for driving under the influence. She was taken to the Lee County Jail.

### Recycle! Recycle!



Visit our Website or Facebook for daily lunch & dinner specials.

www.mainstreetstationbar-grill.com

AMBOY-The Lee County Extension Office, 280 W. Wasson Rd., will host Lee 4-H Animal Science Workshop with 4-H Alumni, Grace Klein, from 5 to 6 p.m. on Tuesday, May 4. Learn and

experiment how your animal's traits are passed down. Class sized is limited and social distancing guidelines will be followed. Register online go.illinois,edu/Lee-AnimalScience.





### APPLIANCES BREAK. OUR PROMISES DON'T.

Having your furnace or refrigerator go on the fritz can derail any day. Add equipment breakdown insurance to your homeowner's policy and we'll be there to help get things up and running.

Trust in Tomorrow.® Contact us today.

& ASSOCIATES INC. Our Family Protecting Your Family

P.O. BOX 349, Sublette, IL 61367 Sublette 849-5219 LaMoille 638-2171 • Amboy 857-2125

"Trust in Tomorrow." and "Grinnell Mutual" are registered trademarks of Grinnell Mutual Reinsurance Company. © Grinnell Mutual Reinsurance Company, 2021.







time of year (815)849-5476 

















Get your air conditioner checked & cleaned or

Mike Grasser, Chris Davis, & Brad Grasser **FREE** 

Estimates!



815-882-2111 | 815-875-2540 404 W. Main St., McNabb, IL • www.grassersplumbingheating.com



### Miller to celebrate 81st birthday

AMBOY—Rosalie Batten-Mini Miller will be celebrating her 81st birthday on April 24, 2021.

Cards may be send to PO Box 85, Sublette, IL 61367.



Agent 221 N. Mason Amboy, IL 61310 (815) 857-2624 art@artespe.com 0907504.1

### Family is why we do it all.

We all feel the same commitment to care for our families. Helping you meet your insurance needs is part of my commitment to you.

Like a good neighbor, State Farm is there.8 CALL ME TODAY.



Keep your health flowing with chiropractic care!

### GREEN RIVE

CHIROPRACT Dr. Colin Baker, D.C. - CCSP®

Kids - Family - Athletes - Auto Accidents - Worker's Comp

305 E. Joe Dr., Ste. 110 • Amboy 815.857.2458 Fax: 815.857.2749 www.greenriverchiro.com • info@greenriverchiro.com



606 S. Main St. • Mendota, IL 61342

(815)539-7276 1-800-845-5809

since 1913

Steve Schmitt Family owned (815)538-5276

Ron Schmitt (815)539-7068

### **DATES** continued from page A1-

Senior video will be displayed outside about 8:30 p.m. Group B will be allowed outside.

#### **General Information**

No dinner - snacks only. Attendees cannot bring outside food or drinks into the area. Masks must be worn both inside and outside - even for the grand march. Attire of your choosing. Come dressed formal, semi-formal, or casual.

Once students leave the permitted area, they will not be allowed to return. Students can sign out at any time

### End of the Year and Graduation

In following IDPH, ISBE, and LCHD guidelines, the high school has been able to tentatively schedule these events to honor the senior class.

#### Baccalaureate (Not school sponsored and completely voluntary) May 19 at 7 p.m., at St. Patricks Church, Amboy. Any

student can attend - you do not have to be catholic. This will be a church service dedicated to seniors. Multiple area clergymen will speak.

#### Honor's Night

May 20 at 7 p.m., on the football field. Student honorees

will sit on the track. Students will each be given tickets for family or friends to attend in the stands. The number will depend on how many students are invited, but plan on three guests per student invited. This event will be streamed live for those at home. In case of rain, the event will move into the gym

#### **Graduation Practice**

May 21, at 1 p.m., on the football field. Graduates will sit on the football field

#### Graduation

May 23, at 2 p.m., on the football field. Students will be given tickets for family or friends to attend and sit in the stands or stand along the fence. The school is planning to have each graduate receive five tickets. Seats will be first come-first served starting at 12:30 p.m.

There will be no reserved seating. The event will be streamed live for those unable to attend. In case of rain, they will move students into the gym.

#### **General Information**

Masks must be worn for both graduates and spectators. Speakers will be able to take their mask off when speaking. Students will not be shaking hands with the school board.

### Student-Teacher art exhibit winners named

STERLING - Woodlawn Arts Academy has announced the winners of its 2021 Student-Teacher Art Exhibit.

Serenity, an oil piece by Ashlee Gorman, ninth grader at Byron High School, was the first-place winner in the grades 9-12 category. First place in the grades fifth to eighth category went to Melocoton, colored pencil art by Kenadi Hinrichsen, eighth grader at Morrison Junior High. Elena Linton, a second grader taking classes at Woodlawn, won first place in the K-4 category with her pastel piece called Daddy's Moon. Voting took place on the Academy's

Facebook page for the first two weeks of the exhibit, with the public "liking" or "loving" the images of their choice. More than 5,700 votes were cast. Rounding out the top 12 were:

· Untitled, pencil, Charley Williams, 12th grade, Morrison High School, second place, grades 9-12; · The Child, colored pencil and

marker, Allie Cook, eighth grade, St.

Andrew School, Rock Falls, second place, grades 5-8; Face, chalk and pastel, Helena

Stanford, first grade, Woodlawn Arts Academy, second place, grades K-4; · Untitled, charcoal, Jalyn Johnson. 10th grade, Morrison High School, third

place, grades 9-12; BUZZZ, colored pencil, Paige Leighton, eighth grade, Morrison Junior High, third place, grades 5-8;

Mystical Tulip, colored pencil, Luna Spurlock, fourth grade, Merrill School, Rock Falls, third place, grades K-4;

Irreplaceable, cassette tape on

matboard, Clara Bush, 11th grade, Morrison High School, honorable mention, grades 9-12; One True Love, colored pencil,

Camryn Veltrop, eighth grade, Morrison Junior High, honorable mention, grades 2020 Has Got Me Like ..., mixed

media, Hannah Whitman, fourth grade, Central Elementary, Amboy, honorable mention, grades K-4.

This fall, winning pieces will be featured on banners along the First Avenue Bridge between Sterling and Rock Falls through a partnership between the Academy and Sterling Main Street. Woodlawn Arts Academy is an agency of United Way of Whiteside and Lee counties, and financial assistance is available to those who qualify.

### Don't let spring rans flood your future

**SPRINGFIELD** – As Illinoisans welcome April showers and May flowers, the Illinois Department of Natural Resources (IDNR), Illinois Department of Insurance (IDOI), Illinois Emergency Management Agency (IEMA) and local emergency management agencies throughout Illinois are reminding Illinoisans to invest in flood insurance to protect their homes and businesses from flooding

emergencies.

Wet spring weather can bring an increased chance of spring flooding, regardless of whether homes and businesses are located near bodies of water. With this in mind, state officials are encouraging Illinois residents to consider flood insurance before the next flood occurs. "Just one inch of water in

a mid-sized home can cause up to \$25,000 in damages," said IEMA Director Alicia Tate-Nadeau. "Flood insurance is one of the most important ways for people to financially protect their homes and belongings, allowing them to recover more quickly. But it also is important to act quickly – flooding insurance policies typically take up to 30 days to go into full effect."

Flood insurance, if you have it, can provide immediate financial assistance

regardless of whether a major disaster is declared by the President of the United States. In 2019, devastating river flooding occurred in more than 33 counties and impacted 2.1 million residents. Throughout the 2019 flood season, the National Flood Insurance Program (NFIP) provided more than \$19.7 million to Illinois homeowners who submitted flood insurance claims.

"Illinoisans need only think back to 2019 to recall flooding along the Illinois and Mississippi Rivers for a reminder that the threat of flooding in Illinois is always present. Still, less than 1 percent of Illinois residents have flood insurance," said IDNR Director Colleen Callahan "The IDNR administers the NFIP in Illinois to help mitigate some of the risk associated with flooding. The program not only protect homes and businesses in the event of a flood, but also helps mitigate perennially flooded areas, reducing the risk of flooding in the future. It really is a win-win for both the community and policy holders.'

Managed by the Federal **Emergency Management** Agency (FEMA), the NFIP enables homeowners, business owners and renters in communities that participate in the program and adopt local floodplain regulations to purchase federally backed flood insurance. Although nearly 90 percent of communities in Illinois participate in the NFIP, a few communities in Illinois have not adopted local floodplain regulations and have not enrolled in NFIP.

Flood Insurance Rate Maps (FIRMs) can help you determine whether your property is located in a high-risk or a moderate- to low-risk area.

## RCH DIRECTO Your Guide To Local Houses of Worship

Fr. John Gow 32 N Jones, Amboy 815-857-2315 • www.stpatrickamboy.org

St. Patrick Church

New Mass Times Begin Sept. 1st Masses: Tuesday – Friday Daily Mass 8 am Saturday 4 pm • Sunday 7:30 am & 10 am Confessions: Saturday, 3-3:45 pm Wednesday, 5:30-6:15 pm Adoration of the Blessed Sacrament: Friday, 8am-5 pm

> St. Mary Church Fr. John Gow 912 Walton Rd., Walton 815-857-2670

New Mass Times Begin Sept. 1st Mass: Saturday, 5:30 pm

St. Flannen Church Fr. John Gow 213 S Second St., Harmon 815-857-2670

New Mass Times Begin Sept. 1st Mass: Sunday, 9 am

**United First Church of Amboy** Pastor Mark Glenn East Main & Jefferson 815-440-0745

Sunday Worship - 10:00 a.m. Bible Study Wednesday 6:00 p.m First Congregational United Church of Christ of Lee Center Pastor Jack M. Briggs 1140 Inlet Road, Lee Center

> www.LeeCenter-UCC.org Phone 815-732-7032 Family Worship - 10:30 a.m.

**Grace Fellowship Church Amboy-Sublette Pastor Brian McWethy** 500 W. Main Street, Sublette Sunday School 8:30 a.m.

Worship 10:30 a.m.

www.graceisforyou.com

**East Grove Union Church** Pastor Richard Wulf, 815-440-5321 449 Reuter Road, Amboy Phone 815-376-6661

1/2 Mile East of Route 26 on Union Rd. Sun., 9:00 a.m. Morning Service Youth Church, ages 3-Grade 4 10:15 a.m. Sunday School, Ages 3 - Adult 6:00 p.m. Evening Service Wed., 6:00 p.m. Prayer & Bible Study First Sunday night of each month, 6:00p.m. First Sunday Family Film Night Fourth Saturday of each month, 6:00p.m. 'Fun & Fellowship Game Night for the Whole Family! Come as you are and join us on the journey!

First Baptist Church Pastor Rocky Fritz 24 N. Mason Avenue Church Phone 857-2682 www.fbcamboy.com

Sunday School for all ages - 9:30 a.m.

Morning Service - 10:30 a.m. Evening Service - 6 p.m. Wed. prayer meeting & Bible Study 6:30 p.m. King's Kids program from 6:30-8 p.m. Friday Reformers Unanimous addictions program from 7-9 p.m.

St. James Evangelical **Congregational Church** Robert Dunbar., Pastor US Route 52 & Red Brick Rd., Dixon 815-288-2447

Sunday 10:45 a.m. Worship 9:45 a.m. Sunday School Ladies Bible Study, Wed. 9 a.m.

Rev. Randy Fronek West Brooklyn Tuesday & Thursday - 7:30 a.m. Saturday - 5:30 p.m.

St. Mary's Church

St. Patrick Church Rev. Randy Fronek - Maytown Mass - Fri. 8 a.m., Sun, 8 a.m.

**Pastor Barb Otten** 960 U.S. Route 52 Phone 857-2225 Sun. Worship - 9:00 a.m. Fellowship - 10:00 a.m. Sunday School - 9:40-10:15 a.m.

**Immanuel Lutheran Church** 

Our Lady of Perpetual Help Church Rev. Randy Fronek Locust Street, Sublette Phone 815-849-5412 Saturday Mass - 4:00 p.m.

Sunday Mass -10:30 a.m. Wednesday - 8:00 a.m. Thursday - 8:30 a.m. Refuge Church

Pastor John Kalebaugh Mendota Hills Campground • 642 Rt. 52 Amboy, IL 61310 • 815-849-5930 10 a.m. Sunday, potluck follows

Harmon United Methodist Church **Pastor Leanne Keate** 202 N. Grove, Harmon Phone 359-7302 Worship - 8:30 a.m.

The Following Community Businesses Sponsor Area Church News:

Sensient Flavors, LLC. 815-857-3691

First National Bank in Amboy Member F.D.I.C. 815-857-3625

Mihm-Jones Funeral Home 815-857-2611

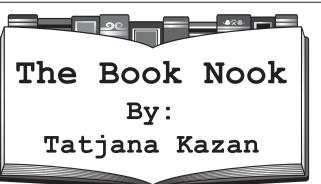
> Vaessen Brothers Chevrolet 815-849-5232

**KSB Medical Center** 815-857-3044

The Amboy News 815-857-2311



### OCIAL NEW



### Speak, Memory

The great American writer Cynthia Ozick turned 93 last Saturday. Her new novel, "Antiquities," came out on Tuesday. Raised in New York City by Russian Jewish parents, Ozick's subjects have been the Jewish experience, the Holocaust, and the near sacredness of literature. So it's quite surprising that the narrator of "Antiquities" is an elderly, politely anti-Semitic WASP lawyer by the name of Lloyd Wilkinson Petrie.

"Antiquities" is a memoir written in the stifling summer of 1949 about Petrie's childhood in the late nineteenth century at a snobbish boarding school called the Temple Academy for Boys. Education takes a back seat to sports, the emphasis is on breeding and class, and conditions are rough - cold communal showers and rooms called cells. Temple Academy, which closed thirty-four years ago, has been converted into apartments for seven trustees, all former pupils, all ancient, backbiting, and spiteful.

Petrie is "an antiquity among antiquities." Each man has agreed to "produce an album of remembrance, a collection of small memoirs meant to stand out from the welter of the past – seven chapters of, if I may borrow an old catchphrase, emotion recollected in tranquility."

Petrie's memories turn on the story of his one true friend, his silent, elusive classmate, Ben-Zion Elefantin. He is one of a handful of Jewish boys who were admitted in the eighteen-nineties. Petrie, in spite of his well-bred narrow-mindedness, is immediately drawn to Elefantin, whose bushy, fiery red hair and pencil-thin legs make him an instant object of ridicule. Petrie means to befriend him, even though it will turn him into a pariah by association. Eventually a rather tenuous friendship grows out of their near silent chess matches.

Petrie keeps putting off writing Ben-Zion Elefantin's story. His despair becomes palpable: "Once again I have been reviewing these reflections, only to increase my despondency. All is maundering, all is higgledy-piggledy. ... The attentive reader (if by now such reader there be) is my witness; only see how I have too long put off the telling of it, and how can I tell it even now...? Can I reach out my fingers to capture a cloud, a vapor, an odor?... I must try. But no, it cannot be done; not by me, and who else is there?" Ben-Zion Elefantin eventually reveals his secret which our WASP protagonist does not quite grasp, though he faithfully records it.

Some critics have questioned the point of writing about this odd look back into the distant past. But as one critic put it, "'Antiquities' is not as antique as it first appears. For what could be more 'timely' than the story of an old white man who vents his rage over his declining social status on ethnic minorities and takes refuge in an idealized past?"



#### Is Patience a Virtue?

BY RICK WULF

Pastor of East Grove Union Church Of Rural Amboy The weather is just like life. We are now about a third of the way into Spring. I suppose with the 80 degree days that we had last week, we got a taste of Summer weather and the growing season got a "shot-in-thearm," and when you add almost two inches of rain, watch out. I have resisted getting the lawnmower out, but unfortunately it may have to be done by the weekend. Isn't interesting that some things that we may not necessarily want to be in a hurry for, like cutting the grace, we have to be patient and wait for flowers and flowering plants to bud and then bloom. Aren't we told that patience is a virtue? Actually, patience, according to the Bible, is a fruit of the Spirit, according to Galatians 5:22, 23. Patience is an essential part of our Christian faith. Really when you stop to think about it, when we allow God the Holy Spirit to produce this fruit of patience in our lives, we allow Him to exercise His nature through us.

"The Lord is merciful and gracious, Slow to anger, and abounding in mercy. He will not always strive with us, Nor will

He keep His anger forever. He has not dealt with us according to our sins, Nor punished us according to our iniquities. For as the heavens are high above the earth, So great is His mercy toward those who fear Him; As far as the east is from the west, So far has He removed our transgressions from us."

Psalm 103:8-12 is such a powerful passage that reminds about our relationship with God and how that relationship should guide us as we deal with others.

As we have to patiently wait, day by day for Spring to continue on to do its work, no matter how much we want it to hurry the process or even try to do so, we can't. As we live by faith and trust God in these tough times, we are reminded that just as God is patient with us, so we should show that same patience toward others. I walked out to my garden the other day and discovered my asparagus was popping out of the ground. Unfortunately, I have to wait for more of the roots to send up shoots. I know, patience. Ha. As much as we want things, nature tells us we must wait. There is much personal responsible for which we are accountable. Many things in life may be straight forward and of no issue. There are things in life that as we all know too well, that we have no control over and we have to exercise that patience over and our faith in God as well. Each one of us are gifted in many ways, whether it be with natural abilities, spiritual giftedness, time, resources, and other ways, but many times there is nothing else we can do. The Psalmist David gave us these promising words in Psalm 40:1-3, "I waited patiently for the Lord; And He inclined to me, And heard my cry. He also brought me up out of a horrible pit, Out of the miry clay, And set my feet upon a rock, And established my steps. He has put a new song in my mouth—Praise to our God; Many will see it and fear, And will trust in the Lord."

If it wasn't for God and His Word, for me, I don't know where I would be. It is this great truth that God's Word, the Bible, gives to us that keeps us going and gives us hope and peace.

The Apostle John records these words of Jesus in his Gospel account in 16:33, "These things I have spoken to you, that in Me you may have peace. In the world you will have tribulation; but be of good cheer, I have overcome the world."

Because Jesus lived the perfect and sinless human life, and then died as sacrifice for the sins of all mankind, and rose again in triumph over death and ascended back to Heaven, we have all the assurance to live and trust God for the answers to life's problems. If you don't possess this same assurance, I invite you to come visit us on any Sunday morning at 9 a.m. for our regular Morning Worship Service. We can share this Good News of the hope and peace that is found in faith in Jesus Christ alone.

Trust God and believe His Word, one day He will make all things new, perfect and good. He has time for you.

In His amazing love and grace.

### RECYCLE! RECYCLE! RECYLCE! RECYCLE! RECYLCE!





**FINANCIAL** 

www.pioneerstatebank.com

Building the Path to

Your Success

CONCRETE

ncrete

Jerold Yoder

onstruction

Dixon, IL

815.202.8787

**Daniel Berchtold** 309-361-9562

Sublette

815.849.5242

**FDIC** 

Roads Tar & Chip **Seal Coating** Asphalt

Woodhaven

815.849.5918

Concrete

Driveways

Walkways

Floors

**Patios** 

Resealing

Free Estimates!

PIONEER

STATE BANK

oodhaven /lakes Woodhaven Lakes Realty, Inc. PO Box 110 Sublette, IL 61367

815-849-5476

**FUNERAL HOME** 

Patrick Jones

303 E. Main Street • Amboy

815-857-2611

www.thejonesfh.com

**ELECTRICAL** 

Carriage House Electric

For All Your Electrical Needs

Call 815-538-5598

**POND MANAGEMENT** 

UP TO YOUR KNEES IN ALGAE AND MUCK?

www.woodhavenlakes.com

RESIDENTIAL AND COMMERCIAL WIRING 815.456.7036

**GENERAC** 

### To Buy or Sell. 28 Years as an Avon Lady. **COMMUNITY CENTER**

### **AMBOY** COMMUNITY CENTER

Available For Receptions, Meetings, Fund-Raisers 280 W. Wasson Rd. • Amboy, IL 61310 (815) 440-5784 • (815) 857-2324

Julie DeArmitt - Manager

SMALL ENGINE REPAIR

**间Husqvarna** 205 W. Main St. | Sublette, IL 815-849-5225

mainstreetrepair 16@yahoo.com

SALES & • Stihl Outdoor Power Equipment · Husqvarna Mowers **SERVICE** Dixon ZTR Parts

**INSURANCE** 

### **Heiting Insurance Agency**

Serving the Mendota & surrounding area for 20+ years!

Dick Heiting • Suzanne Heiting

Main

**REAL ESTATE** 

**Independent Sales Reprsentative** 

**Betty Meznarich** 

576 N. 3859th Rd.

Mendota, IL 61342

815.343.4750

mezandmezzzie@

amail.com

Rt. 2

1922 Tower Rd, Sublette, IL 815-535-6295 Lori Erbes, GRI Designated Managing Broke

**HOME REMODELING** 

### **Home Repair** & Remodeling 15 years doing

business in Amboy Over 25 Years in

Service! **Robert Moore** 

Owner 815-857-3246



### **INSURANCE**

### Baylor Insurance

Agency Insurance Service for the Home, Farm & Business Phone: 857-2716 or 453-7468

Jack S. Baylor, Agent Ashton, IL 61006 • P.O. Box 3 Lee Center, IL 61331

# **Robert Moore**

**MOWING** 

Amboy, IL 779-861-1886

Terrapin Aquatics is dedicated to conserving aquatic habitats through environmentally sound, industry leading practices. All Terrapin Aquatics inquires begin with a free detailed consultation, standard water analysis, and aquatic survey.

Let's get started on your dream pond! Call: 423-1417 info@terrapinaquatics.com www.terrapinaquatics.com

**TERRAPIN** 

AQUATICS

MANAGEMENT

Repair

Auto/Home/Business/Farm

Mendota

# pinion

By Scott Reeder

Congress shall make no law respecting an establishment of religion, or prohibiting the free exercise thereof; or abridging the freedom of speech, or of the press; or the right of the people peaceably to assemble, and to petition the Government for a redress of grievances ~ The First Amendment

### Illinois needs greater accountability in law enforcement

tate Rep. Curtis Tarver is a man on a Guest Column mission to reform Illinois law enforcement by eliminating a special legal protection given cops.

The Chicago Democrat's Bad Apples in Law Enforcement Accountability Act passed out of committee two weeks ago and awaits a vote in the House.

The measure aims to remove the court doctrine of qualified immunity for officers, which would open them up to civil litigation if they participate in the "deprivation of any individual rights" guaranteed in the Illinois Constitution.

The top priority of Illinois law enforcement groups is to defeat this measure said Ed Wojcicki, executive director at the Illinois Association of Chiefs of Police.

Such opposition makes passage of the measure far from certain. Tarver added some of his counterparts in the legislature fail to see the urgency

of the reform. "Many of my colleagues will never have to be a black male worried about whether a traffic stop becomes the end of their

life. That said, some do see the immediacy of the problem. Even though they may not experience this themselves, they recognize the problem," he said. Last year, Tarver, who is Black, was pulled over during a routine traffic stop. A Chicago cop asked if he had a gun

with him. He said he did – along with a conceal carry permit. Tarver ended up handcuffed, held for seven hours and not allowed to call his attorney. It took nine months for the

charges against him to be dropped. If police officers would treat a person who is a lawyer and a state representative this way, think how much worse it

In 2020, U.S. police officers fatally shot about 1,000 people. Black people were 2.5 times more likely to be killed than whites. This is a national disgrace.

It is rare for police officers to face criminal charges even when they inappropriately use deadly force.

And qualified immunity makes it difficult to sue police officers even when they have violated a person's constitutional rights, said Joanna Schwartz, a University of California -Los Angles law professor.

'Qualified immunity as the Supreme court has created it over the years is a really nonsensical and unjust defense," she said. "It protects officers from being found liable in cases so long as, as the case law from the courts is not clearly established. What that means in practice is that there has to be a prior court decision with

virtually identical facts in order for a plaintiff to get past the qualified immunity defense.'

For example, in a 2014 Nashville, Tenn., case police officers sicced a dog on a man sitting on the ground with his hands up. He sued for excessive force after being bitten. His lawyers cited a similar case in which a court had ruled against law enforcement after police had ordered a dog to attack a man lying on the ground.

But a Tennessee judge ruled qualified immunity protected the officers in the more recent case because in the earlier case the person was lying down and in the more recent case the man was sitting.

This sort of bogus, protect police officers at all costs, thinking leaves some believing they can get away with murder. Look no further than what has been in the news this week. A former Minneapolis police officer is on trial for the murder of George Floyd after kneeling on his neck for about nine minutes. Another Black Minnesotan was killed during a routine traffic stop after a cop apparently confused her pistol and taser. And a newly released video showed a Black Army officer being needlessly tear gassed by two Virginia police officers. Tarver said by eliminating the qualified immunity de-

fense, municipalities will be more selective in who they hire less likely to succumb to union pressure when greater job protections are demanded and more likely to fire bad cops Last year, Colorado eliminated qualified immunity for

police officers. Last month, the New York City Council voted to eliminate the special protection for cops. And earlier this month New Mexico ended qualified immunity for all government workers.

These are steps in the right direction. We need greater accountability in law enforcement.

Schwartz said the biggest misconception about eliminating qualified immunity is that it leaves individual police officers vulnerable to being bankrupt by lawsuits. She noted that in more than 99 percent of cases that she has studied in which qualified immunity was found not to apply, the municipality employing the officer paid the judgement, not the officer. In the handful of cases in which individual officers were

found liable, the average judgement was only \$2,000, she said

It's time for Illinois lawmakers to protect its most vulnerable citizens by holding in check those who would misuse their authority.

Scott Reeder is a veteran statehouse journalist. He works as a freelance reporter in the Springfield area. He be reached by email at Scottreeder1965@gmail.com.


The Ambry News

**Publisher** 

Kip Cheek kcheek@mendotareporter.com

**General Manager/Advertising** Tonja Greenfield tgreenfield@amboynews.com

**Editor Bonnie Morris** bmorris@mendotareporter.com



### On This Day in History

### 100 Years Ago April 22, 1921

The corner stone for the front of the First National Bank's new building was laid Tuesday afternoon.

Mr. and Mrs. Swan Sandberg departed from their home in Lee Center Sunday for New York, intending to sail from there sometime this week for their native land. Mrs. Sandberg will visit relatives while Mr. Sandberg expects to spend more of his time fishing. All his relatives have passed away.

The old gray mare with the sleighbells that has been traveling the streets of Amboy daily for several months past, hitched to the milk wagon bearing the name of the "City Side Dairy" has quit the job. Chas Gentry, the proprietor has sold the business to Lee North.

Mrs. Julia Cullar is improving her home on Main Street with a coat of paint. E.R. Pool is doing the work.

### **75** Years Ago April 25, 1946

Mrs. Anne L. Whitmore this week announces that she will continue the business operated by her late husband. She will continue as authorized dealer for GB H-Way Homes, which are prefabricated at Walnut.

Pasquale Magnani, who has been employed at Marchesi Brothers Amboy Theatre, went to Mount Carroll Saturday to assume

management of their Carroll Theatre.

### 50 Years Ago April 22, 1971

Two incumbents were reelected and one was defeated in the City of Amboy alderman races Tuesday. Kenneth McCracken was unopposed for reelection in the First Ward, alderman Ted Etheridge defeated two challengers to win reelection in Ward Two and Charles E. Koch, a newcomer to city politics, defeated Alderman Gerald North in Ward Three.


Amboy's track team has started a busy week by placing fourth in the 14 team Weathersfield relays with 40 points on Monday night. On Tuesday the varsity team finished second to a strong Oregon team in a triangular meet with Polo and Oregon.

### 25 Years Ago April 18, 1996

Jerad D. Grossman of Amboy, a member of the Amboy FFA Chapter, won the State Ag Mechanical

Tech Systems-Entrepreneurship Award at the State FFA Proficiency Awards Day held March 30 at the University

of Illinois. The Amboy Board of Education plans to retain former Interim Superintendent Merrill "Moe" Hughes of Dixon on a limited and part-time consulting basis to work with the Amboy High School and High School Principal Kevin Holland in developing and implementing a positive and effective attendance policy that will better meet the needs of the District.



#### **Office Manager/Circulation/ Commercial Printing** Mary Mays mmays@amboynews.com

Something to say?

The Amboy News encourages responsible letters to the editor on subjects of interest to our readers. Editing may be necessary for space, clarity or to avoid obscenity or libel, but ideas will not be altered.

The limit is 300 words. Letters exceeding this will either be edited to fit or not published. The deadline for letters is noon on Friday. Letter writers may only have two letters published per

month, and the letters will be published on non-consecutive weeks. Letters are printed on a space-available basis. All letters must bear the handwritten signature of the writer

and include address and phone number or e-mail address for verification purposes. Neither the street address nor phone number will be printed. Letters should be typed or legibly handwritten, and no anonymous letters will be published. Any comments of public officials should be limited to issues

related strictly to their position or actions made in office, as personal attacks will not be published. Letters involving private disputes between the writer and a business or individual will not be published.

Political endorsements will be published, however letters from candidates endorsing themselves will not be printed. Letters may be dropped at the Amboy News office, 245

E. Main Street, mailed to the Amboy News at PO Box 162, Amboy, IL 61310, or emailed to tgreenfield@amboynews.com

The Amboy News reserves the right to edit or reject any letter to the editor for any reason, and letters chosen for publication do not necessarily reflect the views of this newspaper, its management and or ownership.

### Advertising Policy

The Amboy News is in no way responsible for errors in copy furnished by the Customer. Adjustment or republication in the next available issue will be made for that amount of space involved in errors resulting from failure of the Amboy News to correct errors plainly noted on proof. Customers shall notify the Amboy News of errors in time for correction before the second insertion.

The Amboy News shall not be liable to the Customer for any loss that results from the incorrect publication of its advertising. The Customer agrees to assume responsibility for all errors in copy proofread by Customer when the advertisement printed corresponds to the returned proof.

#### **SUBSCRIPTIONS** Lee, Bureau and LaSalle Counties

1 year manual pay \$39.50 auto pay \$37.50 10 weeks manual pay \$10.50 \$9.50 auto pay Non-local \$45.00 manual pay 1 year \$32.00 auto pay 10 weeks manual pay \$11.75

### **OFFICE HOURS**

auto pay

\$11.00

8 a.m. - noon and 1 p.m. - 5 p.m., Monday, Tuesday 9 a.m. - noon on Friday

Closed Wednesday, Thursday, Saturday, Sunday and major holidays.

Phone 815-857-2311 Fax **815-857-2517** Website www.amboynews.com

### Clipper Fans . . . The Game's on us!

Follow the entire SPRING Season of Amboy Football on WRCV FM 101.7



Goods

in Amboy

CGH Medical

Center

• The Amboy News

Becker Auto Body

Join us every week for **Amboy Clipper Football!** Saturday, April 24 at Ashton-Franklin Center at 1 p.m.

#### -Sponsored By-

- Amboy Subway Amboy Sporting
  - Wes Morrissey -**Edward Jones**
- First National Bank Farley's Appliance
  - Jones Funeral Homes
  - Ken Nelson Auto Group
- Compeer Financial • The Long Branch
- Meusel's Dairy
- Papa Murphys
- Sauk Valley Motors
- Sublette Farmers **Elevator**
- Top Notch Builders
- Vaessen Bros. Chevrolet
- Kunes Auto Group

### **Superintendent Taylor plans** continued community service

**STEWARD** — After more than three decades in public education, Steward's Superintendent Lowell Taylor is planning a transition to "the next phase of service and teaching.'

Taylor resigned from Steward School District, effective the end of this school year, to focus more time on family and actively manage farms. He's still looking for continued ways to give back to the school-community though and anticipates new opportunities in mentoring educators and professional consulting.

Taylor led the Steward district for more than eight years, during which the school benefitted from hundreds of thousands of dollars in increased state and federal grant revenues, paid off all outstanding debts, routinely lowered the local tax rates, increased professional opportunities for staff, made dozens of long-lasting improvements to the campus and facility, and vastly increased the learning opportunities for students. Improved classroom environments highlighted his service in the school district. He also volunteers in schools abroad and supports schools in several third world countries.

"As a Superintendent, his approach to bettering learning environments is centered on collaboration, stakeholder involvement, transparent governance, and constant attention to continuous improvement," shared Regiona Superintendent of Schools Bob Sondergroth. "He's beer a mentor to countless teachers and school administrators showing that at heart he is stil an educator."

Taylor also served as a professor, university trustee instructor for multiple government agencies, nationally active flight instructor and commercial pilot, long-term chairman of the regiona special education cooperative, and chairman of severa statewide administrative organizations. He remains active in the Boys and Girls Clubs of America, the Engineers Foundation, the Foundation for the Arts, and several philanthropic / scholarship foundations.

Email news items to tgreenfield@ amboynews.com

### **AUTOMOBILE DEALERS**

Vaessen Brothers Chevrolet, Inc. U.S. Hwy. 52 • Sublette• 815-849-5232 www.vaessenbrothers.com

### **AUTO SALES/SERVICE**

Gerdes Auto & Truck Sales & Service, Inc. U.S. Hwy. 52 • Amboy • 815-857-3722 www.gerdessales.com

### BAR/RESTAURANT

Sublette Saloon Inc.

1831 Tower Road • Sublette • 815-849-5470

### **DENTIST**

**Amboy Dental Group** Dr. Joel Hochstatter, D.M.D. and Dr. Brandon Klein, D.D.S.

305 E. Joe Drive, Suite 120 • Amboy 815-857-2015

### **FARM EQUIPMENT REPAIR**

Sublette Mechanical, Inc.

2025 Sublette Rd. • Sublette • 815-849-5223

Vaessen Implement Repair

542 US-52, Sublette, IL 61367 • 815-849-9010

### FEED/LIVESTOCK EQUIP.

**Sublette Farmers Elevator** 

100 W. Main St. • Sublette • 815-849-5222

### FINANCIAL INSTITUTIONS

**The First National Bank in Amboy (FDIC)** 

220 E. Main Street • Amboy

Franklin Grove • Dixon • Monroe Center 815-857-3625 • www.fnbamboy.com

### **First State Bank**

2514 Johnson St., West Brooklyn 815-628-3121

Firststatebank.biz Member FDIC

**Pioneer State Bank** (FDIC)


303 S. Pennsylvania Ave • Sublette • 815.849.5242 www.pioneerstatebank.com

### FUNERAL HOME

**Mihm-Jones Funeral Home** 

303 E. Main Street • Amboy • 815-857-2611 www.thejonesfh.com





**FARMERS ELEVATOR** 

Feed/Livestock Equipment 100 W. Main St. • Sublette 815-849-5222



**HIGHWAY 52 · SUBLETTE** 

www.vaessenbrothers.com (815) 849-5232 1-800-227-5203

FIND NEW ROADS





Highway 52 between Amboy & Sublette 815-849-5424

Tee times required weekends & holidays



509 LaMoille Rd. • Sublette (815) 849-5476 www.woodhavenlakes.com

### **GAS/CONVENIENCE STORES**

**Shell Express Lane** 342 N. Mason • Amboy

**Sublette BP Gas** 

508 N. Pennsylvania St. • Sublette

**GOLF COURSE** 

**Shady Oaks Golf Club** 

Highway 52 between Amboy & Sublette 815-849-5424

### **GROCERY/LIQUOR**

**Bonnell's General Store** 

200 Reeve St. • Sublette • 815-849-5522

**Amboy Food and Liquor** 242 E. Main Street • Amboy • 815-857-7020

### HARDWARE/LUMBER

Jones-Berry Lumber Co. 1 S. Commercial • Amboy • 815-857-2525

**Sublette Farmers Elevator** 

100 W. Main St. • Sublette • 815-849-5222

### **INSURANCE**

**Dimond Bros. Insurance** 

10 E Division St. • Amboy • 815-857-3966

### NEWSPAPERS/PRINTING

The Amboy News

245 E. Main Street • Amboy • 815-857-2311

### **PHOTOGRAPHY**

On 3 Photo

Amboy • 815-857-4686 • www.on3photo.com

### REAL ESTATE

**Erbes Realty, LLC** 

1922 Tower Road • Sublette, IL 815-535-6295 • Lorierbes@gmail.com

**River Country Properties** 

Jori McRae, Broker/Owner

815-973-1197 • www.rivercountryproperties.net Woodhaven Lakes Realty, Inc.

### www.woodhavenlakes.com **RESTAURANT**

**Amboy Family Restaurant and Pizza Junction** 211 E. Main Street • Amboy • 815-857-3985

509 LaMoille Rd. • Sublette • (815) 849-5476

### VETERINARY CARE

**Amboy Veterinary Clinic** Hwy. 52 • Amboy • 815-857-2215

### **SPORTS**

### Clipper Highlights: #86 Cody Erbes

light one of the best overall athletes of the modern era. Football basketball, baseball, this guy was just a flat out gamer who lived for competition. I also have to add he is one of the nicest guys our program has had and is loved by all his former teammates to this day. It's my honor to announce this week's Clipper, #86, Cody Erbes.

Cody was a 2004 graduate of Amboy High School and a dominant three sport athlete in football, basketball, and baseball. Cody's Clipper career came when he was only a Freshman as he was called up to Varsity for playoffs and saw minutes, on special teams, in the second round loss to Stillman Valley. Cody did record a special teams tackle in the contest. An impressive achievement for a Freshman. Through Cody's four Varsity Clipper seasons, I would argue that he played with some of the very best modern era Clippers, over five different Clipper classes

Cody's sophomore year he moved up full time and added athleticism to a tough Clipper team. "We had many close games that year. The conference was as tough as it ever was. We lost to a third ranked Fulton team by only one point," Cody shared.

Seniors like Luke Payne, Brandon Miller, and Roy Tylkowski who led the way that season for future Clippers to embrace the difficulty of the Big Rivers Conference.

During his Junior season, already an experienced Varsity athlete, Cody and the Clippers were ready to make a run. In our conversation, Cody and I spoke at length about the toughness of the 2002 Clippers. Names like Brady, Murphy, Dewey, Noble, and Huene. Add in sophomores McCoy, Olsen, and McCaffrey along with Cody's talented class of football players, it sure would make for an exciting sail.

Two games stick out from that specific playoff season. The first, the Newman game, where the Clippers posted a huge victory over Newman at The Harbor.

The second game was the first round, road, playoff game against Toulon Stark County. Highly touted, cocky, hostile environment, and a lopsided, flag happy, officiating crew were no obstacle for the ship's course that Saturday afternoon.

"Those kids have never been hit so hard in their lives. We would get a bad call and become more physical until they didn't want to get hit anymore," Cody shared. The Clippers would run

into a speedy Aledo team in the second round, at The Harbor, where the ship would dock for the rest of the season.

Cody's Senior season was the first season we co-oped with LaMoille. Returning several key players from the past two seasons, the Clippers were again ready to make a historic run.


"What sticks out most that season is we all were so close, we always had each other's back. Every Monday night we all would meet at someone's house and watch Monday Night Football," Cody added.

The 2003 Clippers started the season 0-2 losing to Bureau Valley and St. Bede by a total of nine points. The Clippers hit their stride against Riverdale when everything started clicking. The 2003 Clippers lost in a heartbreaker, in overtime, at Newman. That loss sparked the beginning of a new season as the Clippers ended the regular season 6-3. Beyond excited and nearly salivating at the mouths to be paired up with Conference Rival, Bureau Valley, in the first round, the Clippers had all the fuel they needed. Cody had a 35 yard catch against the Storm to be capped off with a one yard touchdown run and seal a 21-7 Clipper victory. The Clippers would sail home the following week and take on playoff rival, E-PC. Ranked #1 and loaded with an All State Rusher the Wildcats entered The Harbor cocky and arrogant. Cody added numerous tackles and a touchdown catch in the 28-20 second round playoff victory. The next week, Cody's Clipper sails would be taken down at the same place they began just four years earlier, Stillman Valley.

Cody's Clipper career was as impressive as anyone's in the modern era. His Senior season he hauled in 7 touchdown catches in only 20 possible targets that season,

Clipper **Highlights** 

By Spencer



proving his sure hands and dominant athleticism. Cody also added two defensive touchdowns his Sr. year. Cody earned 1st Team All Conference/Area honors at Defensive End both his Junior and Senior Seasons along with 2nd Team All Conference Tight End both Jr. and Sr. seasons. Cody was a captain his Senior season and earned Amboy High School Athlete of the Year. Cody is the only Clipper in our history to have earned the same award as Hall of Fame Quarterback, Peyton Manning, Gatorade Athlete of the Month. In November 2003, Cody caught a touchdown pass against E-PC and later that same month dropped 40 points in a basketball game against Erie-Prophetstown, earning Cody the recognition from Gatorade.

Cody's teammates shared

the following statements: "Cody was Very skillful. His athleticism allowed him to be great at run blocking and he was able to run routes and catch the ball when we needed a first down or a big play. Also a two way starter playing defensive end his athleticism helped seal off the ends against other teams' offense and rush the passer. A great teammate and hard worker. Enjoyed playing ball with him," said Caleb

"I played with Cody from junior tackle through our senior year. He was a three sport star athlete who excelled at all of them. Physically, he was a head taller than most guys but was also as strong as on ox. When he hit you, you knew you were in a game. He worked hard in the gym which showed as our high school years progressed because he began putting more meat on his very tall physique. He was also one of the fastest guys on the team so when Nick would get the ball to him, he gave us a chance to score everytime. His reach was also incredible, he stood out at defensive end being able to cover the corner, knock down passes, and keep the play from getting to the outside. Cody played every play from the snap to the whistle, and never gave up on his teammates. I'll never forget how much the guy would sweat. During sports, we obviously all would sweat and be soaked, but he took it to another level. But he worked for it. I don't remember exactly when but I think it was during doubles our sophomore year. Cody dislocated his finger, was kind of in awe about it, got it put back in place by Mahar or Mool (not exactly sure) and just kept practicing. Honestly nothing phased Cody. He was the nicest guy out there with no care in the world, but he would knock the snot out of you every play if given the chance. He just loved football and it showed. Great guy, great teammate, and great friend,'

Said Brian Lee.

"Cody was a great teammate and better friend to me. He wanted so bad to win and never took a play off or gave less than 100%. He was always a bit too shy or nervous to be a vocal leader, instead he worked his butt off and led by example. Excellent two way player and I sometimes wish we could have found a way to use his size and strength as a TE more in the passing game. Cody would do anything you asked of him on the field, in the weight room," said Nick Full.

Full went on to praise Cody's athleticism he displayed in making that touchdown catch against E-PC. A great moment in Clipper history that they both will share forever.

Cody continued his football career at Rock Valley College. Cody moved back to Safety and ended up starting

two games. Playing with bigger, faster, stronger athletes, Cody did not miss a step as he was clocked at 4.4 seconds in the 40 yard dash his Freshman season. Cody sustained a neck injury his Freshman season and decided to hang up his pads for good. Ending an excellent athletic career for a man who lived, ate, and breathed, competition. The meaning of Amboy

Football to Cody is simple, "Heart and Family."

"We were all a family you worked hard and fought for each other. We might not have always been the best athletes but no one would match the heart we put into Clipper Football. What's changed is we aren't playing anymore but we will have these great memories forever," Cody concluded.

So to our only Gatorade

#86 Cody Erbes

Athlete of the Month, #86, Cody Erbes, thank you for your contributions to Clipper Football. Thank you for the wonderful trip back in time. May you find the success, joy, and happiness in all life brings you now, as you did as a Clipper athlete. Sail on!

Spencer Morrissey, is a former resident of Amboy and 2009 graduate of Amboy High School. In April 2020, he created a private Facebook group specifically for Amboy Clipper Football Alumni. To have played Amboy football for any period of time, 1 year or all 4 years, is the only membership requirement. The group features photos, stories, and memories of past Clippers and Clipper teams. The best feature of the group is every Friday, he highlights a former player.

### Lady Clippers fall to **Rock Falls**

**ROCK FALLS** – Rock Falls recorded a straight set 29-27, 25-13 triumph over Amboy in varsity volleyball action on April 17 at Rock

Mallory Powers paced the Lady Clippers with 10 kills, while Gabby Jones topped the assists chart with 16 and Madelyn McLaughlin led with 11 digs. Also, Olivia Dinges and

Brianne Blaine had three kills apiece, Eden Lindenmeyer picked up seven digs and Powers added six digs.

> Recycle! Recycle! Recycle!



MUTUAL INSURANCE COMPANY

120 W. South St., Franklin Grove 815-456-2334

Leffelman & Associates: **Sublette Amboy** LaMoille 815-857-2125 815-638-2171 815-849-5219

Educational Briefs

**Barnickel Inducted into** The Honor Society of Phi Kappa Phi

**BATON ROUGE, La.** — Marie Barnickel of Compton, was recently initiated into The Honor Society of Phi Kappa Phi, the nation's oldest and most selective all-discipline collegiate honor society. Barnickel was initiated at University of Wisconsin-Platteville.

Barnickel is among approximately 30,000 students, faculty, professional staff and alumni to be initiated into Phi Kappa Phi each year. Membership is by invitation only and requires nomination and approval by a chapter. Only the top 10 percent of seniors and 7.5 percent of juniors are eligible for membership. Graduate students in the top 10 percent of the number of candidates for graduate degrees may also qualify, as do faculty, professional staff and alumni who have achieved scholarly distinction.

Phi Kappa Phi was founded in 1897 under the leadership of undergraduate student Marcus L. Urann who had a desire to create a different kind of honor society: one that recognized excellence in all academic disciplines. Today, the Society has chapters on more than 325 campuses in the United States and the Philippines. Its mission is "To recognize and promote academic excellence in all fields of higher education and to engage the community of scholars in service to others."

More About Phi Kappa Phi

Since its founding, more than 1.5 million members have been initiated into Phi Kappa Phi. Some of the organization's notable members include former President Jimmy Carter, NASA astronaut Wendy Lawrence, novelist John Grisham and YouTube co-founder Chad Hurley. For more information about Phi Kappa Phi, visit www.phikappaphi.org.



your closets, basements, garages, and sheds. Eliminate all those old tools, lawn chairs, flower pots, clothes, and grandma's doilies stored in the attic.

Have a GARAGE CLEARANCE SALE!

Advertise your garage sale listings in the Amboy News! We highlight your sale listing in a special GARAGE SALES BOX - easy for your garage sale customers

In addition, we can place your listing in other area newspapers reaching over 31,000 homes for one price.

to clip-out and go on the hunt.



SAVE TIME! SAVE MONEY!

### SPORTS

### Meet the Amboy High School Volleyball Seniors

### #34 Brianna Blaine

Parents: Brian and Amanda Blaine

Other sports/hobbies/ academics:

I am also on the girls basketball team, National Honor Society Vice President, Spanish Honor Society Treasurer, Class of 2021 Secretary for the past two years, and a member of the Leo's Club.

Plans after high school: After high school, I am attending the University of Iowa to major in Human Physiology. Thope to become

a physician or physician assistant in the future. What is your pregame

love to eat snacks, sing, and listen to music.

Before games I always

What is your favorite vollevball memory? My favorite memory

from volleyball has to be my sophomore year when Coach Murphy left practice for a few minutes and we all started drop kicking the volleyballs across the gym (sorry coaches). It was an absolutely terrible thing to

#1 Eden

Lindenmeyer

Lindenmeyer

academics:

Honors Society.

Design.

our hair.

Parents: Ryan and Tina

Other sports/hobbies/

Basketball, softball, 4 year

Plans after high school:

To attend Kishwaukee

What is your pregame

Having goofy ribbon in

What is your favorite

My favorite volleyball

memory was my freshman

year when we were on the bus ride home and we were

blasting and belching the

song "Bodak Yellow" (If

you didn't know, that's a

really bad song by Cardi B.

#4 Brooklyn

Whelchel

Parents: Chad and Laurie

Other sports/hobbies/

Other than volleyball I

am involved in track and

the Spring Musicals. I am a

member of Spanish Honor

Society, Leos Club, Student

Council, chorus and 4-H. I

was Sophomore Homecom-

ing Attendant, I was honored

Academic-All Conference

for the 2019-2020 season.

I was named Student of the

Month for January 2021. I

have been on the honor roll

all 4 years of High School.

My hobbies include hanging

out with my friends and

family. I like to watch Net-

flix, listen to music, run and

workout as much as I can,

Plans after high school:

I plan to attend Sauk next

year and begin my General

education. After Sauk I plan

to transfer to a university to

get my bachelors in biochem-

istry, then go to med school

What is your pregame

Listen to music and focus

What is your favorite

on what I need to do in order

to become a radiologist.

and draw.

What is the greatest lesson volleyball has taught

HAHAHAHA)

Whelchel

academics:

volleyball memory?

College to play softball and

study horticulture/ Floral

member of student council,

3 year member of Spanish



do, but we all laughed so hard. What is the greatest lesson volleyball has taught you?

The greatest lesson that volleyball has taught me is to be comfortable being uncomfortable. Volleyball has been wild over the past 4 years, but it has taught me so much.

What advice would you have for younger volleyball players?

My advice to underclassmen is to not let the little things get to you. It might get tough at times, but the good times always outweigh the bad so just have fun and soak it all in.

Who has been the greatest role model in your life?

The greatest role models in my life are my parents. They are so hardworking and have so many desirable personality traits that push me to be a better person every day.

What does it mean to you



to put on an Amboy Clipper volleyball uniform?

Over the past four years we have dealt with so many changes but have handled it in such a great way and made the most of it so it means the world to be able to be a part of such an amazing team and to represent such an amazing community by putting that jersey on.

Accomplishment you are most proud of?

I have 2 accomplishments from this year that I am most proud of: receiving the AHS October Student of the Month honor and being accepted into the Honors Program at the University of Iowa this past February.

Favorite quote?

My favorite quote of all time is "If it is not going to matter in 5 years, don't spend more than 5 minutes worrying about it."





Volleyball has taught me to always be a leader and be the best athlete I can be.

have for younger volleyball players?

players is to never give up



have a family.

There are many accomplishments that I am proud of, but for me it would be the fact that I come into the gym everyday ready to start practice and get better. I always have a smile on my face and I try to cheer on my teammates no matter what.

The quote "Don't be nervous" is my favorite quote because it's what my grandfather used to say to What does it mean to you us grandchildren all the time.



**Powers** 

Parents: Dean and Mandv Powers

Other sports/hobbies/academics: Basketball, softball, riding my bike, coloring, National Honor Society and Spanish Honor Society

Plans after high school: I plan on attending Illinois Wesleyan to study Kinesiology and continue my passion

ritual?

Some of us girls go over to my grandma Jane's to have a pregame meal. Then, when we get to the game, we usually spend lots of time doing hair and listening to music.

volleyball memory? My favorite volleyball memory is when we were going down to Lincoln Land to play in a tournament. On our way there, Coach Murphy went under a viaduct and broke off the emergency exit hatch. While we were playing our games it started to downpour. We realized that we didn't cover the opening in the ceiling so we put a garbage bag over top of it. Then, when we got back on the bus to go to the hotel all of the seats were wet so we

What is the greatest lesson volleyball has taught

The greatest lesson volleyball has taught me is things don't always go your way, but don't let that affect you.

players?

My advice for younger



Other sports/hobbies/

academics: I play basketball and softball; I also enjoy coloring and being outside; I am in Leo's Club and Spanish Honor Society Plans after high school:

**#44 Gabby** 

**Jones** 

After high school I plan to attend Sauk Valley Community College and study business and also be a part of their volleyball team. What is your pregame

Apregame ritual is always listening to music loud in the locker room before a game

What is your favorite volleyball memory? My favorite memory of

volleyball is when our team went down to Springfield and the emergency exit window broke off and it started to rain and all of the seats were soaking wet.

#25 Madelyn

Mclaughlin

Parents: Jim and Steph-

Other sports/hobbies/

Basketball, softball. Some hobbies are shopping, exer-

cising, and hanging out with

my friends. I am a member of

the National Honor Society

and Spanish Honor Society.

nois and major in elementary

education.

Plans after high school:

Attend University of Illi-

What is your pregame

Listen to music in the

What is your favorite

My favorite volleyball

memory is when Sierra had

to shove a whole donut in

her mouth when coach was

heading towards us because

locker room with my team

and just get hype for the

volleyball memory?

What is the greatest

lesson volleyball has taught Volleyball is taught even

though coaches make it miserable just make the best of it and have fun every time you are on the court. What advice would you

have for younger volleyball players?

My advice for a younger volleyball player is to always come into the gym and work hard. Always have a positive attitude mindset even when things are not going your

Who has been the greatest role model in your life? My mom has been the

greatest role model because she always keeps a positive



mind. She never gives up and works her hardest in everything she does.

What does it mean to you to put on an Amboy Clipper volleyball uniform?

Putting on a Clipper volleyball gives you courage and strength to perform your best. I believe that when I put that on I am not playing for myself. I am playing for my teammates, my coaches, my parents, and community.

Accomplishment you are most proud of?

An accomplishment I am most proud of is getting 27 assists in a game.

Favorite quote? "Just sitting here on the

corner of awesome & bombdiggity!"



treats at games lol.

What is the greatest lesson volleyball has taught you? To work together as a

team and trust who you are working with because they will always have your back. What advice would you

have for younger volleyball players? Always work hard and

appreciate the time you have in the gym and with your team because it goes by fast. Who has been the great-

est role model in your life?

My mom has been my greatest role model in my life because she is always there for me and has been a great example for the mother and person I want to become. What does it mean to you

to put on an Amboy Clipper volleyball uniform? It makes me feel proud to be a member of a team that loves to play together and

work hard and be able to represent our school. Accomplishment you are most proud of? Receiving September

student of the month at Whiteside Area Career Center, receiving March student of the month at AHS, and getting into the University of Illinois "College of Education". Favorite quote?

Send it.

for basketball.

What is your pregame

What is your favorite

had to stand the whole way.

you?

What advice would you have for younger volleyball

Recycle! Recycle! Recycle!



players is know your role whether you are on or off the court. Every single player on the team contributes to the game in different ways.

Who has been the greatest role model in your life? My brother, Tyson

What does it mean to you to put on an Amboy Clipper volleyball uniform? To put on an Amboy

Clipper volleyball uniform means showing pride to the



community and school. Accomplishment you

are most proud of? The accomplishment that

I am most proud of is being named Co-Player of the Year for basketball and being student of the month for November.

Favorite quote?

"Fight for the things you care about, but do it in a way that will lead others to join you." - Ruth Bader Ginsburg

### ATHLETES

**Football** Lane Boehle

Volleyball **Gabby Jones** 



The First National Bank in Amboy



Where you come first

**Franklin Grove Monroe Center** mboy 815-857-3625 www.fnbamboy.com



## Mendota causing the rain to

### I am guessing not a lot of people would say this, but my favorite memory is

volleyball memory?

probably when we went to Springfield for that summer tournament. It was not the most fun trip, but it definitely was something I will never forget. We lost the top of the bus under the viaduct in

# What advice would you

My advice for younger

and even if you want to quit for some reason, push through because after high

Also it doesn't matter if you in whichever spot you are in. Who has been the great-I'd say the greatest role

school you will never get those memories back and you'll regret your decision. play or not, be a role model est role model in your life?

model in my life would have

to be my mom.

to put on an Amboy Clipper volleyball uniform?



get inside the bus and soak all the seats and then even worse the next day, the air conditioner stopped working and the doors would not latch so Gabby had to hold them closed the whole way home. It was truly an episode from

America's Funniest Home Videos What is the greatest lesson volleyball has taught

Learn from your mistakes and do better in the future. What advice would you

you?

have for younger volleyball players? Don't let another player or coach tell you that you can't play a position you want to play, instead prove

them wrong. Who has been the greatest role model in your life?

I would say my dad has been the greatest role model in my life because no mat-



it goes for life too.

You just sow the seed, maintain the Morel Habitat, and pick and enjoy pounds of fresh Morels \$33.95 + \$8.65 S/H -- ORDER 707-829-7301 **GOURMET MUSHROOMS** 

www.gmushrooms.org

To put on an amboy clipper uniform it means that you have compassion, leadership, courage, strength, and most importantly you

Accomplishment you are most proud of?

**Favorite quote?** 

ter what life throws at him he always manages to get

What does it mean to you to put on an Amboy Clipper volleyball uniform? It means that I am representing Amboy High School and I will try my hardest to be the best player I can be and I will try to set an example

players. Accomplishment you are most proud of?

for the younger volleyball

Being named Amboy High School Student of the Month for January 2021. **Favorite quote?** Run Fast, Play Hard. This

is something my dad says to me every time I walk out of the house. It reminds me that even when I want to quit and give up if I keep pushing I will get to my goal. This not only goes for any sport, but



P.O. BOX 515 CN21 \* GRATON, CA 95444

Grocery delivery for disabled & senior citizens - in town only.

**Summer Hours** Monday-Thursday, 7 a.m. - 9 p.m. Friday-Saturday, 7 a.m. – 10 p.m. Sunday, 8 a.m. - 8 p.m.

242 E. Main Street, Amboy IL. 61310

815-857-7020

Now Accepting EBT Link Cards and WIC Amboy Deli Hours Mon-Sat 7 a.m. – 8 p.m. **Sun 8 a.m. – 7 p.m.** 

"But it is a sort of April-weather life that we lead in this world. A little sunshine is generally the prelude to a storm." — William Cowper

Sale Prices Valid April 17-April 27, 2021 - Limited Quantities - While Supplies Last

PRODUCE & WEEKLY SPECIALS

















### **HOT BUYS**













### **WEEKLY SPECIALS**











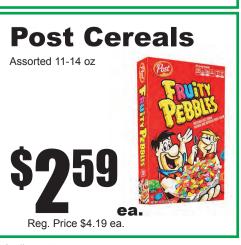














WEDNESDAY, APRIL 21, 2021

#### AMBOY NEWS • SEC B • PAGE 1

### Classified LRE Sell your household items for free. Total value of item must be \$200 or less. (15 words Marketplace

### AMBOY • SUBLETTE • WEST BROOKLYN • LEE CENTER • PAW PAW •

OF SPECIAL USE VARIATION PETITIONS

This is to notify you

that BSW DevCo, LLC,

NOTIFICATION

liability company, has petitioned the Lee County Zoning Board of Appeals, Petition 21-P-1563, for a special use permit to repower subsequently operate a wind farm in Lee County. The repower will be using the existing foundations and towers and will replace the existing nacelles, blades, and pad mount transformers of the Big Sky Wind Project. Certain turbine locations may require foundation excavation based on the results of geotechnical analysis. Some minor trenching may

required to upgrade

collection circuits in

specific locations.

current of the land in the Project Area is Ag-1 Agricultural District and the petitioner desires an Ag-1 Agricultural District/Special zoning and variations for eleven of the turbine locations to be in compliance with the Lee County Zoning Board of Specifically, petitioner requesting permission to decommission the foundation to a new wind turbine generator, which could

The properties affected by this petition are as

be as tall as 460 feet

from the tip of the blade

to the base of the wind

turbine generator.

Turbine: 58 A. Powers and The Charles Thomas Powers 2005 Living Trust, dated August 22, Tax Parcel Identification

Numbers:

400-002. 08-20-35-200-002, 08-20-35-400-003 and 08-20-35-400-004 Turbine Common Location: 2128.16 ft West of Downey Rd and 648.52 ft North of County Rd. 3000 N

08-20-35-

Township: East Grove Legal Description:

All of the Southeast Quarter of Section 35 and all of the West Half of the Northeast Quarter of said Section 35; EXCEPTING 10 acres off the West side thereof, being a strip 10 rods wide and 160 rods long on the West side thereof, said premises in the West Half of the Northeast Quarter of said Section being otherwise described as Lots 1, 2, 3, 4, 5, and 6 of Plat of the Subdivision of the West Half of the Northeast Quarter of said Section 35, reference being had to recorded plat thereof in Book "M" of Deeds, page 627, all of described premises being in Township 19 North, Range 9 East of the Fourth Principal Meridian situated in the County of Lee State of Illinois, THEREFROM a part of the Southeast Quarter

of Section 35, Township

19 North, Range 9 East

of the Fourth Principal

Meridian, Lee County,

described as follows:

Commencing at the

Southeast comer of

said Section 35; thence

West along the South

line of said Section 35,

1420 feet; thence North

and parallel with the

East line of said Section

35. 1620 feet to the point

of beginning; thence

continuing North and

being

Illinois and

of said Section 35, 425 feet; thence West and parallel with the South 250 feet: thence South and parallel with the East line of said Section 35, 425 feet; thence East and parallel with the South line of said Section 35, 250 feet to the point of beginning.

parallel with East line

William Landowner: Howard Ogan, Jr.; Heather Cerne; William Bradlev H. Ogan Tax Parcel Identification 08-20-36-Numbers: 300-011, 08-20-36-300-008, 08-20-36-400-007 and 08-20-36-400-005 Common Location: 1464.97 ft West of Carter Rd. and 1141.42 ft North of Township: East Grove Legal Description: The Southwest Quarter

Southeast Quarter of Section 36: the East Half of the Southwest Quarter of Section 36; the Quarter Southwest Quarter and the South Half of the Northwest Quarter Section 36 all in Township 19 North, Range 9 East of the Fourth Principal Meridian, Lee County, Illinois, **EXCEPTING THEREFROM** following 2 tracts of Tract I: A part of the Southwest Quarter of

19 North, Range 9 East of the Fourth Principal Meridian, described as follows: Beginning at the Southwest corner of said Section 36: thence running North along the Section line a distance of 220 feet; thence East parallel with the South line a distance of 576 feet: thence South parallel with the West line a distance of 220 feet; thence West on the Section line of said Section 36, 576 feet to the point of beginning; Tract 2: Part of the South Half of the South Half of Section 36, Township 19 North, Range 9 East of the Fourth Principal Meridian, commencing Southwest corner of Section 36; thence Easterly along South line of Section 36, 2565.64 feet for a point of beginning; thence continue along line aforementioned 270.00 feet thence Northerly at an angle of 90 degrees 00 minutes 00 seconds measured clockwise 610.00 feet: thence Westerly at an angle of 90 degrees 00 minutes 00 seconds

measured clockwise 270.00 feet: thence Southerly at an angle of 90 degrees 00 minutes 00 seconds measured clockwise 610.00 feet to point of beginning. Variation Request: The Lee County Ordinance requires a setback from property lines of 350 ft.

Turbine: 60 Landowner: Robert A. Powers and The Thomas Charles Powers 2005 Living Trust, dated August 22, 2005 Tax Parcel Identification Numbers: 08-20-35-400-002, 08-20-35-200-

This wind turbine could

be as close as 157 feet

from the property line.

Petitioner is requesting

a 193-foot variation.

002, 08-20-35-400-003 and 08-20-35-400-004 Common Location: 572.08 ft West of Downey Rd and 1373.57 ft North of County Rd. 3000 N Township: East Grove

Legal Description: All of the Southeast

Quarter of Section 35 and all of the West Half of the Northeast Quarter of said Section 35: EXCEPTING 10 acres off the West side thereof, being a strip 10

thereof, said premises in the West Half of the Northeast Quarter of said Section being described otherwise as Lots 1, 2, 3, 4, 5, and 6 of Plat of the Subdivision of the West Half of the Northeast Quarter of said Section 35, reference being had to recorded plat thereof in Book "M" of Deeds, page 627, all of described premises being in Township

19 North, Range 9

East of the Fourth

situated in the County

Meridian

Principal

rods wide and 160 rods

long on the West side

of Lee State of Illinois. **EXCEPTING** THEREFROM a part of the Southeast Quarter of Section 35. Township 19 North, Range 9 East Meridian, Lee County, being described as follows: Commencing at the said Section 35: thence West along the South line of said Section 35. 1420 feet: thence North and parallel with the East line of said Section 35, 1620 feet to the point of beginning; thence continuing North and parallel with East line of said Section 35, 425 feet; thence West and

parallel with the South

line of said Section 35,

250 feet; thence South

and parallel with the

East line of said Section

35. 425 feet: thence

East and parallel with

the South line of said

Section 35, 250 feet to

the point of beginning.

Turbine: 61 Landowner: John L. Cruise and Beatrice A. Tax Parcel Identification

Numbers: 08-20-36-300-007, 08-20-33-400-005. 08-20-33-400-003. 08-20-36-300-006 and 08-20-33-400-004 Turbine Common

705.12 ft East of Downey Rd and 1662.88 ft North of County Rd. 3000 N Township: East Grove Legal Description:

Parcel 1: The East Half of the Southeast Quarter of Section 33 in Township 19 North, Range 9 East of the Fourth Principal Meridian, in Lee County, EXCEPTING Illinois. THEREFROM a part of the East Half of the Southeast Quarter of Section 33. Township

19 North, Range 9 East

of the Fourth Principal Meridian, Lee County, Illinois and described as follows: Commencing at the Southeast comer of said Section 33; thence West along the South line of said Section 33. 300 feet to the point of beginning; thence North and parallel with the East line of said Section 33, 275 feet; thence West and parallel with the South line of said Section 33, 300 feet; thence North and parallel with the East line of said Section

33, 150 feet; thence West and parallel with the South line of said Section 33, 200 feet; thence South and parallel with the East line of said Section 33, 425 feet; thence East along the South line of said Section 33, 500 feet to the point of beginning.

Parcel 2: The Northwest Quarter of the Southwest Quarter of Section 36, in Township 19 North, Range 9 East of the Fourth Principal Meridian, in Lee County, Variation Request: The

Lee County Ordinance requires a setback from property lines of 350 ft. This wind turbine could be as close as 348 feet from the property line. Petitioner is requesting an 2-foot variation.

Turbine: 62 Landowner: William Ogan, Heather Cerne; William Ogan; Bradlev H. Ogan Tax Parcel Identification 08-20-36-300-011, 08-20-36-300-008. 08-20-36-400-007 and 08-20-36-400-005 Turbine Common Location: 2192 ft East of Downey Rd and 1800 ft North of County Rd. 3000 N Township: East Grove Legal Description: The Southwest Quarter Southeast Quarter of Section 36: the East Half of the Southwest Quarter 36: the of Section Southwest Quarter Southwest the Quarter and the South

following 2 tracts of land: Tract I: A part of the Southwest Quarter of Section 36, Township 19 North, Range 9 East of the Fourth Principal follows: Beginning at the Southwest corner of said Section 36: thence running North along the Section line a distance of 220 feet; thence East parallel with the South line a distance of 576 feet; thence South parallel with the West

36 all in Township 19

North, Range 9 East

of the Fourth Principal

Meridian, Lee County,

line a distance of 220 feet; thence West on the Section line of said Section 36, 576 feet to the point of beginning; Tract 2: Part of the South Half of the South Half of Section 36. Township 19 North, Range 9 East Southwest corner of Section 36:

thence Easterly along South line of Section 36, 2565.64 feet for a point of beginning: thence continue along line aforementioned 270.00 feet thence Northerly at an angle of 90 degrees 00 minutes 00 seconds measured clockwise 610.00 feet; thence Westerly at an angle of 90 degrees

00 minutes 00 seconds clockwise measured 270.00 feet; thence Southerly at an angle of 90 degrees 00 minutes 00 seconds measured clockwise 610.00 feet to point of beginning.

Landowner: John L. Cruise and Beatrice A. Tax Parcel Identification Numbers: 08-20-36-300-007, 08-20-33-400-005, 08-20-33-400-003, 08-20-36-300-006 and 08-20-33-400-004 Turbine

Turbine: 63

Common Location: 834.05 West of State Route 26 and 1530.97 ft North of County Rd. 3000 N Township: East Grove Legal Description:

Parcel 1: The East

Half of the Southeast Quarter of Section 33 in Township 19 North, Range 9 East of the Fourth Principal Meridian, in Lee County, Illinois, EXCEPTING THEREFROM a part of the East Half of the Southeast Quarter of

Section 33, Township

19 North, Range 9 East of the Fourth Principal Meridian, Lee County, and Illinois described as follows: Commencing at the Southeast comer of said Section 33; thence West along the South line of said Section 33,

300 feet to the point of beginning; thence parallel North and with the East line of said Section 33, 275 feet; thence West and parallel with the South line of said Section 33,

300 feet; thence North

33. 150 feet: thence The West Half of the West and parallel with Southwest Quarter of the South line of said Section 33, 200 feet: Southeast Quarter of South the Southeast Quarter thence and parallel with the East of Section 34, all in Township 19 line of said Section 33, 425 feet; thence Range the Fourth Principal East along the South line of said Section 33. Meridian, Lee County, 500 feet to the point of Illinois. beginning. Parcel 2: The Northwest of Southwest Quarter of

and parallel with the

East line of said Section

Section 36, in Township 19 North, Range 9 East of the Fourth Principal Meridian, in Lee County, Illinois. Variation Request: The Lee County Ordinance requires a setback from property lines of 350 ft. This wind turbine could be as close as 214 feet Petitioner is requesting a 136-foot variation.

Turbine: 64 Sheridan and Helen P. Sheridan, as Co-Trustees of the Sheridan Farm Property Trust under the Agreement dated the 13th day of July. 2005 Tax Parcel Identification Numbers: 08-20-34-400-008, 08-20-34-400-

010 and 08-20-34-400-011 **Turbine** Common Location: 1547 West of Sheehan Rd and 1634.42 North of County Rd. 3000 N

Township: East Grove Legal Description: All of the Northeast Southeast Quarter of Section 34, EXCEPT said Northeast Quarter Southeast Quarter of Section 34: the East Half of the Southwest Quarter of the Southeast Quarter of said Section 34 and the Southeast Quarter Northwest Quarter of the Southeast Quarter of said Section 34. all in Township 19 North, Range 9 East of the Fourth Principal Meridian in Lee County, Illinois. **EXCEPTING** THEREFROM a part of the East Half of the Southwest Quarter of the Southeast Quarter of Section 34, Township 19 North, Range 9 East of the Fourth Principal Meridian, Lee County, Illinois and described as follows: Commencing at the Southwest corner of the

Southeast Quarter of said Section 34; thence East along the South line of said Section 34, 820 feet to the point of beginning; thence continuing East along the said South line of said Section 34, 300 feet; thence North and parallel with the East line of said Section 34, 200 feet; thence West and parallel with the South line of said Section 34, 300 feet thence South and parallel with the East line of said Section 34. 200 feet to the point of beginning.

Variation Request: The Lee County Ordinance requires a setback from property lines of 350 ft. This wind turbine could be as close as 346 feet from the property line. Petitioner is requesting a 4-foot variation.

Turbine: 66 Landowner: George G. Reuter, as Trustee of the George G. Reuter Revocable Trust and Patricia S. Reuter, as Trustee of the Patricia A. Reuter Revocable Tax Parcel Identification Numbers: 08-20-34-400-007, 08-20-35-300-

004 and 08-20-35-300-

Location: 746.26 ft

East of Sheehan Rd

and 2133.1 ft North of

County Rd. 3000 N

Common

003

Turbine

THEREFROM a part of the Southeast Quarter Southeast Quarter of Section 34. Township 19 North, Range 9 East of the Fourth Principal Meridian. Lee County. Illinois and beina described as follows: Commencing at the Southeast comer said Section 34; thence North along the East line of said Section 34, 600 feet to the point of beginning; thence West and parallel with the South line of said Section 34, 300 feet; North parallel with the East line of said Section 34. 450 feet: thence East and parallel with the South line of said Section 34, 300 feet: thence South along the East line of said Section

Township: East Grove

9 East of

EXCEPTING

Legal Description:

Turbine: 67 Landowner: Carole M. Sutton Tax Parcel Identification Numbers: 200-005, 08-20-36-200-003 and 08-20-36-200-002 Turbine Common Location:

34, 450 feet to the point

of beginning.

West of Carter Rd and 2715.29 ft North of County Rd. 3000 N Township: East Grove Legal Description: The East Half of Section **EXCEPTING** THEREFROM Southwest Quarter of the Southeast Quarter of Section 36 in Township 19 North, Range 9 East of the Fourth Principal Meridian, Lee County, Illinois, ALSO **EXCEPTING** THEREFROM a part of

Township 19 North, Range 9 East of the Fourth Principal Meridian, Lee County, Illinois and being described as follows: Commencing at the Southeast corner of said Section 36, also known as the point of beginning; thence West along the South line of said Section 36, 800 feet; thence North and parallel with the East line of said Section 36, 300 feet; thence East and parallel with the South line of said Section 36, 800 feet to the East line of said Section 36; thence South along the said East line of said Section 36, 300 feet to the point

Turbine: 68 Landowner: Carole M. Sutton Tax Parcel Identification Numbers: 08-20-36-200-005, 08-20-36-200-003 and 08-20-36-200-Common Turbine Location: 2374.89 ft West of Carter Rd and

2701.13 ft North of

County Rd. 3000 N

Township: East Grove

of beginning.

Legal Description: The East Half of Section **EXCEPTING** THEREFROM Southwest Quarter of the Southeast Quarter of Section 36 in Township 19 North, Range 9 East of the Fourth Principal Meridian, Lee County, Illinois, ALSO EXCEPTING THEREFROM a part of the Southeast Quarter of the Southeast Quarter of Section 36, Township 19 North,

Range 9 East of

the Fourth Principal

Meridian, Lee County,

described as follows:

Illinois and

being

Tax Parcel Identification known as the point of beginning: thence West Numbers: along the South line of said Section 36, 800 feet; thence North and parallel with the East line of said Section 36, 300 feet; thence East and parallel with the South line of said Section 36, 800 feet to the East line of said Section 36; thence South along the said East line of said Section 36, 300 feet to the point of beginning. Variation Request: The Lee County Ordinance requires a setback from property lines of 350 ft. This wind turbine could be as close as 234 feet from the property line. Petitioner is requesting a 116-foot variation.

Commencing at the

Southeast corner of

said Section 36, also

Landowner: Amy Funderberg and Eric Tax Parcel Identification Numbers: 13-21-31-100-006, 13-21-31-100-005 and 13-21-31-300-Common **Turbine** 743.83 ft Location: East of Carter Rd and 1890.81ft South of St. Marys Rd Township: May Legal Description: The South Half of the Northwest Quarter of Section 31 and the North Half of the Southwest Quarter of Section

31, all in Township 19

Turbine: 69

North, Range 10 East of the Fourth Principal Meridian, Lee County, Illinois. **EXCEPTING** THEREFROM a part of the North Half of the Southwest Quarter of Section 31, Township 19 North, Range 10 East of the Fourth Principal Meridian, Lee County, Illinois and being described as follows: Commencing at the West corner of said Section 31; thence East and parallel with Section 31, 70 feet to the Southeast Quarter the point of beginning; East and parallel with Quarter of Section 36, the South line of said Section 31, 430 feet; thence South and parallel with the West line of said Section 31, 230 feet; thence West and parallel with the South line of said Section 31, 430 feet; thence North and parallel with the West line of said Section 31, 230 feet to the point of

beginning.

Turbine: 70 Landowner: Diane K. Blaine, as Trustee under the provisions of a Declaration of Trust designated as the Diane K. Blaine Trust dated October 1, 2008 Tax Parcel Identification Numbers: 08-20-26-300-009, 08-20-36-100-004, 08-20-26-300-010 and 08-20-36-100-003 Turbine Common Location: 1727 ft East of Downey Rd and 4238.37 ft North of County Rd. 3000 N Township: East Grove Legal Description: Parcel 1: The South Half of the Southwest Quarter of Section 26, Township 19 North, Range 9 East of the Fourth Principal Meridian, Lee County, Parcel 2: The North Half of the Northwest Quarter of Section 36, Township 19 North, Range 9 East of the Fourth Principal Meridian, Lee County, Illinois. Variation Request: The

a 57-foot variation.

200-005. 08-20-36-200-003 and 08-20-36-200-002 West of Carter Rd and 4569.47 ft North of County Rd 3000 N Township: East Grove The East Half of Section **EXCEPTING** THEREFROM Southwest Quarter of the Southeast Quarter of Section 36 in Township 19 North, Range 9 East of the Fourth Meridian, County,

Landowner: Carole M

Sutton

THEREFROM a part of the Southeast Quarter Quarter of Section 36 Township 19 North, Range 9 East of the Fourth Principal Meridian, Lee County, described as follows: Commencing at the Southeast corner of known as the point of beginning; thence West along the South line of said Section 36, 800 feet; thence North and parallel with the East line of said Section 36. 300 feet: thence East and parallel with the South line of said to the East line of said Section 36: thence South along the said East line of said Section 36, 300 feet to the point of beginning. Turbine: 72

Landowner: Peggy K. Tax Parcel Identification Numbers: 08-20-34-200-003, 08-20-34-200-012 and 08-20-34-200-Common **Turbine** 

Location: 683.13 ft West of Sheehan Rd and 588.5 ft South of Easy Rd the South line of said Township: East Grove Legal Description: Parcel 1: The Northeast Northeast Quarter of Section 34, Township 19 North, Range 9 East of the Fourth Principal Meridian in Lee County, Illinois, excepting the following: Beginning at

the Northeast corner of

said Section 34, thence West along the North line of said Section 34 a distance of 293.0 feet, thence South parallel with the East line of said Section 34 a distance of 170.7 feet; thence East parallel with the North line of said Section 34 a distance of 293.0 feet to the East line of Section 34; thence North along said East line 170.7 feet to the point of beginning, in Lee County, Illinois. Parcel Southeast Quarter of the Northeast Quarter of Section 34, Township 19 North, Range 9 East of the Fourth Meridian, Principal all in Lee County, Illinois, EXCEPTING THEREFROM a part of the Southeast Quarter of the Northeast Quarter of Section 34, Township 19 North, Range 9 East of the Fourth Principal Meridian, Lee County, Illinois and being described as

The

follows: Commencing at the East corner of said Section 34; thence North along the East line of said Section 34, 540 feet; thence West and parallel to the North line of said Section 34, 50 feet to the point of beginning; thence continue West and parallel with the North Lee County Ordinance requires a setback from line of said Section 34, property lines of 350 ft. 845 feet: thence North This wind turbine could and parallel with the be as close as 293 feet East line of said Section from the property line. 34, 250 feet; thence Petitioner is requesting East and parallel with the North line of said

Section 34, 845 feet;

South

thence

PAGE 2 • SEC B • AMBOY NEWS WEDNESDAY, APRIL 21, 2021

### Classified IRE Sell your household items for free. Total value of item must be \$200 or less. (15 words - one week - 7 publications - price must be listed) Marketplace

### AMBOY • SUBLETTE • WEST BROOKLYN • LEE CENTER • PAW PAW •

line of said Section 34, 250 feet to the point of

Diane

Turbine: 73

Landowner:

K. Blaine, as Trustee under the provisions of a Declaration of Trust designated Diane K. Blaine Trust dated October 1, 2008 Tax Parcel Identification 300-009, 08-20-36-100-004. 08-20-26-300-010 and 08-20-36-100-003 Location: East of Sheehan Rd and 4275.25 ft South of Todd Rd.

Legal Description: Parcel 1: The South Half of the Southwest Quarter of Section 26, Township 19 North,

Range 9 East of

the Fourth Principal

Township: East Grove

Meridian, Lee County, Illinois. Parcel 2: The North Half of the Northwest Quarter of Section 36, Township 19 North, Range 9 East of the Fourth Principal Meridian, Lee County,

Illinois.

Variation Request: The Lee County Ordinance requires a setback from property lines of 350 ft. This wind turbine could be as close as 319 feet from the property line. Petitioner is requesting a 31-foot variation.

Partnership Tax Parcel Identification 08-20-25-Numbers: 300-002, 08-20-25-300-003 and 08-20-25-300-

Common

511.28 ft

Turbine: 74

Turbine

Location:

and 4088.64 ft South of Todd Rd. Township: East Grove Legal Description: The Southwest Quarter of Section 25, Township

East of Downey Rd

of the Fourth Principal Meridian, Lee County,

Turbine: 75

Brian Landowner: D. Blaine and Blaine Investments, L.P. Tax Parcel Identification Numbers: 08-20-36-300-006 and 08-20-36-300-007 Turbine

Common Location: 2290.09 ft East of Sheehan Rd and 3094.51 ft South of Todd Rd. Township: East Grove

Legal Description: The South Half of the Northwest Quarter:

the North half of the Southwest Quarter and the Northwest Quarter the Southeast Quarter all in Section 26. Township North, Range 9 East of the Fourth Principal Meridian, Lee County, Illinois.

EXCEPTING THEREFROM the described parcel being a part of the Northwest Quarter of Section 26, Township and Range aforesaid: commencing at the Northwest comer of

said Section 26, thence South along the West line of said Section 26 a distance of 1330.5 feet to a point of beginning, said point being located on the North line of the South Half of the Northwest Quarter of said Section 26, thence East along said North line a distance of 444 feet, thence South parallel with the West line of the South Half of the Northwest Quarter of said Section 26 a distance of 325 feet, thence West parallel with the North line of the South Half of the Northwest Quarter

of said Section 26 a

distance of 444 feet

to the West line of

the South Half of the

Northwest Quarter of

North on said West line a distance of 325 feet to the point of beginning, all in Lee County, Turbine: 76

D. Blaine and Blaine

Tax Parcel Identification

Landowner:

Investments, L.P.

08-20-36-Numbers: 300-006 and 08-20-36-300-007 Turbine Common Location: East of Sheehan Rd and 3164.98 ft South of Todd Rd. Township: East Grove Legal Description: The South Half of the Northwest Quarter: the North half of the Southwest Quarter and the Northwest Quarter the Southeast Quarter all in Section Township North, Range 9 East of the Fourth Principal Meridian. Lee County. Illinois.

EXCEPTING

the

THEREFROM

described parcel being a part of the Northwest Quarter of Section 26, Township and Range aforesaid: commencing at the Northwest comer of said Section 26, thence South along the West line of said Section 26 a distance of 1330.5 feet to a point of beginning, said point being located on the North line of the South Half of the Northwest Quarter of said Section 26, thence East along said North line a distance of 444 parallel with the West line of the South Half of the Northwest Quarter of said Section 26 a distance of 325 feet, thence West parallel with the North line of the South Half of the Northwest Quarter of said Section 26 a distance of 444 feet to the West line of the South Half of the Northwest Quarter of said Section 26, thence 19 North, Range 9 East North on said West line a distance of 325 feet to the point of beginning, all in Lee County,

> Turbine: 77 Landowner: Henry W. Nichols and Coleta **Nichols** Tax Parcel Identification Numbers: 13-21-31-400-003, 13-21-31-200-003 and 13-21-31-400-

Common Turbine Location: 3418.63 ft East of Carter Rd and 530.07 North of County Rd. 3000 N Township: May

Legal Description: Parcel 1: The West Half of the Northeast Quarter of Section 31, Township 19 North, Range 10 East of the Fourth Principal Meridian, Lee County, Illinois. Parcel 2: The East Half

of the Northeast Quarter of Section 31, Township 19 North, Range 10 East of the Fourth Principal Meridian, Lee County, Illinois. Parcel 3: The Southeast

Quarter of Section 31, Township 19 North, Range 10 East of the Fourth Principal Meridian, Lee County, Illinois, EXCEPTING THEREFROM a part of the Southeast Quarter of Section 31, Township 19 North, Range 10 East of the Fourth Principal Meridian, Lee County, Illinois and being described as follows: Commencing at the Southwest corner of the Southeast Quarter of said Section 31: thence East along the South line of said Section 31, 1070 feet to the point of beginning; thence continuing East along the said South line of said Section 31, 250 feet; thence North and parallel with the East line of said Section

31. 400 feet: thence

West and parallel with

said Section 26, thence the South line of said

South parallel with the East line of said Section 31, 400 feet to the point of Turbine: 78

Landowner: Henry W. **Nichols** Tax Parcel Identification Numbers: 13-21-31-400-003, 13-21-31-200-003 and 13-21-31-400-002 Turbine Common Location: 4646.51 ft East of Carter Rd and 2571.75 North of County Rd. 3000 N Township: May Legal Description: Parcel 1: The West Half of the Northeast Quarter of Section 31. Township 19 North, Range 10 East of the Fourth Principal Meridian, Lee County, Illinois. Parcel 2: The East Half of the Northeast Quarter of Section 31, Township 19 North, Range 10 East of the Fourth Principal Meridian, Lee County Illinois

Parcel 3: The Southeast

Quarter of Section 31,

Township 19 North,

Range 10 East of

the Fourth Principal

Meridian, Lee County,

the Southeast Quarter of Section 31. Township 19 North, Range 10 East of the Fourth Principal Meridian, Lee County, Illinois and described as being follows: Commencing corner of the Southeast Quarter of said Section 31: thence East along the South line of said Section 31, 1070 feet to the point of beginning; thence continuing East along the said South line of said Section 31, 250 feet: thence North and parallel with the East line of said Section 31. 400 feet: thence

West and parallel with

the South line of said

Section 31, 250 feet;

South

and

thence

line of said Section 31, 400 feet to the point of beginning. Turbine: 79 Landowner: Leroy H. Klein, as Trustee of the Leroy H. Klein Revocable Trust dated August 30, 2010, and Laverne M. Klein, as Trustee of the Laverne M. Klein Revocable Trust dated August . 2010 Tax Parcel Identification Numbers: 13-21-32-

200-005, 13-21-32-200-003 and 13-21-32-200-Turbine Common Location: 2480.51 ft

West of Van Orin Rd and 1240.8 South of St. Mary's Rd. Township: May Legal Description:

Parcel 1: The East Half of the Northeast Quarter of Section 32, Township 19 North, Range 10 East of the Fourth Principal Meridian, Lee County, Illinois.

Parcel 2: The West

Half of the Northeast

Quarter of Section 32, Township 19 North, Range 10 East of the Fourth Principal Meridian, Lee County, **EXCEPTING** THEREFROM a part of the West Half of the Northeast Quarter of Section 32, Township 19 North, Range 10 East of the Fourth

thence South and

parallel with the East

line of said Section

32, 300 feet; thence

West and parallel

Principal Meridian, Lee County, Illinois and being described as follows: Commencing at the North corner of said Section 32: thence East along the North line of said Section 32, 820 feet to the point of beginning; thence continuing East along said North line of said Section 32, 250 feet; thence continue along

said Section 32, 250 feet thence North and parallel with the East line of said Section 32, beginning, Parcel 3: The Fast Half of the Northwest Quarter of Section 32,

Township 19 North,

Range 10 East of

the Fourth Principal

Meridian, EXCEPTING THEREFROM commencing at the Northeast corner of Northwest Quarter of Section 32; thence Westerly along North Northwest Section Quarter of 32. 766.97 feet for a point of beginning; aforementioned 550.0 feet to Northwest corner of East Half of Northwest Quarter of Southerly at an angle of 90°12'l2" measured clockwise 400.00 feet along West line of East Half of Northwest Quarter of 32: thence Easterly at an angle of 89°47'48"

clockwise

measured

feet;

Northerly at an angle

of 90° 12'12" measured

clockwise 400.00 feet to

point of beginning, all in

**EXCEPTING** Lee County, Illinois. THEREFROM a part of Turbine: 80 Landowner: Lerov H. Klein, as Trustee of the Leroy H. Klein Revocable Trust dated August 30, 2010, and Laverne M. Klein, as Trustee of the Laverne M. Klein Revocable Trust dated August Tax Parcel Identification 13-21-32-

003 and 13-21-32-200-Turbine Common Location: 537ft West of Van Orin Rd and 2068.93 ft South of St. Marv's Rd Township: May

Legal Description: Parcel 1: The East Half of the Northeast Quarter parallel with the East of Section 32, Township 19 North, Range 10 East of the Fourth Principal Meridian, Lee County, Illinois, Parcel 2: The West Half of the Northeast Quarter of Section 32,

> Township 19 North, Range 10 East of the Fourth Principal Meridian, Lee County, EXCEPTING THEREFROM a part of the West Half of the Northeast Quarter of Section 32, Township 19 North, Range 10 East of the Fourth Principal Meridian, Lee County, Illinois and being described as

follows: Commencing at the North corner of said Section 32: thence East along the North line of said Section 32, 820 feet to the point of beginning; thence continuing East along said North line of said Section 32, 250 feet; thence South parallel with the East

line of said Section 32, 300 feet; thence parallel West and with the North line of said Section 32, 250 feet thence North and parallel with the East line of said Section 32, 300 feet to the point of beginning, Parcel 3: The East

Half of the Northwest Quarter of Section 32, Township 19 North, Range 10 East of the Fourth Principal Meridian, EXCEPTING THEREFROM commencing at the Northeast corner of Northwest Quarter of Section 32; thence Westerly along North line of Northwest Quarter of Section 32, 766.97 feet for a point of beginning;

aforementioned

550.0 feet to Northwest

corner of East Half of

Northwest Quarter of

ALSO

Meridian, Lee County, clockwise 400.00 feet Illinois along West line of East Half of Northwest 32; thence Easterly at an angle of 89°47'48" clockwise measured 550.0 feet; Northerly at an angle of 90° 12'12" measured clockwise 400.00 feet to point of beginning, all in thence North Lee County, Illinois. Turbine: 81 Landowner: Henry W.

Nichols and Coleta

Tax Parcel Identification

400-003. 13-21-31-200-

003 and 13-21-31-400-

13-21-31-

Nichols

Numbers:

Southerly at an angle

of 90°12'l2" measured

Location: 3814.48 ft East of Carter Rd and 1443.77 ft South of St. Mary's Rd Township: May Legal Description: Parcel 1: The West Half of the Northeast Quarter of Section 31, Township 19 North, Range 10 East of the Fourth

Principal Meridian, Lee County, Illinois. Parcel 2: The East Half of the Northeast Quarter of Section 31, Township 19 North, Range 10 East of the Fourth Principal Meridian, Lee County, Illinois. Parcel 3: The Southeast

Quarter of Section 31. Township 19 North, the Fourth Principal Meridian, Lee County, **EXCEPTING** Illinois. THEREFROM a part of the Southeast Quarter of Section 31. Township 19 North, Range 10 East of the Fourth Principal Meridian, Lee County, being described as follows: Commencing Southwest corner of the Southeast Quarter of said Section 31; thence East along the South line of said Section 31, 1070 feet to the point of beginning; thence continuing East line of said Section 31, 250 feet; thence North

and parallel with the

East line of said Section

31, 400 feet; thence

West and parallel with

the South line of said

Section 31, 250 feet;

thence South

400 feet to the point of beginning. Turbine: 83 William Landowner: F. Anderson, Jr., Lois Anderson, and William F. Anderson, III, Trustees under the William F. and Lois M. Anderson Living Trust dated November 9, 2012

Tax Parcel Identification Numbers: 08-20-34-300-004 and 08-20-34-300-005

Common Location: 694.49 ft East of State Rte 26 and 1551.12 ft North of County Rd. 3000 N Township: East Grove Legal Description: The Southwest Quarter of the Northwest Quarter of Section 34;

the Southwest Quarter of Section 34; the Northeast Quarter of the Northwest Quarter of the Southeast Quarter of Section 34; and the West One Half of the West One Half of the Southeast Quarter of Section 34, EXCEPTING a tract of land described as follows: Commencing at the Southwest corner of said Southeast Quarter, thence North 20 rods, thence East 40 rods, thence South 20 rods. thence West 40 rods to the place of beginning, all in Township 19 North, Range East of the Fourth Principal Meridian, Lee County, Illinois,

EXCEPTING

of Section 34, Township the last described

THEREFROM a part of

the Southwest Quarter

Section 32; thence 19 North, Range 9 East course, a distance of

described as follows: Commencing at the Southwest Quarter of said Section 34: thence West along the South 34, approximately 900 feet to the centerline of Anderson

and

being

Southwest

road, 600 feet to the point of beginning; thence continuing North along said centerline of road, 400 feet; thence parallel with the South line of said Section 34,300 feet; thence South and parallel with the West line of said Section 34, 400 feet thence East and parallel with the South line of said Section 34,

the point of beginning. Landowner: D. Blaine, as Trustee of the Clarence D. Blaine Declaration of Trust dated the 18th day of December, 2000, and Marilyn Ann Blaine, as Trustee of the Marilyn Ann Blaine Declaration of Trust dated the 18th day of December, 2000 Tax Parcel Identification Numbers: 13-21-30-300-008, 13-21-15-300-005, 13-21-15-100-002 13-21-15-300-006, 13-21-30-300-006, 13-21-

30-300-007 and 13-21-

Location: 1834.68 ft East of Carter Rd and 607.66 ft North of St. Marv's Rd Township: May Legal Description: Parcel 1: The North Half of the Southwest Southeast Quarter of the Southwest Quarter of Section 30 all in Township 19 North, Range 10 East of along the said South the Fourth Principal Meridian, EXCEPTING THEREFROM part of

the Southwest Quarter

of Section 30, Township

19 North, Range 10

East of the Fourth

Principal Meridian,

Lee County, Illinois, parallel with the East described as follows, to-wit: Beginning at the line of said Section 31. Southwest comer of the Northwest Quarter of the Southwest Quarter of said Section 30; thence Easterly, along the South line thereof, a distance of 767.63 feet thence Northeasterly at an angle of 112 degrees 27 minutes 13 seconds as measured clockwise from the last described course, a distance of 131.77 feet: thence Northerly.

at an angle of 155 degrees 54 minutes 19 seconds as measured clockwise from the last described course. a distance of 272.71 fret; thence Northwesterly, at an angle of 116 degrees 57 minutes 14 seconds as measured clockwise from the last described course, a distance of 103.64 feet; thence Northerly, at an angle of 111 degrees 59 minutes 47 seconds as measured counterclockwise from the last described course, a distance of 283.47 feet; thence Northwesterly, at an angle of 100 degrees minutes seconds as measured clockwise from the

last described course, a distance of 419.98 feet; thence Southerly, at an angle of 73 degrees 49 minutes 01 seconds, as measured clockwise from the last described course, a distance of 448.26 feet; thence Westerly, at an angle of 92 degrees 19 minutes 46 seconds as measured

counterclockwise from

said West line, at an angle of 94 degrees 41 minutes 21 seconds as clockwise measured from the last described distance of 345.25 feet to the point of beginning, all situated in Lee County, along Illinois. the said centerline of Parcel 2: The Southeast Quarter of the Northwest Quarter of Section 15 and the Southwest Quarter of Section 15, all in Township 19 North, Range 10 East of the Fourth Principal Meridian, Lee County, Illinois. EXCEPTING THEREFROM a part of the East Half of the Southwest Quarter of Section 15, Township 19 North, Range 10 East of the Fourth 300 feet more or less to Principal Meridian, Lee County, Illinois and being described as Commencing follows: at the South corner of said Section 15; thence West along the South

line of said Section 15. 750 feet; thence North and parallel with the East line of said Section 15, 100 feet to the point of beginning; thence continuing North and parallel with the East line of said Section 15, 2200 feet; thence West and parallel with the South line of said Section 15, 475 feet thence South along the East line of said Section 15. 2200 feet: thence East and parallel with the South line of said Section 15, 475 feet to the point of beginning. Turbine: 85

Landowner: Dennis J. Bickett, as Trustee of the Dennis J. Bickett Trust under Declaration of Trust dated January 4, 2013, and Lori J. Bickett, as Trustee of the Lori L. Bickett Trust under Declaration of Trust dated January 4, Tax Parcel Identification of Section 29, Township Numbers: 13-21-28-200-003, 13-21-28-200the Northwest Quarter of 004, 13-21-28-400-006 and 13-21-28-400-005 Turbine Common Location: 1354.22 ft West of Kessel Rd and 910.49 ft North of St. Mary's Rd Township: May Legal Description: The Southeast Quarter and the East Half of the Northeast Quarter of Section 28, Township 19 North, Range 10 East of the Fourth Principal Meridian, Lee County, Illinois, EXCEPTING THEREFROM a part of the Southeast Quarter of the Southeast Quarter of Section 28, Township 19 North, Range 10 East of the Fourth Principal Meridian, Lee County, Illinois and being described as follows: Commencing at the Southeast corner of said Section 28 also known as the point of beginning; thence West along the South line of said Section 28, 400 feet; thence North and parallel with the East line of said Section 28, 240 feet: thence East and parallel with the South line of said

Section 28, 400 feet; thence South along the East line of said Section 28, 240 let to the point of beginning. Turbine: 86 Landowner: Martin A. Montavon, as Trustee under the provisions of a Declaration of Trust designated as the Martin A. Montavon Trust dated February 25, 2016, and Lynn E. Montavon, as Trustee under the provisions of a Declaration of Trust designated as the Lynn E. Montavon Trust dated February 25, Tax Parcel Identification Numbers: 13-21-29-

Location: on the West line of said East of Morgan Rd and Quarter: thence Southerly, along 1147.56 ft North of St. Mary's Rd Legal Description: Parcel 1: The South Half of the Northwest Quarter Southwest Quarter of Section 29, Township 19 North, Range 10. East of the Fourth Principal Meridian, situated in the County of Lee in the State of Illinois. Parcel 2: The North

Half of the Northwest Quarter Southwest Quarter of Section 29. Township 19 North, Range 10 Principal situated in the County of Lee in the State of Illinois. Parcel Half of the Southwest Quarter and the North Half of the Southwest Quarter Southwest Quarter of Section 29. Township 19 North, Range 10 East of the Fourth Principal situated in the County of Lee in the State of Illinois. Parcel 4: The South

Meridian,

Meridian.

Southwest Quarter of Section 29, Township 19 North, Range 10 East of the Fourth Principal Meridian, situated in the County of Lee in the State of Illinois. Turbine: 87

Quarter

Half of the Southwest

Landowner: Bushman and Norma J. Bushman Tax Parcel Identification Numbers: 400-003 Turbine Common

Location: West of Van Orin Rd and 1185.72 ft North of St. Mary's Rd Township: May Legal Description: The Southeast Quarter 19 North, Range 10 East of the Fourth Principal Meridian, Lee County, Illinois. EXCEPTING

THEREFROM a part of the Southeast Quarter of Section 29, Township 19 North, Range 10 East of the Fourth Principal Meridian, Lee County, Illinois and being described as follows: Commencing at the Southeast corner of said Section 29; thence West along the South line of said Section 29, 350 feet to the point of beginning; thence North and parallel with the East line of said Section 29. 350 feet; thence West and parallel with the South line of said Section 29, 400 feet; thence South and parallel with the East line of said Section 29, 350 feet to the South line of said Section 29; thence East along the

the point of beginning. Turbine: 88 Cardot Landowner: Family Limited Partnership Tax Parcel Identification Numbers: 13-21-22-

Common

said South line of said

Section 29, 400 feet to

300-004, 13-21-22-300-003, 13-21-27-100-004, 13-21-27-100-005, 13-21-27-300-006 and 13-21-27-300-007 Turbine

Location: 2036.62 ft East of Kessel Rd and 1789.26 ft North of St. Marv's Rd

Township: May Legal Description: Parcel 1: The West Half of the Southwest Quarter of Section 22. Township 19 North, Range 10 East of the Fourth Principal Meridian, Lee County, Illinois. Parcel 2: The Northwest

Quarter of Section 27

and the North Half of the Southwest Quarter of said Section 27. all 300-007 and 13-21-29in Township 19 North, Range 10 East of

WEDNESDAY, APRIL 21, 2021 AMBOY NEWS • SEC B • PAGE 3

### Classified IRE Sell your household items for free. Total value of item must be \$200 or less. (15 words - one week - 7 publications - price must be listed) Marketplace

### AMBOY • SUBLETTE • WEST BROOKLYN • LEE CENTER • PAW PAW •

295.91

301.31 feet:

West 602.99

Lee County, Illinois.

Turbine: 96

feet

of Section 27, Township 19 North, Range 10 East of the Fourth Principal Meridian bounded and described as follows: Northwest corner of the Northwest Quarter of Section 27: thence North 89 degrees 27 minutes 03 seconds East along the North line of said Section, a distance of 808.79 feet to the Point of Beginning hereinafter described tract of land; thence South 00 degrees 32 minutes 56 seconds East a distance 456.87 feet; thence North 89 degrees 27 minutes 03 seconds East, a distance of North 00 degrees 32 minutes 56 seconds West a distance of 456.87 feet thence **ALSO** South 89 degrees 27 minutes 03 seconds West, along the North line of said Section. a distance of 476.72 feet to the Point of Beginning, all situated in Lee County, Illinois. Landowner: Dennis J Bickett, as Trustee of the Dennis J. Bickett

Meridian. EXCEPTING

THEREFROM part of

the Northwest Quarter

Trust under Declaration 4, 2013, and Lori J. Bickett, as Trustee of the Lori L. Bickett Trust under Declaration of Trust dated January 4, Tax Parcel Identification Numbers: 200-003, 13-21-28-200-

004, 13-21-28-400-006

and 13-21-28-400-005 Common Location: 1982.67 ft West of Kessel Rd and 2013.37 ft North of St. Mary's Rd Township: May Legal Description: The Southeast Quarter

and the East Half of the Northeast Quarter of Bickett and Marian E. Section 28, Township 19 Bickett, as Trustees of North, Range 10 East of the Fourth Principal Meridian, Lee County, Illinois. **EXCEPTING** THEREFROM a part of the Southeast Quarter the Southeast Quarter of Section 28, Township 19 North, Range 10 East of the Fourth Principal Meridian, Lee County, and described as follows: Commencing at the Southeast corner of said Section 28 also known as the point of beginning; thence West along the South line of said Section 28, 400 feet; thence North and parallel with the East line of said Section 28. 240 feet: thence

East line of said Section 28, 240 let to the point of beginning. Turbine: 90 Landowner: John P. Bickett and Marian E. Bickett, as Trustees of the Marian E. Bickett Revocable Trust under Agreement dated January 25, 2012, and John P. Bickett and Marian E. Bickett, as Trustees of the John P. Bickett Revocable Trust under Agreement dated January 25, 2012 Tax Parcel Identification Numbers:

East and parallel with

the South line of said

Section 28, 400 feet;

thence South along the

13-21-28-100-005, 13-21-28-100-006, 13-21-28-300-007 and 13-21-28-300-004 Turbine Common Location: 1703.64 ft East of Van Orin Rd and 2043.98 ft North of St. Mary's Rd Township: May

Legal Description:

the Northwest Quarter

of Section 28, all in

Township 19 North,

Range 10 East of

Northerly, The Southwest Quarter of Section 28 and the Southwest Quarter of

of Section 28, Township East of the Fourth Principal Meridian. Lee County, Illinois, described as follows, Beginning at a point on the West line of the Southwest Quarter of said Section 28, said point being 829.00 feet North of the Southwest corner thereof; thence along Northerly, said West distance of 218.18 feet; thence Easterly perpendicular to the last described course. a distance of 199.65 feet: thence Southerly, perpendicular to the last described course. a distance of 218.18 feet: thence Westerly, perpendicular to the last described course, a distance of 199.65 feet to the point of beginning EXCEPTING THEREFROM a part of the Northwest Quarter the Southwest Quarter of Section 28. Township 19 North, Range 10 East of the Fourth Principal Meridian, Lee County, and being described as follows: Commencing at the West corner of said Section 28: thence South along the West line of said Section 28, 470 feet to the point of beginning; thence continuing South along said West line of said Section 28, 400 feet; thence East and parallel with the South line of said Section 28, 440 feet; thence North and parallel with the West line of said Section 28. 400 feet: thence West and parallel with the South line of said

**EXCEPTING** 

THEREFROM part of

the Southwest Quarter

Turbine: 92 Landowner: John P. the Marian E. Bickett Revocable Trust under Agreement dated January 25, 2012, and John P. Bickett and Marian E. Bickett, as Trustees of the John P. Bickett Revocable Trust January 25, 2012 Numbers: 100-005, 13-21-28-100-

Section 28, 440 feet to

the point of beginning.

under Agreement dated Tax Parcel Identification 13-21-28-006, 13-21-28-300-007 and 13-21-28-300-004 Turbine Common Location: 701.99 ft East of Van Orin Rd and 1966.8 ft South of Todd

Township: May Legal Description: The Southwest Quarter of Section 28 and the Southwest Quarter of the Northwest Quarter of Section 28, all in Township 19 North, Range 10 East of the Fourth Principal Meridian, Lee County, Illinois, EXCEPTING THEREFROM part of the Southwest Quarter of Section 28, Township 19 North, Range 10 East of the Fourth Meridian, Principal Lee County, Illinois, described as follows, to-wit:

Beginning at a point on the West line of the Southwest Quarter of said Section 28, said point being 829.00 feet North of the Southwest corner thereof; thence along said West line. a distance of 218.18 feet; thence Easterly perpendicular to the last described course, a distance of 199.65 feet; thence Southerly, perpendicular to the last described course, a distance of 218.18 feet; thence Westerly, perpendicular to the last described course, a distance of 199.65 feet

to the point of beginning,

THEREFROM a part of

EXCEPTING

ALSO

the Fourth Principal the Northwest Quarter

Range 10 East of the Fourth Principal Meridian, Lee County, Illinois and being described as follows: Commencing at the West corner of said Section 28; thence South along the West line of said Section 28. 470 feet to the point of beginning; thence continuing South along said West line of said Section 28, 400 feet: thence East and parallel with the South line of said Section 28, 440 feet; thence North and parallel with the West line of said Section 28, 400 feet; thence West and parallel with the South line of said Section 28, 440 feet to the point of beginning.

Quarter of Section 28.

North.

Township 19

Turbine: 93 Landowner: Dennis J. Bickett, as Trustee of the Dennis J. Bickett Trust under Declaration of Trust dated January 4. 2013. and Lori J. Bickett, as Trustee of the Lori L. Bickett Trust under Declaration of Trust dated January 4, Tax Parcel Identification 200-003, 13-21-28-200-004, 13-21-28-400-006 and 13-21-28-400-005 Turbine Common Location: 732.17 ft West of Kessel Rd and

1609.29 ft South of Todd Rd Township: May Legal Description: The Southeast Quarter and the East Half of the Northeast Quarter of Section 28, Township 19 North, Range 10 East of the Fourth Principal

Meridian, Lee County,

THEREFROM a part of

EXCEPTING

Illinois.

the Southeast Quarter Southeast the Quarter of Section 28. Township 19 North. Range 10 East of Fourth Principal Meridian, Lee County, Illinois and being described as follows: Commencing at the Southeast corner of said Section 28 also known as the point of beginning; thence West along the South line of said Section 28, 400 feet; thence North and parallel with the East

line of said Section

28, 240 feet: thence

East and parallel with

the South line of said

Section 28, 400 feet:

thence South along the

East line of said Section 28, 240 let to the point of beginning. Turbine: 94 Landowner: Cardot Limited Partnership Tax Parcel Identification Numbers: 13-21-22-300-004, 13-21-22-300-003, 13-21-27-100-004, 13-21-27-100-005, 13-21-27-300-006 and 13-

21-27-300-007 Common Location: 1655.27ft East of Kessel Rd and 1498.81 ft South of Todd Rd Township: May Legal Description: Parcel 1: The West Half of the Southwest Quarter of Section 22, Township 19 North, Range 10 East of the Fourth Principal Meridian, Lee County, Parcel 2: The Northwest Quarter of Section 27 and the North Half of the Southwest Quarter of said Section 27, all in Township 19 North, Range 10 East of

the Fourth Principal

Meridian, EXCEPTING

THEREFROM part of

the Northwest Quarter

of Section 27, Township

19 North, Range 10 East

of the Fourth Principal

Meridian bounded and

described as follows:

Commencing at the

Northwest corner of

the Northwest Quarter

of Section 27; thence

a distance of 808.79 Beainnina the hereinafter described tract of land: thence South 00 degrees 32 minutes 56 seconds East a distance of 456.87 feet: thence North 89 degrees 27 minutes 03 476.72 feet; thence North 00 degrees 32 minutes 56 seconds West a distance of 456.87 feet thence South 89 degrees 27 minutes 03 seconds West, along the North a distance of 476.72 feet to the Point of Beginning, all situated in Lee County, Illinois. Clarence Landowner: D. Blaine, as Trustee of the Clarence D. Blaine

minutes 03 seconds

East along the North

line of said Section,

Declaration of Trust dated the 18th day of December, 2000, and Marilyn Ann Blaine, as Trustee of the Marilyn Ann Blaine Declaration of Trust dated the 18th day of December, 2000; Blaine Investments. L.P.; Brian D. Blaine and Amanda M. Blaine Tax Parcel Identification Numbers: 08-20-25-400-011. 08-20-25-200-004, 08-20-25-400-007, 08-20-25-200-003, 08-20-25-400-008 and 08-20-25-400-010 Common Location: 608.72 ft

West of Carter Rd and 575.86 ft South of Todd Township: East Grove Legal Description: of the Northeast Quarter and the North Half of the Southeast Quarter

of Section 25, Township 19 North, Range 9 East of the Fourth Principal Meridian, EXCEPTING THEREFROM: A part of the North Half of the Southeast Quarter of Section 25, Township 19 North, Range 9 East of the Fourth Principal Meridian bounded and

described as follows: Commencing at the Southeast corner of Section 25; thence (assumed direction) along East Southeast line of Quarter of Section 25, a distance of 1,674.92 feet for a point of beginning; thence South 89°35'04" West 360.76 feet; thence North 45°52'57" West 181.79 feet; thence North 87°45'47" West 295.91 feet: thence

North 0°20'25" East 301.31 feet; thence North 9°54'29" East 295.37 feet; thence South 85°42'49" East 278.03 feet; thence South 3°29'55" West 251.71 feet; thence South 82°58'38" East 476.02 feet to the East line of Southeast Quarter of Section 25; thence South 22.40 feet; thence North 84°19'23" West 602.99 feet:

thence South 49°04'51" West 74.32 feet; thence South 0°51'50" East 135.63 feet; thence South 60°57'30" East 154.78 feet; thence South 76°53'19" East 532.72 feet to East line of Southeast Quarter of Section 25: thence South 54.50 feet to the point of beginning, all in County, Illinois. Lee County, Illinois. Parcel 2: A part of the North Half of the

Southeast Quarter of Section 25, Township 19 North, Range 9 East of the Fourth Principal Meridian bounded and described as follows: Commencing at the Southeast corner of Section 25; thence North (assumed direction) along East

Quarter of Section 25,

a distance of 1,674.92

feet for a point of

South 89°35'04" West

Southeast

thence

line of

beginning;

23rd day of February, Number 04-538 300-006 Turbine

2004. known as Trust Tax Parcel Identification

100-003 and 13-21-20-Common Location: 2112.99 ft East of Morgan Rd and 1588.67 ft North of Todd Township: May

Legal Description:

Northwest Quarter and feet thence the Northeast Quarter of North 87°45'47" West the Southwest Quarter thence thence North 9°54'29" East 295.37 feet; thence South 85°42'49" East South 3°29'55" West feet: thence South 82°58'38" East 476.02 feet to the East line of Southeast Quarter of Section 25; thence South 22.40 feet thence North 84°19'23' thence South 49°04'51" West 74.32 feet thence South 0°51'50" East 135.63 feet: thence South 60°57'30" East South 76°53"19" East 532.72 feet to East line of Southeast Quarter of Section 25; thence South 54.50 feet to the

Landowner: Ronald Russell Tax Parcel Identification 13-21-19-004 and 13-21-400-006 Turbine Common Location: 1110.46 ft West of Morgan Rd and 540.24 ft North of Todd Township: May Legal Description: The Southeast Quarter Section 19 in Township 19 North, Range 10 East of the Fourth Principal Meridian, in the County of Lee and State of **EXCEPTING** Illinois. THEREFROM a part of the Southeast Quarter 19 North, Range 10 East of the Fourth Principal Meridian, Lee Illinois

of beginning; thence

continuing South along

the said East line of

said Section 19, 600

feet; thence West and

parallel with the South

line of said Section 19,

450 feet; thence North

the South line of said Section 19, 450 feet to the point of beginning. Turbine: 97 Landowner: Mary Helen Leffelman, as Trustee of the Mary Leffelman Helen Revocable Trust under Aggreement dated the 16th day of August, 1995 Tax Parcel Identification Numbers: 13-21-20-300-004, 13-21-20-400-006 and 13-21-20-400-

Turbine Common Location: 2033.31 ft West of Van Orin Rd and 588 ft North of Todd Township: May Legal Description: The Southwest Quarter of the Southeast Quarter and the Southeast Quarter of the Southwest Quarter of Section 20, Township

Turbine: 98 Landowner: AmeriMark Bank, as Trustee under the provisions of a Trust Agreement dated the

Numbers: 13-21-20-

of Section 20, Township East of the Fourth Principal Meridian, Lee County, Illinois. Variation Request: The Lee County Ordinance requires a setback from property lines of 350 ft. This wind turbine could be as close as 274 feet from the property line. Petitioner is requesting a 76-foot variation. Turbine: 99

Landowner: Ronald Russell Tax Parcel Identification 13-21-19-Numbers: 004 and 13-21-400-006 Turbine Common Location: 2092.7 West of Morgan Rd and

1850.84 ft North of Todd point of Beginning, all in Township: May Legal Description: The Southeast Quarter Section 19 Township 19 North, Range 10 East of

the Fourth Principal Meridian, in the County of Lee and State of Illinois. **EXCEPTING** THEREFROM a part of the Southeast Quarter of Section 19, Township 19 North, Range 10 East of the Fourth Principal Meridian, Lee County, Illinois described follows: Commencing at the Northeast corner of said Section 19: thence South along the East 730 feet to the point of beginning; thence continuing South along the said East line of said Section 19, 600 feet: thence West and parallel with the South line of said Section 19. 450 feet; thence North and parallel with the East line of said Section follows: Commencing at the Northeast corner of 19, 600 feet; thence said Section 19; thence East and parallel with the South line of said South along the East Section 19, 450 feet to line of said Section 19, 730 feet to the point the point of beginning.

and parallel with the A. Long, as Trustee of the Carol A. Long East line of said Section Revocable Living Trust 19. 600 feet: thence dated April 6, 2006 East and parallel with Tax Parcel Identification Numbers: 13-21-19-200-009 and 13-21-19-200-008 Turbine Common Location: 730.77 West of Morgan Rd and 1872.73 ft South of Co. Hwy 12 (Maytown Rd) Township: May Legal Description: Part of the East Half of the Northeast Quarter of Section 19. Township 19 North, Range 10 East of the Fourth Principal Meridian, described as follows: Beginning at a point on the East line of the Northeast Quarter of said Section

Turbine: 100

Landowner: Ray A.

Long, as Trustee of the

Ray A. Long Revocable

Living Trust dated April

6, 2006 and Carol

19, said point being 1337.09 feet South of the Northeast comer of said Northeast Quarter: thence Southerly along said East line a distance of 1289.64 feet to the Southeast corner of said Northeast Quarter: thence Westerly along the South line of said 19 North, Range 10 East of the Fourth Northeast Quarter at an angle of 89 Principal Meridian, Lee degrees 39 minutes 43 seconds as measured counterclockwise from the last described course, a distance of 1313.55 feet to the Southwest corner of the East Half of said Northeast Quarter; thence Northerly along the West line

of said East Half

at an angle of 90

degrees 17 minutes 28

seconds as measured

counterclockwise from

the last described

course, a distance of

1289.63 feet to a point

1337.42 feet South of

the Northwest corner of

said East Half; thence

degrees 42 minutes 32 counterclockwise from the last described course, a distance of 1312.49 feet to the point of beginning, all situated in Lee County, Landowner: Lawrence J. Becker and Margie K. Becker

Northeast

Tax Parcel Identification Numbers: 13-21-21-300-007, 13-21-21-300-006 and 13-21-21-300-005 Turbine Location: 1123.7 ft East of Van Orin Rd and

554.38 ft North of Todd RdTownship: May Legal Description: The East Half of the Southwest Quarter and the Southwest Quarter

Southwest of the Quarter of Section 21, Township 19 North, Range 10 East of the Fourth Principal

Meridian, EXCEPTING THEREFROM a part of the Southwest Quarter of the Southwest Quarter of Section 21 Commencing at the Southwest corner of Section 21 for a point of beginning; thence line of Southwest Quarter of said Section 21. 206.25 feet: thence Northerly at an angle of measured clockwise 264.00 feet; thence Westerly at an angle of 90 degrees 09 minutes measured

in Lee County, Illinois. Turbine: 102 Landowner: E. Harrison; Shirley Harrison; Curt Harrison; and Linda K. Harrison Tax Parcel Identification Numbers: 13-21-21-400-003 and 13-21-21-400-004 Turbine Common Location: 3417.47 ft East of Van Orin Rd and 845.11 ft North of Todd Rd Township: May Legal Description: The West Half of the Southeast Quarter of Section 21, Township

measured

19 North, Range 10 East of the Fourth Principal Meridian, Lee County, Illinois. Turbine: 103 Landowner: Cardot Family Limited Partnership Tax Parcel Identification Numbers: 13-21-22-300-004, 13-21-22-300-003. 13-21-27-100-004, 13-21-27-100-005, 13-21-27-300-006 and 13-21-27-300-007 Turbine Common Location: 5749.52 ft East of Van Orin Rd and 1755.81 ft North of Todd Rd Township: May Legal Description: Parcel 1: The West Half of the Southwest Quarter of Section 22, Township 19 North, Range 10 East of the Fourth Principal Meridian, Lee County, Illinois. Parcel 2: The Northwest Quarter of Section 27

of the Fourth Principal

Meridian bounded and

described as follows:

Commencing at the ALSO EXCEPTING

Northwest corner of part of the Northeast

the South line of said Quarter North 89 degrees 27 minutes 03 seconds at an angle of 89 a distance of 808.79 feet to the Point of Beginning tract of land; thence South 00 degrees 32 minutes 56 seconds East a distance of 456.87 feet; North 89 degrees 27 minutes 03 seconds East, a distance of 476.72 feet; thence North 00 degrees 32 minutes 56 seconds West a distance of 456.87 feet thence South 89 degrees 27 minutes 03 seconds West, along the North line of said Section, a distance of 476.72 feet to the Point of Beginning, all situated in Lee County, Illinois.

Turbine: 105

Landowner: Lawrence

Tax Parcel Identification Numbers: 13-21-21-300-007, 13-21-21-300-006 and 13-21-21-300-Turbine Common Location: 2012.05 ft East of Van Orin Rd and 2123.28 ft North of Todd Rd Township: May Legal Description: The East Half of the Southwest Quarter and the Southwest Quarter Quarter of Section 21, Range 10 East of the Fourth Principal Meridian, EXCEPTING 206.25 feet to West line Quarter of Section 21 of Southwest Quarter of Section 21: thence described as follows Commencing at the Southerly at an angle of Section 21 for a point clockwise 264.00 feet to point of of beginning: thence beginning, all situated Easterly along South Southwest Quarter of said Section 21, 206.25 feet; thence Northerly at an angle of 89 degrees 51 minutes measured clockwise 264.00 feet; thence Westerly at an angle of 90 degrees 09 minutes measured clockwise 206.25 feet to West line of Southwest Quarter of Section 21; thence Southerly at an angle of

> 264.00 feet to point of beginning, all situated in Lee County, Illinois. Turbine: 106 Landowner: Gilbert W. Leffelman, as Trustee of the Gilbert W. Leffelman Trust under Declaration of Trust dated January 12, 2011 and Linda L. Leffelman, as Trustee of the Linda L. Leffelman Trust under Declaration of Trust dated January 12, 2011 Tax Parcel Identification Numbers: 13-21-14-300-002. 13-21-22-200-011 and 13-21-22-200-012 Turbine Common Location: 5219.54 ft West of Co. Hwy 33 and 1830.1 ft South of Co. Hwy 12 (Maytown Rd)

89 degrees 51 minutes

measured clockwise

Township: May Legal Description: The Southwest Quarter of the Southwest Quarter of Section 14 and the East Half Northeast of the Quarter of Section 22, EXCEPTING a parcel of land across the Southwest corner of said last mentioned tact described as follows: and the North Half of Commencing at the the Southwest Quarter Southwest corner of of said Section 27, all the East Half of the in Township 19 North, Northeast of said Section 22; Range 10 East of the Fourth Principal thence North 22 1/2 Meridian, EXCEPTING feet; thence South at THEREFROM part of an angle of 45 degrees the Northwest Quarter to a point on the South of Section 27, Township line of said Quarter 19 North, Range 10 East Section, 22 1/2 feet

Quarter

East of said Southwest

corner; thence West to

the place of beginning,

WEDNESDAY, APRIL 21, 2021 PAGE 4 • SEC B • AMBOY NEWS

### Classified LRE Sell your household items for free. Total value of item must be \$200 or less. (15 words Marketplace

#### AMBOY • SUBLETTE • WEST BROOKLYN • LEE CENTER • PAW PAW • LAMOILLE

Township 19 North, Range 10 East of the Fourth Principal Meridian, Lee County, Illinois, bounded and described as follows, to-wit: Beginning at a point on the North line of the Northeast Quarter of said Section 22, said point being 40.18 feet West of the Northeast corner of said Northeast Quarter; thence Westerly along said North line, a distance of 397.24 feet: thence Southerly, at an angle of 90 degrees 13 minutes 14 seconds as measured clockwise from the last described course, a distance of 249.44 feet; thence Easterly, at an angle of 89 degrees 36 minutes 08 seconds as measured from the last described course, a distance of 400.39 feet; thence Northerly at an angle 89 degrees minutes 22 seconds as measured from the last described course. a distance of 248.21 feet to the Point of Beginning, all

Variation Request: The Lee County Ordinance requires a setback from property lines of 350 ft. This wind turbine could be as close as 327 feet from the property line. Petitioner is requesting a 23-foot variation. Turbine: 107 Landowner: Melvin F. Leffelman and Julia A.

in Township 19 North,

Range 10, East of

the Fourth Principal

Meridian, all in Lee

Tax Parcel Identification 13-21-22-Numbers: 100-005 and 13-21-22-100-004 Common Location: 7235.82 ft East of Van Orin Rd and 1922.77 ft South of Co. Hwy 12 (Maytown Rd) Township: May

Legal Description:

Leffelman

The West Half of the Northwest Quarter and the Southeast Quarter Northwest Quarter of Section 22, Township 19 North, Range 10 East of the Fourth Principal Meridian, Lee County, Turbine: 108

Landowner: Mary H. Tax Parcel Identification 13-21-23-Numbers: 100-006 and 13-21-23-100-007

Turbine Common Location: 2876.58 ft West of Co. Hwy 33 (Rockyford Rd) and 1394 ft South of Co. Hwy 12 (Maytown Rd) Township: May Legal Description:

The Northwest Quarter of Section 23, Township 19 North, Range 10 East of the Fourth Principal Meridian, EXCEPTING THEREFROM the Westerly 25.0 feet (measured Perpendicularly distant from the West line of the said Northwest Quarter of Section 23), and ALSO EXCEPTING THEREFROM the Northerly 5.00 acres

of the Easterly 475.00

feet of the Northwest

Quarter of said Section

23, all situated in Lee

County, Illinois. Turbine: 110 Landowner: Melvin F. Leffelman and Julia A. Leffelman

Tax Parcel Identification Numbers: 13-21-22-100-005 and 13-21-22-100-004 Common

Turbine Location: 5793.83 ft East of Van Orin Rd and 1552.71 ft South of Co. Hwy 12 (Maytown Rd) Township: May Legal Description:

The West Half of the Northwest Quarter and the Southeast Quarter Northwest the Quarter of Section 22, Township 19 North,

the Fourth Principal Meridian, Lee County,

Landowner: Martin A. Montavon, as Trustee under the provisions of a Declaration of Trust designated as the Martin A. Montavon Trust dated February 25, 2016, and Lynn E. under the provisions of a Declaration of Trust designated as the Lynn Montavon Trust dated February Tax Parcel Identification Numbers: 13-21-20-200-005, 13-21-20-200-

Turbine Common Location: 2147.31 ft West of Van Orin Rd and 793.78 ft South of Co. Hwy 12 (Maytown Township: May Legal Description:

004 and 13-21-20-200-

The North Half of the

Northeast Quarter of Section 20, Township 19 North. Range 10 East of the Fourth Principal Meridian, Lee County, Illinois. Turbine: 114 Landowner: Clarence

D. Blaine, as Trustee of the Clarence D. Blaine Declaration of Trust dated the 18th day of December, 2000; Marilyn Ann Blaine, as Trustee of the Marilyn Ann Blaine Declaration of Trust dated the 18th day of December, 2000 Tax Parcel Identification Numbers: 13-21-30-300-008, 13-21-15-300-005. 13-21-15-100-002. 13-21-15-300-006, 13-21-30-300-006, 13-21-30-300-007 and 13-21-15-300-007 Turbine Common

Location: 4248.03 ft West of May Rd and 514.5 ft North of Co. Hwy 12 (Maytown Rd) Township: May Legal Description: Parcel 1: The North

Half of the Southwest Quarter and also the Southeast Quarter of the Southwest Quarter of Section 30 all in Township 19 North, Range 10 East of the Fourth Principal Meridian, EXCEPTING THEREFROM part of the Northwest Quarter of the Southwest Quarter of Section 30, Township 19 North, Range 10 East of the Fourth Principal Meridian, Lee County, Illinois, described as follows, to-wit: Beginning at the Southwest comer of the Northwest Quarter of the Southwest Quarter of said Section 30; thence Easterly, along the South line thereof, a distance of 767.63 feet thence Northeasterly at an angle of 112 degrees 27 minutes 13 seconds as measured clockwise from the last described course. a distance of 131.77 feet; thence Northerly, at an angle of 155 degrees 54 minutes 19 seconds

as measured clockwise

from the last described

course, a distance of

272.71 fret; thence

Northwesterly, at an

angle of 116 degrees

57 minutes 14 seconds as measured clockwise from the last described course, a distance of 103.64 feet; thence Northerly, at an angle of 111 degrees 59 minutes seconds as measured counterclockwise from the last described course, a distance of 283.47 feet; thence Northwesterly, at an angle of 100 degrees 27 minutes seconds as measured clockwise from the last described course, a distance of 419.98 feet; thence Southerly, at an angle of 73

degrees 49 minutes 01

seconds, as measured

clockwise from the

last described course.

a distance of 448.26

counterclockwise from course, a distance of 345.33 feet to a point on the West line of said thence Southerly, along said West line, at an angle of 94 degrees 41 minutes 21 seconds as clockwise from the last described course, a distance of 345.25 feet to the point of beginning, all situated in Lee County, Parcel 2: The Southeast Quarter of the Northwest Quarter of Section 15 the Southwest Quarter of Section 15, all in Township 19 North, Range 10 East of the Fourth Principal Meridian, Lee County, THEREFROM a part of the East Half of the Southwest Quarter of 19 North, Range 10 East of the Fourth Principal Meridian, Lee County, Illinois and being described follows: Commencing at the South corner of said Section 15; thence West along the South line of said Section 15, 750 feet; thence North and parallel with the East line of said Section 15, 100 feet to the point of beginning; thence continuing North and parallel with the East line of said Section 15, 2200 feet; thence West and parallel with the South line of said Section 15, 475 feet thence South along the East line of said Section 15, 2200 feet; thence East and parallel with the South line of said Section 15, 475 feet to the point of beginning. Variation Request: The Lee County Ordinance requires a setback from

at an angle of 92

degrees 19 minutes 46

seconds as measured

Turbine: 115 Landowner: Melvin F. Leffelman Tax Parcel Identification Numbers: 13-21-15-400-005, 13-21-15-400-006 and 13-21-15-400-Turbine Common Location: 516.36 ft West of May Rd and 1316.18 ft North of Co. Hwy 12 (Maytown Rd) Township: May

property lines of 350 ft.

This wind turbine could

be as close as 299 feet

Petitioner is requesting

a 51-foot variation.

Legal Description: The South 3/4 of the Southeast Quarter of Section 15. Township 19 North, Range 10 East of the Fourth Principal Meridian, Lee County, Illinois. EXCEPTING THEREFROM a part of the Southeast Quarter of Section 15, Township 19 North, Range 10

East of the Fourth Principal Meridian, Lee County, Illinois and being described as follows: Commencing at the Southeast corner of said Section 15; thence West along the South line of said Section 15, 1490 feet; thence North and parallel with the East line of said Section 15, 95 feet to the point of beginning; thence West and parallel with the South line of said Section 15, 400 feet; thence North and parallel with the East line of said Section 15. 605 feet: thence East and parallel with the South line of said

Turbine: 116 Landowner: Myron G. Leffelman; Janet Grady Leffelman; and Anthony J. Morgan Tax Parcel Identification Numbers: 13-21-16-300-006, 13-21-16-300-

Section 15, 400 feet;

thence South and

parallel with the East

line of said Section 15,

605 feet to the point of

beginning.

Common Turbine Location: 1815.7 ft East of Van Orin Rd and

1131.36 ft North of Co.

Hwy 12 (Maytown Rd) Township: May Legal Description: The Southwest Quarter of Section 16, Township 19 North, Range 10 East of the Fourth Principal Meridian, Lee County, **EXCEPTING** THEREFROM: A part of the Southwest Quarter of Section 16. Township 19 North, Range 10 East of the Principal Meridian, Lee County, Illinois, and being described follows: Commencing at the Southwest Quarter of said Section 16; thence South along the West line of said the point of beginning; thence East and parallel

said Section 16, 900 feet; thence South and parallel with the West line of said Section 16. 200 feet: thence West and parallel with the South line of said Section 16, 900 feet thence North along the West line of said Section 16, 200 feet to the point of beginning; THEREFROM: A part of the Southwest Quarter of Section 16, Township of the Fourth Principal

Meridian, Lee County,

with the South line of

Illinois. and described as follows, the Northwest corner of the Southwest Quarter of said Section 16: thence Southerly, along a distance of 457.44 feet to a point on the centerline of an existing driveway; thence centerline, at an angle of 92°2716" as measured clockwise from the last described course, distance of 186.26 feet; from the property line. thence Easterly, along said centerline, at an angle of 180°04'49" as

measured

clockwise

211.33 feet; thence Northerly, at an angle of 92°34'30" as measured clockwise from the last described course, a distance of 5.98 feet to the Point of Beginning following the described parcel; continuing thence Northerly, along an extension of the last described course, distance of 17.22 feet; thence Northeasterly, at an angle of 136°30'39" measured

from the last described

course, a distance of

counterclockwise from the last describe course, a distance of 139.43 feet: thence at an Northeasterly, angle of 167°22'10" counterclockwise from the last described course, a distance of 67.06 feet; thence Easterly,

157°06'39" angle of measured counterclockwise from the last described of 39.84 feet; thence Easterly, at an angle 186°04'38" measured clockwise from the last described course, a distance of 509.30 feet: the Southwesterly, at an angle of 80°27'l5"

measured

counterclockwise from the last described course, a distance of 152.94 feet; thence Westerly, at an angle of 99°35'35" as measured counterclockwise front the last described course, a distance of 266.25 feet; thence Westerly, at an angle 179°43'44" as measured clockwise from the last described

course, a distance of

219.07 feet; thence

Westerly, at an angle

as

of 181°58'15"

course, a distance of 202.73 feet to the Point of Beginning. Turbine: 117

from the last described

Landowner: Martin A. Montavon, as Trustee under the provisions of a Declaration of Trust designated as the Martin A. Montavon Trust dated February 25, 2016 and Lynn E. Montavon, as Trustee under the provisions of a Declaration of Trust designated as the Lynn Montavon Trust dated February Tax Parcel Identification Numbers: 13-21-17-400-004, 13-21-17-400-005, 13-21-17-400-002 Common

West of Van Orin Rd and 1404.42 ft North of Co. Hwy 12 (Maytown Rd) Township: May Legal Description: Parcel 1: The South

Location:

496.89 ft

5/8 of the Southwest Quarter of Section 17. Township 19 North, Range 10 East of the Fourth Principal Meridian, Lee County, Illinois. **EXCEPTING THEREFROM** following 3 tracts: Tract 1: Commencing at a point on the South line

of said Section 17 which is 935.09 feet West of the Southeast corner of thence Northerly at an angle of 89 degrees 48 minutes measured counterclockwise the said South line of Section 17, 362.24 feet: thence Westerly parallel with the South line of Section 17, 601.1 feet; thence Southerly at an angle of 90 degrees 12 minutes measured clockwise from the last described course. line of said Section 17; thence Easterly on said South line a distance of 601.1 feet to the point of

at a point on the South line of said Section 17 which is 871.86 feet West of the Southeast corner of the said Southwest Quarter; thence Northerly at an angle of 89 degrees 48 minutes measured counterclockwise from the said South line of Section 17, a distance of 165 feet; thence Westerly parallel with the South line of said Section 17, a distance of 43.23 feet; thence Southerly at an angle of 90 degrees 12 measured minutes clockwise from the last described course, 165 feet to the said South line of said Section 17; thence Easterly along and upon said South

boundary line of said Section 17 to the point of beginning; Tract 3: Commencing at the Quarter Section corner on the South line of Section 17, Township 19 North, Range 10 East of the Fourth Principal Meridian; thence West var. 6 degrees 40 minutes, 13 chains and 21 links; thence North 2 chains and 50 links to a stone: thence West 65 1/4 links; thence North 2 chains and 99 links to a stone; thence East var. 6 degrees 30 minutes, 13 chains and 86 links to a stone in hedge on Quarter Section

line; thence South on Quarter Section tine, 5 chains and 42 1/2 links to place of beginning; Parcel 2: The Southeast Quarter of Section 17, Township 19 North, Range 10 East of the Fourth Principal Meridian, Lee County, **EXCEPTING** THEREFROM a part of the Southeast Quarter of Section 17, Township 19 North, Range 10 East of the Fourth Principal Meridian, Lee County, Illinois and

being described as

West along the South line of said Section 17, 1000 feet to the point of beginning; thence continuing West along the said South line of said Section 17,400 feet; thence North and parallel with the East

said Section 17; thence

line of said Section 17. 550 feet: thence East and parallel with the South line of said Section 17,400 feet; thence South parallel with the East line of said Section 17. 550 feet to the point of beginning. Turbine: 118

Landowner: Martin A. Montavon, as Trustee under the provisions of a Declaration of Trust designated as the Martin A. Montavon Trust dated February 25, 2016 and Lynn E. Montavon, as Trustee under the provisions of a Declaration of Trust designated as the Lynn E. Montavon Trust dated February Tax Parcel Identification Numbers: 13-21-17-400-004, 13-21-17-400-

005, 13-21-17-400-002 and 13-21-17-300-002 Turbine Common Location: 2172.94 ft West of Van Orin Rd and 1417.64 ft North of Co Hwy 12 (Maytown Rd) Legal Description: Parcel 1: The South 5/8 of the Southwest Quarter of Section 17, Township 19 North,

Range 10 East of the Fourth Principal Meridian, Lee County, Illinois, **EXCEPTING** THEREFROM following 3 tracts: Tract 1: Commencing at a point on the South line of said Section 17 which is 935.09 feet West of the Southeast corner of said Southwest Quarter; thence Northerly at an angle of 89 degrees 48 minutes measured counterclockwise on the said South line of Section 17, 362.24 feet; thence Westerly parallel

with the South line of Section 17, 601.1 feet; thence Southerly at an angle of 90 degrees 12 minutes measured clockwise from the last described course, 362.34 feet to the South line of said Section 17; thence Easterly on said South line a distance of 601.1 feet to the point of beginning; Tract 2: Commencing at a point on the South line of said Section 17 which is 871.86 feet West of the Southeast

corner of the said

Southwest Quarter; thence Northerly at an angle of 89 degrees 48 minutes measured counterclockwise from the said South line of Section 17, a distance of 165 feet; thence Westerly parallel with the South line of said Section 17, a distance of 43.23 feet; thence Southerly at an angle of 90 degrees 12 minutes measured clockwise from the last described course, 165 feet to the said South line of said Section 17: thence Easterly along and upon said South boundary line of said Section 17 to the point of beginning; Tract 3: Commencing at the Quarter Section corner on the South line

of Section 17, Township 19 North, Range 10 East of the Fourth Principal Meridian; thence West var. 6 degrees 40 minutes, 13 chains and 21 links: thence North 2 chains and 50 links to a stone; thence West 65 1/4 links; thence North 2 chains and 99 links to a stone: thence East var. 6 degrees 30 minutes, 13 chains and 86 links to a stone in hedge

Parcel 2: The Southeast Quarter of Section 17. Township 19 North, Range 10 East of Meridian, Lee County, Illinois. **EXCEPTING** THEREFROM a part of the Southeast Quarter Illinois. of Section 17, Township 19 North, Range 10 East of the Fourth Principal Meridian, Lee County, Illinois and

the Southeast comer of said Section 17; thence West along the South line of said Section 17, 1000 feet to the point of beginning; thence continuing West along the said South line of said Section 17,400 feet; thence North and parallel with the East line of said Section 17, 550 feet; thence East and parallel with the South line of said Section 17.400 feet: thence South and parallel with the East line of said Section 17,

being described as

follows: Commencing at

550 feet to the point of beginning. Landowner: Steven M. Becker, as Trustee under the provisions of a Declaration of Trust designated as Steven M. Becker Trust dated April 3, 2014 Tax Parcel Identification Numbers: 13-21-15-100-005, 13-21-15-100-006 and 13-21-15-100-Common Turbine Location: 4163.94 ft West of May Rd and

Sublette Rd

Township: May

Legal Description:

The North One-half

the Quarter of Section 15 EXCEPTING the Easterly 2 rods thereof and ALSO EXCEPTING part of the Northwest Quarter of Section 15 in Township 19 North, Range Ten 10 East of the Fourth Principal Meridian described follows, as to-wit: beginning at a point on the North line of the Northwest Quarter of said Section Fifteen 15, said point being 791.96 feet East of the Northwest corner of said Northwest Quarter; thence Easterly along said North line, a distance of 491.10 feet; thence Southerly

at an angle of 89 degrees 47 minutes 26 seconds as measured counterclockwise from the last described course, a distance of 410.71 feet; thence Westerly at an angle of 89 degrees 42 minutes 05 seconds measured counterclockwise from the last described course, a distance of 489.87 feet; thence Northerly at an angle of 90 degrees 28 minutes 23 seconds as measured counterclockwise from the last described course, a distance of 406.36 feet to the point of beginning, AND the Southwest Quarter of the Northwest Quarter of Section 15 all

requires a setback from property lines of 350 ft. This wind turbine could be as close as 211 feet from the property line. Petitioner is requesting a 139-foot variation. Turbine: 121 I₋andowner: Michael Sutton Tax Parcel Identification

situated in Township 19

North, Range 10 East

of the Fourth Principal

Meridian in Lee County,

Variation Request: The

Lee County Ordinance

Illinois.

100-007 Turbine Common Location: 1877.67 ft East of Van Orin Rd on Quarter Section and 1176.8 ft South of line: thence South on Quarter Section tine, 5 Sublette Rd follows: Commencing at chains and 42 1/2 links

Legal Description: The East Half of the Northwest Quarter of Section 16. Township 19 North, Range 10 Principal Meridian, situated in the County of Lee and State of

Turbine: 124 Landowner: Clarence D. Blaine, as Trustee of the Clarence D. Blaine Declaration of Trust dated the 18th day of December 2000; Marilyn Ann Blaine, as Trustee of the Marilyn Ann Blaine Declaration of Trust dated the 18th day of December, 2000: Blaine Investments and Amanda M. Blaine Tax Parcel Identification 08-20-Numbers:

20-25-200-004, 08-20-25-400-007 08-20-25-200-003 08-20-25-400-008 and Common Location: 1776.87 ft West of Carter Rd and 3473.59 ft South of Todd Rd Township: East Grove Legal Description: Parcel 1: The East Half of the Northeast

and the Quarter North Half of the Southeast Quarter of Section 25, Township East of the Fourth Principal Meridian, EXCEPTING THEREFROM: A part of the North 1602.82 ft South of Half of the Southeast Quarter of Section 25, Township 19 North

Range 9 East of

the Fourth Principal

Northwest Meridian bounded and described as follows: Commencing at the Southeast corner of (assumed direction) along East line of Southeast Quarter of Section 25 a distance of 1,674.92 feet for a point of beginning; South 89°35'04" West 360.76 feet; thence North 45°52'57" West 181.79 feet; thence North 87°45'47" West 295.91 feet: thence North 0°20'25" East 301.31 feet: thence North 9°54'29" East 295.37 feet: thence South 85°42'49" East 278.03 feet; thence South 3°29'55" West 251.71 feet; thence South 82°58'38" East 476.02 feet to the East line of Southeast Quarter of Section 25; thence South 22.40 feet: thence North 84°19'23" West 602.99 feet: thence South 49°04'51" West 74.32 feet; thence South 0°51'50" East 135.63 feet; thence South 60°57'30" East 154.78 feet; thence South 76°53'19" East 532.72 feet to East line of Southeast Quarter of Section 25; thence South 54.50 feet to the point of beginning, all

> North (assumed direction) along East line of Southeast Quarter of Section 25. a distance of 1,674.92 feet for a point of beginning; South 89°35'04" West 360.76 feet: thence

in Lee County. Illinois.

Parcel 2: A part of

the North Half of the

Southeast Quarter of

Section 25, Township

19 North, Range 9 East

of the Fourth Principal

Meridian bounded and

Commencing at the

Southeast corner of

Section 25; thence

described as follows:

North 45°52'57" West 181.79 feet thence North 87°45'47" West Numbers: 13-21-16-295.91 feet thence 100-008 and 13-21-16-North 0°20'25" East 301.31 feet; thence North 9°54'29" East 295.37 feet; thence South 85°42'49" East 278.03 feet: thence South 3°29'55" West 251.71 feet; thence

### Sell your household items for free. Classified Like Total value of item must be \$200 or less. (15 words - one week - 7 publications - price must be listed) Marketplace



AMBOY • SUBLETTE • WEST BROOKLYN • LEE CENTER • PAW PAW • LAMOILLE

476.02 feet to the East line of Southeast ESTATE Quarter of Section 25; thence South 22.40 feet thence North 84°19'23" 602.99 West feet: thence South 49°04'51' West 74.32 feet thence South 0°51'50" East 135.63 feet; thence South 60°57'30" East 154.78 feet thence South 76°53"19" East 532.72 feet to East line of Southeast Quarter of Section 25; thence South 54.50 feet to the point of Beginning, all in Lee County, Illinois.

Turbine: 125 Landowner: Martin A. Montavon, as Trustee under the provisions of a Declaration of Trust designated as the Martin A. Montavon Trust dated February 25, 2016, and Lynn E. Montavon, as Trustee under the provisions of a Declaration of Trust designated as the Lynn Montavon Trust February 25, dated 2016 Tax Parcel Identification Numbers: 13-21-20-

200-005, 13-21-20-200-004 and 13-21-20-200-006 Turbine Common Location: 533.47 ft West of Van Orin Rd and 622.09 ft South of

Co Hwy 12 (Maytown Rd) Township: May Legal Description: The North Half of the

Northeast Quarter of Section 20, Township 19 North, Range 10 East of the Fourth Principal Meridian, Lee County, Illinois.

The Lee County Zoning Board of Appeals will hold a public hearing on this petition on May 6th, 2021 at 7:00 P.M. in the 3rd floor Boardroom of the Old Lee County Courthouse, 112 E. Second Street, Dixon,

The Applicant, BSW DevCo LLC is a Delaware

limited liability company, whose sole member is Vitol Wind I LLC. The Officers of BSW

DevCo LLC are the following individuals: Individual

Title Address Dylan Seff Officer 2925 Richmond Ave,

11th Floor, Houston, TX 77098 Andrew De Pass Officer 2925 Richmond Ave,

11th Floor, Houston, TX 77098 Averill Conn

Officer 2925 Richmond Ave, 11th Floor, Houston, TX 77098

For more information on the Project, or for any questions, please reach out to:

Michael Speerschneider Exus Management Partners

MJS@exuspartners.

com (617) 283-2226

You are not obligated to respond to this notice, however, if you should have any questions or comments regarding this petition, please contact the Lee County Zoning Office at 815-288-3643 within seven days.

Dee Duffy Lee County Zoning Administrator NO. 0409 (APRIL 21)

**PUBLIC NOTICE** IN THE CIRCUIT COURT OF FIFTEENTH JUDICIAL **CIRCUIT** 

LEE COUNTY, **ILLIONOIS** 

)Case OF Eugene )No. )2021 Leffelman, )P 37 deceased **CLAIM NOTICE** 

Notice is given of the death of Eugene A. Leffelman of Sublette, Illinois. Letters of Office were issued on March 24, 2021 to Scott A. Leffelman of 1939 Ole Hickory Rd., Amboy, IL 61310 as Independent Executor whose attorney is Guilfoyle Stevenson, LLP, 1316 Meriden Street, Mendota, IL 61342. Claims against the

estate may be filed in the Office of the Lee County Circuit Clerk, Probate Division. Lee County Courthouse, 309 S. Galena Avenue, Dixon, IL 61021, or with the representative or both on or before October 15, 2021 and any claim not filed within that period is barred. Copies of a claim filed

with the Clerk must be mailed or delivered to the Representative and to the Attorney within ten days after it has been filed. April 7, 14, 21, 2021 No. 0403

> **PUBLIC NOTICE** IN THE CIRCUIT **COURT OF**

FIFTEENTH JUDICIAL CIRCUIT LEE COUNTY, **ILLINOIS** 

**ESTATE** )Case Terry L. )No. Politsch. )2021 deceased. )p-41 **CLAIM NOTICE** 

Notice is given of the death of Terry L. Politsch of Sublette. Illinois. Letters of Office were issued on April 5, 2021 to Mary Politsch of 367 Center Road, P. O. Box 81, Sublette, IL 61367 as Independent Administrator attorney is Guilfoyle & Stevenson, 1316 Meriden Street Mendota, IL 61342 against estate may be filed in the Office of the Lee County Circuit Clerk. Probate Division, Lee County Courthouse, 309 S. Galena Avenue, Dixon, IL 61021, or with the representative or both on or before October 31, 2021 and any claim not filed within that period is

Copies of a claim filed with the Clerk must be mailed or delivered to the Representative and to the Attorney within ten days after it has been filed.

April 14, 21, 28, 2021 No. 0407

**PUBLIC NOTICE** 

**Public Notice** Lee Center Township Meeting Dates/Times Meetings will be held at the Township building located at: 2202 Shaw Road, Amboy, Illinois 61310 April 13, 2021 7:00 p.m. May 20, 2021 8:00 p.m. June 10, 2021 8:00 p.m. July 8, 2021 8:00 p.m. August 12, 2021 8:00 p.m.

September 9, 2021 8:00 p.m. October 14, 2021 8:00 p.m. 7:00 p.m.

November 11, 2021 December 9, 2021 7:00 p.m.

January 10, 2022 7:00 p.m. February 11, 2022 7:00 p.m. March 10, 2022

7:00 p.m. **Budget Hearings/** Annual Audit March 31, 2022 7:00 p.m. **Annual Town Meeting** April 12, 2022

7:00 p.m. Jan Bonnell, Township No. 0408 April 21, 2021

101 LEGAL NOTICE

This publication does not knowingly accept fraudulent or deceptive advertising. Readers cautioned to thoroughly investigate all ads, especially those asking for money in

#### 105 BUSINESS **OPPORTUNITIES**

"This publication does not knowingly accept fraudulent or deceptive advertising. Readers cautioned thoroughly investigate all ads, especially those asking for money in advance.'

#### 113 **FINANCIAL**

NOTICE Advance Fee Loans or Credit Offers Companies that do business by phone can't ask you to pay for credit before you get it. For more information. call toll-free 1-877-FTC-HELP. A public service message from your hometown newspaper and the Federal Trade Commission.

#### 127 **SERVICES AND** REPAIRS

JNJ JUMPERS Indoor/ Outdoor Bounce House Rentals Available Year Round. Please Call 815-784-4256 Availability or Visit us on Facebook.

#### 201 DOMESTIC/CHILD CARE

INDIVIDUAL,

unless licensed or holding a permit as a childcare facility, may cause to be published advertisement any soliciting a child care service. A childcare facility that is licensed or operating under a permit issued by the Illinois Department of Children and Family Services may publish advertisements of the services for which it is specifically licensed or issued a permit. Your Hometown Newspaper strongly urges any parent or guardian to verify the validity of the license of any facility before placing a child in

### 203 HELP WANTED

NEWSPAPER CARRIERS Wanted. (Rochelle) Several Routes Open. Call 815-561-2112 For More Information.

ASHTON - Bartenders Waitresses Needed, Apply in Person at Ralphie and Lulu's. 812 Main Street in Ashton or call 815-453-2103. (TFN)

### 301 **ANTIQUES**

WANTED TO BUY: Vintage Metal and Wood Signs, Milk Bottles & Local Advertising, Oak Icebox, Iron Door Stop and Antique Lighting... Call Dick Harms at 815-562-2928 or email dickharms@hotmail. ANTIQUES WANTED:

I pay cash for antiques; glassware, pottery & crocks, tin & iron toys, sterling silver, decoys. If it's antique, I'm interested in looking! Call 815-562-2928 or dickharms@ hotmail com

#### 307 MISCELLANEOUS **FOR SALE**

**BUNDLED** Newspaper -\$3 per Bundle. End Roll- Cost Depends on Weight of Roll. Available Monday-Friday ONLY. SEE RECEPTIONIST ΑT COUNTER **FRONT** Rochelle News-Leader.

### 405 **HOUSES FOR SALE**

ALL REAL ESTATE advertised herein is subject to the Federal Housing Fair Act. which makes it illegal advertise preference, limitation or discrimination based on race, color, religion,

### WANTED TO BUY

FREDN WANTED: We pay 55\$ for cylinders and cans. R12 R500 R11 R113 R114. Convenient Certified Professionals, Call 312-291-9169 or visit. RetrigerantFinders.com

### 203

**AUCTIONS** 

**Looking for Individuals to join our Team Now Hiring at our Distribution Center Full Time & Part Time** 

Monday, April 26th – Friday April 30th 7 a.m. - 5 p.m.

> Plano Distribution Center 2611 Eldamin Rd., Plano, IL 60545 Apply in Person or online: www.menards.com/careers

\*Instant Profit Sharing \*Store Discount \*Shift & Weekend Premiums

> Warehouse **Production Yardhorse Industrial Mechanic**

En busca de individuos para unirse a nuestro equipo Ahora la contratación en nuestro centro de distribución Tiempo completo y tiempo parcial

Lunes 26 de abril - Viernes 30 de abril 7 a.m. - 5 p.m.

> Plano Distribution Center 2611 Eldamin Rd., Plano, IL 60545 Aplicar en persona o en línea www.menards.com/careers

Participación instantánea en los beneficios Primas por turnos y fin de semana Almacen

Producción Yardhouse Mecánica industrial

### 405 **HOUSES FOR SALE**

sex, handicap, familial status, or intention origin, or to make any such preferences, limitation or discrimination. We not knowingly accept any advertising for real estate which is in violation of the law. All persons are hereby informed that all dwellings advertised are available on an equal opportunity basis.

#### 605 **VEHICLES WANTED**

WANTED Junk Cars and Trucks. 815-761-2803. (05-09-21)

#### 511 STORAGE UNITS

Amboy & Sublette 10 x 20 inside storage & outside storage for semi-trucks/trailers, boats, campers, etc Call 815-857-2252<sup>5</sup>



### Office Hours:

Monday and Tuesday 8 a.m. - noon, 1 p.m. - 5 p.m. Closed Wednesday, Thursday, Saturday and Sunday

INFORMATION

Phone: 815-857-2311

815-857-2517

**Email:** mmays@amboynews.com Address:

245 E. Main Street, Amboy

P.O. Box 162. Amboy, IL 61310

#### **DEADLINES:**

Mondays at 10 a.m (Deadlines subject to change during holiday times)

All classified marketplace line ads will appear in the following 7 print publications and on 5 high-traffic newspaper websites:
• Rochelle News-Leader • Ogle County Life • Rochelle Shopping News • Ashton Gazette • Amboy News • Mendota Reporter • Mendota Money Saver

Call for pricing that starts at \$32.99 for private party ads and \$44.60 for commercial business ads and \$7.50 for garage sale ads.

#### **DISCLAIMER:**


If your advertisement appears incorrectly, notify us immediately. We will not be responsible for more than one incorrect insertion, and will only credit customer for one insertion.

### APARTMENTS FOR RENT

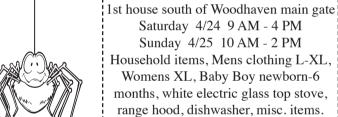
FRANKLIN GROVE 2 Bedroom Apartments AVAILABLE! Affordable rent starts at \$577.00. Includes water, sewer and garbage collection. There are laundry facilities at

the property. To receive an application, or for more

information, please call 1-800-686-5538. This Institution is an Equal Opportunity Provider Equal Housing Opportunity



### AREA GARAGE SALES 450 LaMoille Rd-Sublette



VEHICLES FOR SALE

### 2016 Chevy Camaro 2LT, V6, **Automatic Tranmission, Red**



2016 Chevy Camaro 2LT, V6, Automatic Transmission, Red, GM Certified, One Owner, Local Trade, Leather, Heated Seates and More! 59K miles!

Maintenance Plan
• 12-Month/12,000-Mile Bumper-to-Bumper Warranty

6-Year/100,000-Mile Powertrain Limited Warranty • 24/7 Roadside Assistance 172-Point Vehicle Inspection and Reconditioning Process
• 3-Day/150-Mile Customer
Satisfaction Guarantee

2020 Chevy Tahoe LT, 4x4, Nicely 2019 Chevy 1500 Crew Cab, LTZ, 4x4,

2018 Chevy K-1500 Crew LT 4x4

2018 Buick Envision, 48K, Essence, Equipped, 24K miles, Silver.. \$49,900 AWD, Maroon......\$21,500

2017 Chevrolet K-1500 Crew 4x4 LT, Sunroof, Z71, Gray......\$44,900 Leather, Pepperdust, 63K miles.....\$32,900 2019 Buick Encore Preferred FWD, 2016 Chevrolet Camaro 2LT, V6, Auto

10k mi, White......\$17,500 Transmission, Red, 59K miles.....\$20,900 Z71, Silver......\$35,900

### QUALITY USED CARS, TRUCKS, SUV'S & VANS

2018 Chevy K-1500 Crew LTZ 4x4, Silver.....\$33,900 White ......\$13,500

2016 Chevy Equinox FWD LTZ,

**HIGHWAY 52** 

SUBLETTE, IL

(815) 849-5232

1-800-227-5203

2017 Chevy 1500 Crew Cab 4x4, LT, 2015 Chevy Malibu LT, Remote Maroon......\$30,900 Start, Power Seat, Blue .....\$10,900 2016 Chevy Equinox LT AWD,



.....\$13,900

\* Plus Tax, title and license. Rebates applied.

**FIND NEW ROADS** 

Subject to credit approval.

CHEVROLET

Ally Financing and


**Amber Waves** by Dave T. Phipps OK, LAST FALL I BURIED ALL MY CHANGE IN A JAR. I MADE THIS MAP MARKING WHERE IT IS AHH GEEZ, I THINK I HAD TO DIG IT UP JUST TO PAY FOR ALL THE MARKERS AND PAPER. I REMEMBER I SPENT A LONG I SPENT A BUNCH OF MONEY ON ART SUPPLIES JUST TO MAKE IT. TIME DRAWING THIS OUT WITH SEVERAL COLORS AND CODES!

Out on a Limb by Gary Kopervas



R.F.D.






The Spats




























"I had a very happy childhood. What does a child know about taxes?"



"Thomas won't be in today he's

RESCU Rebuff PERLE Awry WAKES NICEST **TODAY'S WORD** 

le the letters within each rectangle to form four ordinary words. Then earrange the boxed letters to form the mystery word, which will complete the gag!

SCRAMBLERS

Posting Date April 19, 2021

24

49

54

57

28

31

### King Crossword

23

48

56

26

35

13

16

36

**ACROSS** 

- 1 Civil-rights org.
- 6 Crunchy sandwich
- 9 Eastern "way" 12 D-Day beach

15

25

29

22

- 13 Kanga's kid 14 Pirates' quaff
- 15 Stopwatch
- 16 "Charlotte's Web" author
- 18 Van Gogh painting
- 20 Black, in
- verse 21 Lass
- 23 Pouch
- 24 Raiment 25 "Rule, Britannia!"

composer

- 27 Bush 29 Refines, as
- ore 31 Decrees
- 35 Void
- 37 Old U.S. gas brand
- 38 "West Side Story" song
- 41 Stashed 43 Science room
- 44 Shortly
- 45 Party snack 47 "The War of
- the Worlds" author
- 49 Did yard work 52 Enzyme suffix
- 53 Granola grain
- DOWN 1 Word of deni- 19 Impudent
- al 2 French pal

54 Speak one's

56 "- Clear Day"

57 Egg holders

55 USPS delivery 10

mind

- 3 "Winnie-the-
- Pooh" author 24 Flop
- actress
- 5 Seine city 6 Rifle part
- 7 High tennis
- 8 AAA job
- shots
- 21 Ozone, for one
- 22 Branch

9 Navajo or

Ones for the

"Love Bug"

Hopi

road?

17 Disney's

11 Signs

- 4 "Moonstruck" 26 Broadway's
  - Stritch 28 Pine product
  - 30 TV schedule abbr.
  - "The Chronicles

- of Narnia" author 33 Airport
  - screening org. 34 Weep

32 33

50

- 36 California peak
- 38 Tai -
- 39 Uneasy feeling
- 40 Crew member 42 Matt of
- Hollywood 45 Family
- 46 Francis, e.g. 48 Privy
- 50 Tolkien crea-
- ture 51 — Moines

© 2021 King Features Synd., Inc.

### Weekly **SUDOKU**

by Linda Thistle

			5			8	
	5	3			4		
				6			1
	1	4		8			5
5				7		3	
			6		9		
		7			5		
	9		3				8
8				9		6	
	8	1 5 9 8	1 4 5	1       4         5       0         0       6         7       0         9       3         8       0	1       4       8         5       0       6         0       6       0         0       7       0         9       3       0         8       0       0       9	1     4     8       5     7     7       6     9     5       7     5       9     3     7       8     9     9	1       4       8       0

Place a number in the empty boxes in such a way that each row across, each column down and each small 9-box square contains all of the numbers from one to nine.

### DIFFICULTY THIS WEEK: ◆◆◆

◆ Moderate ◆◆ Challenging ♦♦♦ HOO BOY!

© 2021 King Features Synd., Inc.

**HOCUS-FOCUS** 

# 1. U.S. CITIES: What is the name of

the mountain and city where the famous Hollywood sign is located? 2. MOVIES: "Ferris Bueller's Day

Off" was filmed in and around which American city? 3. LITERATURE: Which 20th-century

novel featured a character named Daisy 4. TELEVISION: Which 1960s sit-

com's theme song is "The Fishin' Hole"? 5. ANIMAL KINGDOM: Which island nation is home to lemurs? 6. GENERAL KNOWLEDGE: What

is the birth flower for people born in November?

7. GEOGRAPHY: Where are the Harz Mountains located?

8. HISTORY: What kind of mammal was the first to be cloned successfully? 9. MUSIC: Which rock group performed the 1970s song "Doraville"?

10. MEASUREMENTS: What does a kilopond measure?

© 2021 King Features Synd., Inc.





Differences: 1. Pillow is smaller. 2. Sign is different. 3. Drumstick is shorter. 4. Bow is missing. 5. Slippers are added. 6. Drum is different.

#### **SEASICK** Today's Word

3. Askew; 4. Insect J. Curse 2. Repel; uoitnios

SCRAMBLERS

### **CryptoQuip**

This is a simple substitution cipher in which each letter used stands for another. If you think that X equals O, it will equal O throughout the puzzle. Solution is accomplished by trial and error. Clue:  ${\bf J}$  equals  ${\bf H}$ 

NJW NMXLMWG MS MWKK JWL

ELHWPG X MXKW XTSBM X PSSNW,

©2021 King Features Synd., Inc.

TBM MJWP KWEM JWL JXPUHPU.

10. Force 9. Atlanta Rhythm Section g. A sheep 7. Germany 6. Chrysanthemum 5. Madagascar 4. "The Andy Griffith Show" 3. "The Great Gatsby" 2. Chicago 1. Mount Lee, Los Angeles

0	Т	S	п	М		Α	ы			ш	1	Г
0		0	_	IN		ŀ	IN	_			1	<u>'</u>
╚	Ν	Ш	d	0		Ţ	A	0		3	S	A
П	∃	M	0	M		S	٦	٦	3	W	Ω	Н
		Ξ	Ь	A	Ν	A	Э		Ν	0	Ν	A
В	A	٦		а	-	Н		A	-	Я	A	M
0	S	S	3		S	S	У	В	A			
S	Т	၁	Τ	□	Э		S	Т	٦	П	W	S
			В	Π	П	Н	S		П	Ν	Н	A
S	S	Ξ	Я	а		Э	A	S		٦	A	Ð
Ν	0	8	3		S	3	S	Τ	Я	Ι		
3	Τ	1	Η	Μ	B	3		ш	Э	M	Τ	Τ
M	$\cap$	Я		0	0	Я		A	Н	A	M	0
0	A	Τ		Τ	٦	8		Ъ	0	A	٧	Ν

Solution time: 26 mins. Answers

— **King** Crossword —

3	9	ŀ	6	Þ	2	7	8	9
8	2	L	g	3	9	6	ı	t
6	Þ	G	ŀ	8	L	3	9	2
7	ŀ	6	3	9	g	8	ħ	L
ħ	3	8	7	6	ŀ	2	g	9
9	L	9	8	2	ħ	ŀ	6	3
ŀ	g	2	9	Z	8	Þ	3	6
9	6	ħ	2	ŀ	3	S	۷	8
L	8	3	ħ	2	6	9	7	ŀ
						_		

**Answer** 

Weekly SUDOKU

but then left her hanging. friend a tale about a noose, She started to tell her CryptoQuip